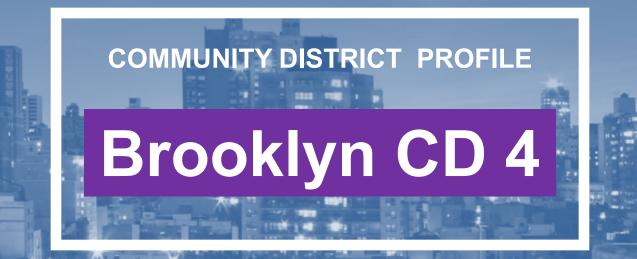
HOUSING NEW YORK: Zoning for Quality and Affordability



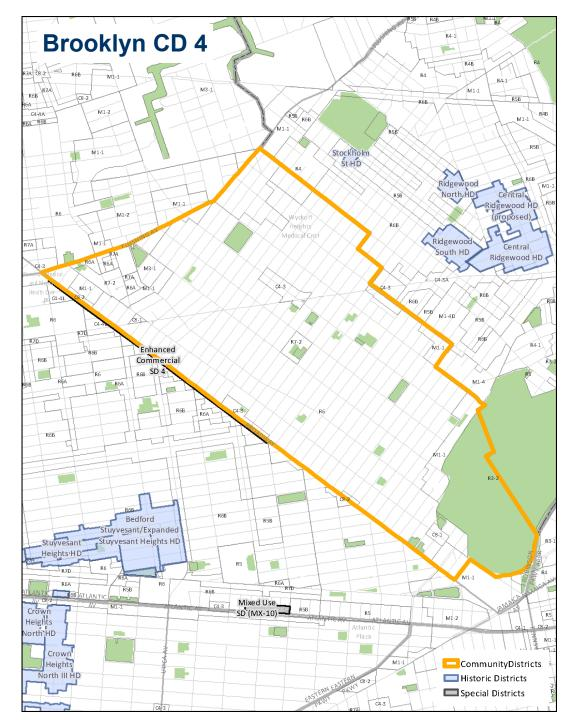
HOUSING NEW YORK

May 2015

Purpose: To promote affordable housing and foster diverse, livable neighborhoods

Applicability in Bronx CD 1

- Basic Residential Height Changes
 - Contextual
 - Non-Contextual
- Inclusionary Housing Height Changes
- Senior Housing FAR and Height Changes
 - Contextual
 - Non-Contextual
- Parking Changes
 - Transit Zone
- Other reference maps





Basic Residential height changes

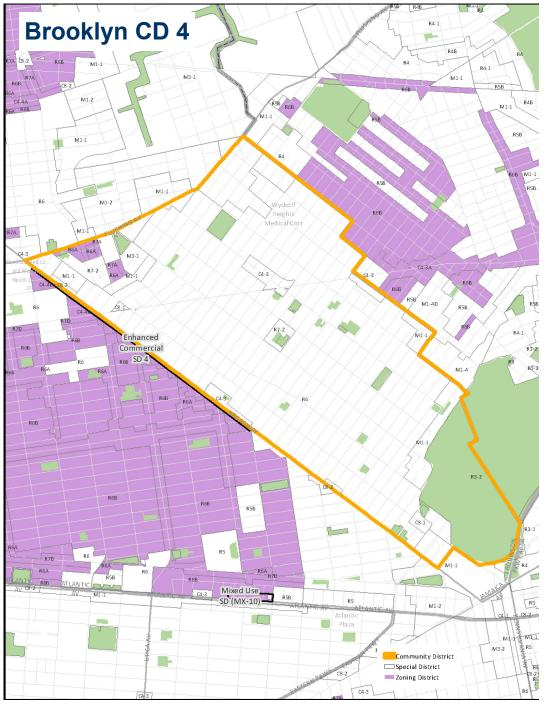
PURPOSE: In many instances, changing regulations and building practices have made it difficult to fit floor area already permitted today within existing building envelopes. Current regulations limit design flexibility and can result in buildings that lack the variation and texture of older apartment buildings. The proposal also provides minor increases in height to encourage housing production and increase design flexibility.

APPLICABILITY: Residential development in moderate and high density zoning districts and their commercial district equivalents.

Contextual Districts: Basic Residential changes

 In order to fit all permitted floor area and allow better design, maximum heights would be updated in the contextual districts shaded on the map.

			Basic Modifications		
Res. Equiv.	Zoning District	Existing Max Height	Basic Basic Proposed Height (Stories) Difference		
R6A	R6A	70'	75' (7)	5′	
R6B	R6B	50'	55' (5)	5′	
R7A	R7A	80'	85' (8)	5′	





Non-Contextual Districts: Basic Residential changes

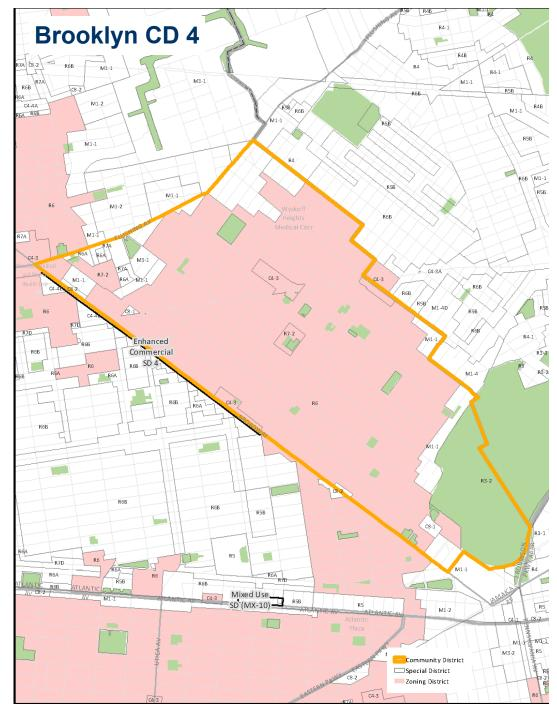
- In Non-Contextual Districts, buildings have a "Quality Housing option" similar to the Contextual envelope.
- In order to match the Contextual envelope, the Quality Housing option will be updated in the shaded districts.

			Basic Residential Modifications		
Res. Equiv.	Zoning District	Existing Max Height	Basic Proposed (Stories)	Basic Height Difference	
R6 (narrow)	C4-3	55'	55' (5)	0'	
	R6	55'	55' (5)	0'	
R6 (wide)	C4-3	70'	75' (7)	5'	
	R6	70'	75' (7)	5′	
R7-2 (narrow)	R7-2	75'	75' (7)	0'	
R7-2 (wide)	R7-2	80'	85' (8)	5′	

* In addition, developments in R6 through R10 districts could use the applicable Quality Housing option envelope.



5



Inclusionary Housing height changes

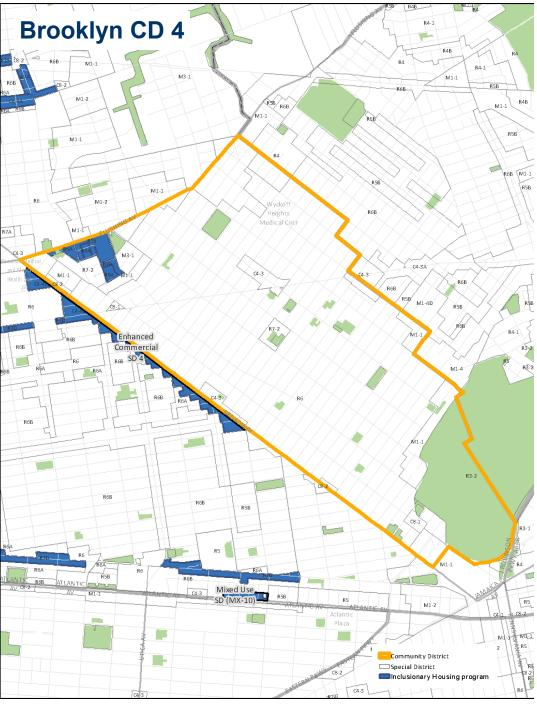
PURPOSE: Affordable and senior housing developments have found it especially difficult to fit permitted floor area in existing envelopes. Where zoning allows additional floor area for affordable or senior housing, the proposal will provide flexibility to fit all permitted floor area without compromising housing quality.

APPLICABILITY: Inclusionary housing development in designated moderate and high density zoning districts and their commercial district equivalents.

Inclusionary Housing Areas: Proposed height changes

• In order to fit permitted floor area without sacrificing quality, maximum heights would be updated in the shaded Inclusionary Housing Areas.

			Inclusionary		
			Modifications		
		Existing Base Height	•		
Res. Equiv.	Zoning District	(stories)	(Stories)	Difference	
R6A	R6A	75'(7)	85' (8)	10' (1)	
R7A	R7A	85' (8)	105' (10)	20' (2)	





Affordable Senior Housing height and floor area changes

PURPOSE: Older New Yorkers are a diverse and rapidly growing segment of the city's population. There is an increasing need for a range of housing and long-term care options for our seniors. The proposal encourages greater housing production and a greater variety of residential options for older New Yorkers.

APPLICABILITY: Affordable Independent Residences for Seniors (AIRS) and Long Term Care Facilities (LTCF) in R3-R10 zoning districts and their commercial district equivalents.

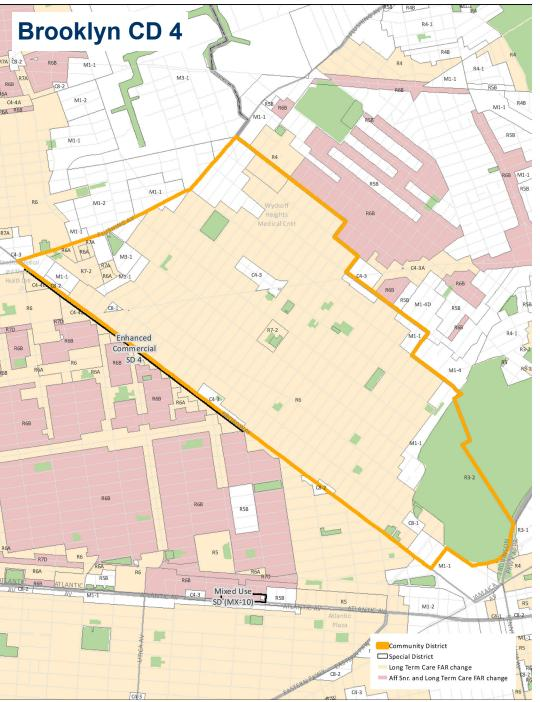
Affordable Senior Housing and Long Term Care Floor Area

 Floor area ratio maximums would be updated for certain types of affordable senior housing and long term care facilities in the districts shaded on the map.

				PROPOSED
Res. Equiv.	Zoning District	Existing nonprofit residences for the elderly (FAR)	Existing Nursing Home and Health Related Facilities (FAR)	Aff. Ind. Residences for Seniors and Long Term Care (FAR)
R3	R3-2	0.95	0.5	0.95
R4	R4	1.29	0.75	1.29
R6	C4-3	3.9	2.43	3.9
	R6	3.9	2.43	3.9
R6A	R6A	3.9	3	3.9
R6B	R6B	2	2	2.2
R7	R7-2	5.01	3.44	5.01
R7A	R7A	5.01	4	5.01

SING NEW YORK

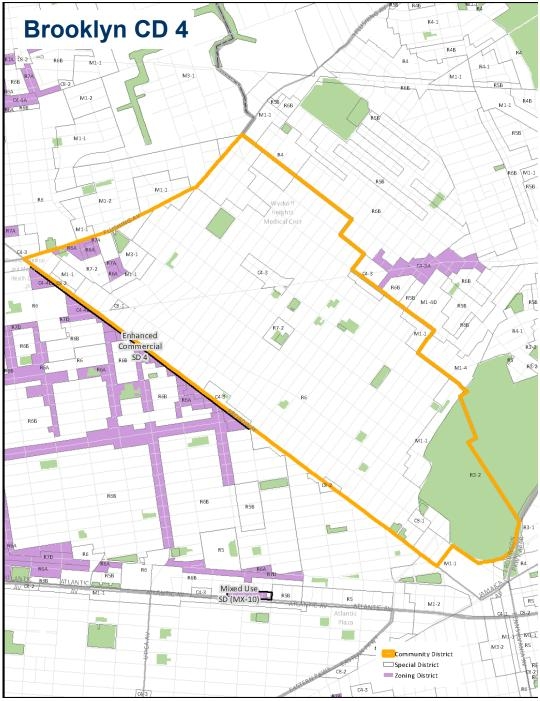
9



Affordable Senior Housing and Long Term Care: Contextual districts

 To fit permitted floor area, maximum heights would be updated in the contextual districts shaded on the map.

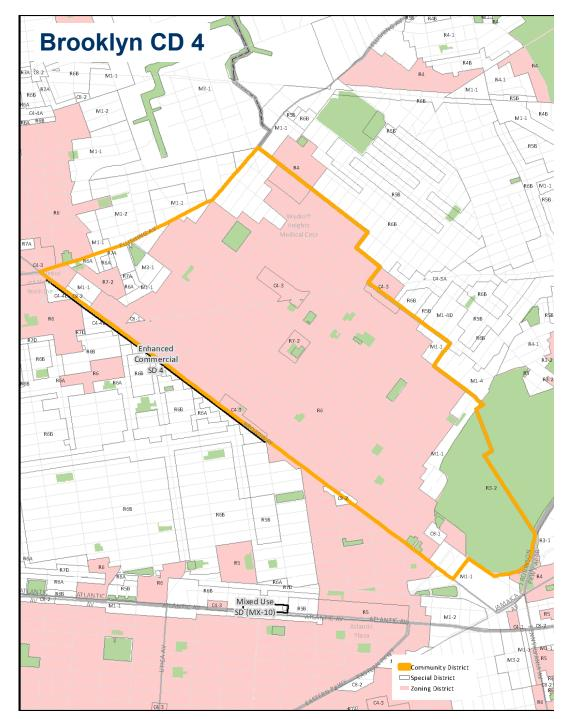
			Senior		
			Modifications		
			AIRS and AIRS and		
		Existing	LTCF	LTCF	
		Height	Proposed		
Res. Equiv.	Zoning District	(stories)	(Stories)	Difference	
R6A	R6A	75'(7)	85' (8)	10' (1)	
R7A	R7A	85' (8)	105' (10)	20′ (2)	





Affordable Senior Housing and Long Term Care: Non-Contextual districts

- Currently affordable senior housing developments in non-contextual districts may choose between a height factor building, without fixed height maximums, or a Quality Housing option, which creates a contextual envelope.
- Buildings providing affordable senior housing or long-term care facilities would be able to utilize the enhanced Quality Housing envelope applicable for that zoning district.





Transit Zone parking changes

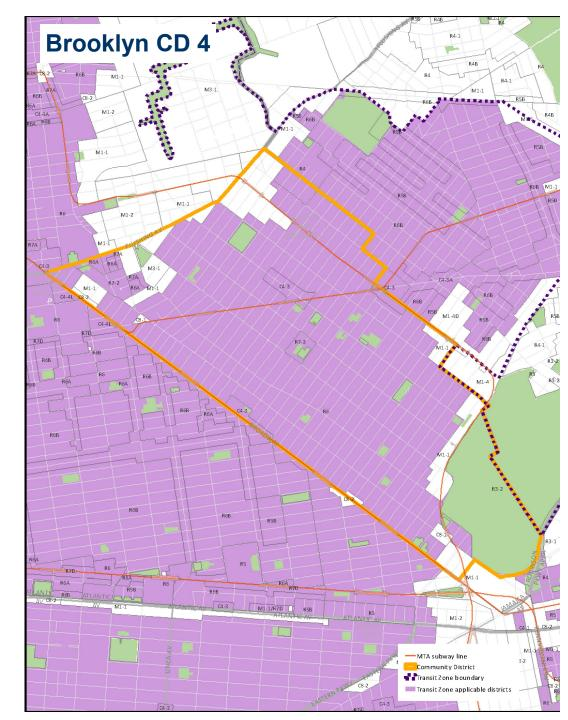
PURPOSE: The cost of providing off-street parking can hamper the production of affordable housing. In transit-accessible neighborhoods, low-income households own many fewer cars, and often don't use the parking that has been provided. The proposal eliminates or reduces parking requirements for a range of affordable and senior housing units.

APPLICABILITY: Affordable and affordable senior housing in moderate and high density zoning districts where car-ownership is low.

Transit Zone: Off-street parking requirements

- All of Brooklyn CD4 is located in the proposed Transit Zone.
- To encourage senior and affordable housing, parking requirements would be eliminated for new affordable and senior units in the Transit Zone shaded on the map.
- Outside the Transit Zone, parking requirements for new senior and affordable housing will be simplified and in some cases reduced.

13



Other Reference Maps

For informational purposes we are providing reference maps for other areas in this Community District.

Special Areas

FRESH Zoning Incentive Program

• The proposal will harmonize groundfloor transparency requirements with citywide rules. As is the case today, the CPC authorization for additional height for FRESH developments will be added to underlying district maximums.

