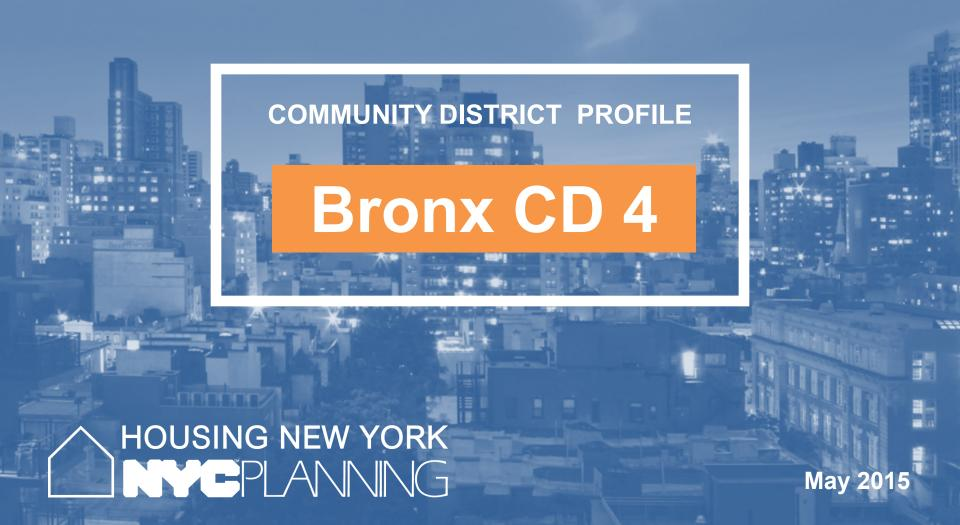
## **HOUSING NEW YORK:**

**Zoning for Quality and Affordability** 

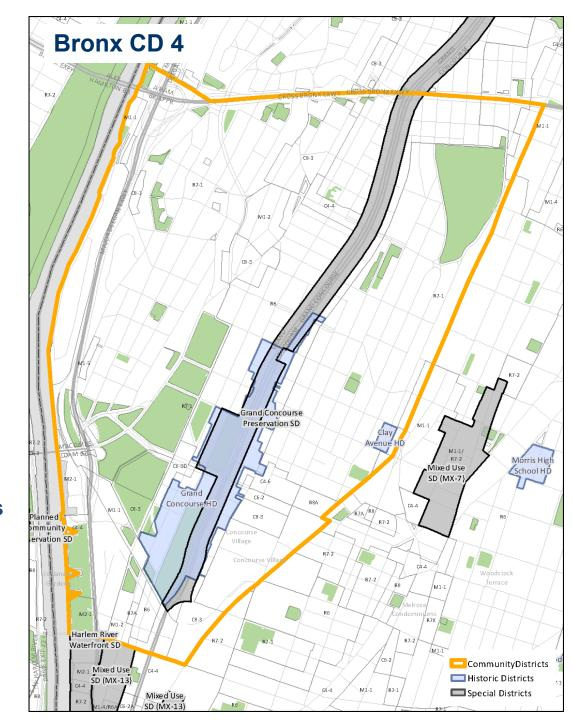


# <u>Purpose</u>: To promote affordable housing and foster diverse, livable neighborhoods

### **Applicability in Bronx CD 4**

- Basic Residential Height Changes
  - Contextual
  - Non-Contextual
- Inclusionary Housing Height Changes
- Senior Housing FAR and Height Changes
  - Contextual
  - Non-Contextual
- Parking Changes
  - Transit Zone
- Zoning Special Districts and Areas
  - Grand Concourse Preservation District
- Other Reference Maps
  - Historic District
  - FRESH Program area
  - FEMA Flood Zone





## Basic Residential height changes

**PURPOSE:** In many instances, changing regulations and building practices have made it difficult to fit floor area already permitted today within existing building envelopes. Current regulations limit design flexibility and can result in buildings that lack the variation and texture of older apartment buildings. The proposal also provides minor increases in height to encourage housing production and increase design flexibility.

**APPLICABILITY:** Residential development in moderate and high density zoning districts and their commercial district equivalents.

# **Contextual Districts: Basic Residential changes**

 In order to better accommodate the floor area already permitted today and allow better design, maximum heights would be updated in the contextual districts shaded on the map.

παρ.	Basic
	Modification

			modifications	
			Basic	Basic
Residential	Zoning	Existing	Proposed	Height
Equivalent	District	Max Height	Stories	Difference
R7A	R7A	80'	85' (8)	5'
D0.4	NA4 A/DOA	120/	435//43\	F/
R8A	M1-4/R8A	120'	125' (12)	5'
	R8A	120'	125' (12)	5'



# **Non-Contextual Districts: Basic Residential changes**

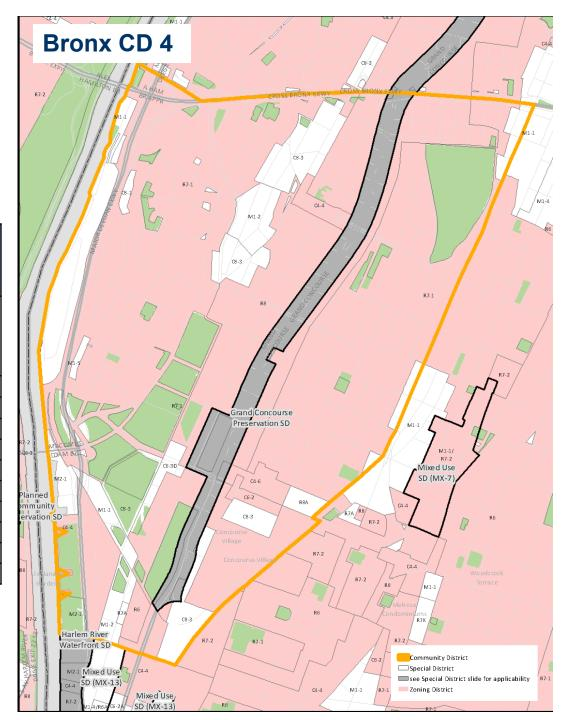
- In Non-Contextual Districts, buildings have a "Quality Housing option" similar to the Contextual envelope.
- In order to match the Contextual envelope, the Quality Housing option will be updated in the shaded districts.

#### Basic Residential Modifications

		Existing	Basic	Basic
Residential	Zoning	Max	Proposed	Height
Equivalent	District	Height	Stories	Difference
R6 (wide)	R6	70′	75' (7)	5'
R7-1 (wide)	R7-1	80'	85' (8)	5'
R7-2 (wide)	C4-4	80'	85' (8)	5`
	R7-2	80'	85' (8)	5'
R8 (narrow)	C6-2	105'	125' (12)	20′
	R8	105'	125' (12)	20′
R8 (wide)	C6-2	120'	145' (14)	25′
	R8	120'	145' (14)	25′
R10 (narrow)	C4-6	185'	195' (19)	10'
R10 (wide)	C4-6	210′	215' (21)	5'

<sup>\*</sup> In addition, developments in R6 through R10 districts could use the applicable Quality Housing option envelope.





## Inclusionary Housing height changes

**PURPOSE:** Affordable and senior housing developments have found it especially difficult to fit permitted floor area in existing envelopes. Where zoning allows additional floor area for affordable or senior housing, the proposal will provide flexibility to fit all permitted floor area without compromising housing quality.

**APPLICABILITY:** Inclusionary housing development in designated moderate and high density zoning districts and their commercial district equivalents.

# **Inclusionary Housing Areas:** Proposed height changes

 In order to fit permitted floor area without sacrificing quality, maximum heights would be updated in the shaded Inclusionary Housing Areas.

				Modifications		
Res. Equiv.	Zoning District	Existing Max Height	IH Base Modification Stories	IH Proposed Stories	IH Height Difference	
R7A	R7A	80'	85' (8)	105′ (10)	20' (2)	
R8A	M1- 4/R8A	120′	125' (12)	145′ (14)	20' (2)	
			ı	ı	1	

125' (12)

145' (14)

20' (2)





# Affordable Senior Housing height and floor area changes

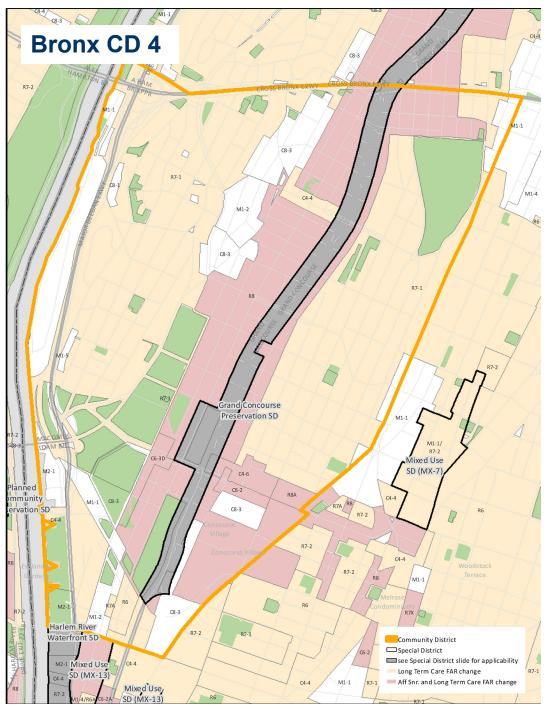
**PURPOSE:** Older New Yorkers are a diverse and rapidly growing segment of the city's population. There is an increasing need for a range of housing and long-term care options for our seniors. The proposal encourages greater housing production and a greater variety of residential options for older New Yorkers.

**APPLICABILITY:** Affordable Independent Residences for Seniors (AIRS) and Long Term Care Facilities (LTCF) in R3-R10 zoning districts and their commercial district equivalents.

# Affordable Senior Housing and Long Term Care Floor Area

 Floor area ratio maximums would be updated for certain types of affordable senior housing and long term care facilities in the districts shaded on the map.

				PROPOSED
		Existing		Proposed
		nonprofit	Existing	Affordable
		residences	Nursing Home	Independent
		for the	and Health	Residences for
Residential	Zoning	elderly	Related	Seniors and Long
Equivalent	District	(FAR)	Facilities (FAR)	Term Care (FAR)
R6	R6	3.9	2.43	3.9
R7	C4-4	5.01	3.44	5.01
	R7-1	5.01	3.44	5.01
	R7-2	5.01	3.44	5.01
R7A	R7A	5.01	4	5.01
R8	C6-2	6.02	6.02	7.2
	R8	6.02	6.02	7.2
R8A	R8A	6.02	6.02	7.2
R9D	C6-3D	9.00	9	10
R10	C4-6	10.00	10	12





# Affordable Senior Housing and Long Term Care: Contextual districts

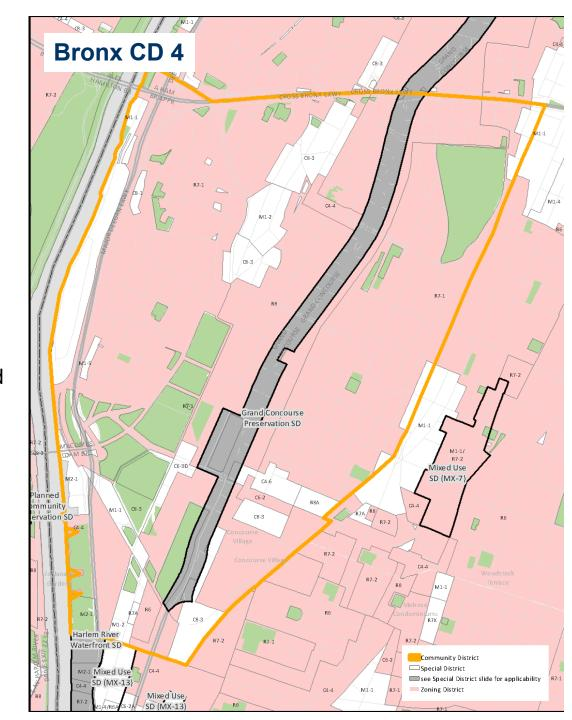
 To fit permitted floor area, maximum heights would be updated in the contextual districts shaded on the map.

			Senior	
			Modifications	
Res. Equiv.	Zoning District	Existing Height (stories)	AIRS and LTCF Proposed (Stories)	AIRS and LTCF Height Difference
R7A	R7A	85' (8)	105' (10)	20' (2)
R8A	R8A	125' (12)	145' (14)	20' (2)



# Affordable Senior Housing and Long Term Care: Non-Contextual districts

- Currently affordable senior housing developments in non-contextual districts may choose between a height factor building, without fixed height maximums, or a Quality Housing option, which creates a contextual envelope.
- Buildings providing affordable senior housing or long-term care facilities would be able to utilize the enhanced Quality Housing envelope applicable for that zoning district.



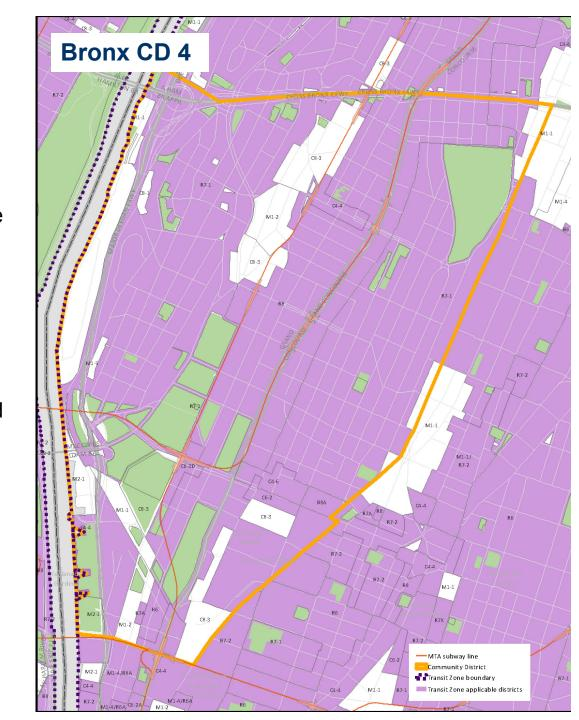
### **Transit Zone parking changes**

**PURPOSE:** The cost of providing off-street parking can hamper the production of affordable housing. In transit-accessible neighborhoods, low-income households own many fewer cars, and often don't use the parking that has been provided. The proposal eliminates or reduces parking requirements for a range of affordable and senior housing units.

**APPLICABILITY:** Affordable and affordable senior housing in moderate and high density zoning districts where car-ownership is low.

# **Transit Zone:** Off-street parking requirements

- All multifamily zoning districts in Bronx CD 4 are included in the proposed Transit Zone.
- To encourage senior and affordable housing, parking requirements would be eliminated for new affordable and senior units in the Transit Zone shaded on the map.
- Outside the Transit Zone, parking requirements for new senior and affordable housing will be simplified and in some cases reduced.



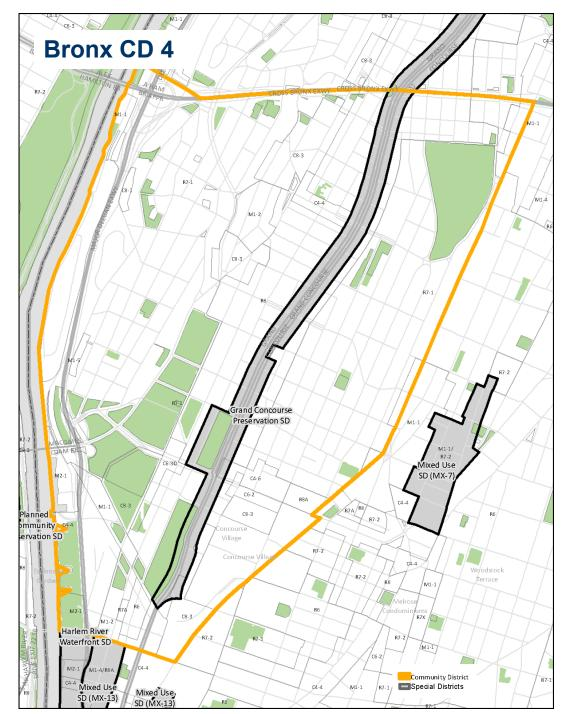
## **Zoning Special Districts and Areas**

PURPOSE: Where appropriate, the proposal will modify regulations in special zoning areas to promote the overall goals of the Zoning for Quality and Affordability text amendment. The proposal will not modify regulations that are essential to the character and purpose of the special areas.

APPLICABILITY: Special Districts, Waterfront Areas

### **Zoning Special Districts**

- The Grand Concourse Preservation District is intended to protect the distinctive art deco composition and scale of apartments that line this thoroughfare. ZQA proposes no changes are proposed to the special district's regulations which include use and bulk controls. ZQAs general changes to the underlying regulations are not modified by the Special District and would be applicable. These include:
  - Modifications to street wall and maximum heights in the in R8 zoning districts in the special districts (R8X applies)
  - Provisions for design flexibility applicable in R6+ districts (such as court and density factor regulations)
  - Provisions for constrained lots applicable in R6+ districts (such as shallow lot regulations)
  - Parking requirements for affordable housing and affordable senior housing



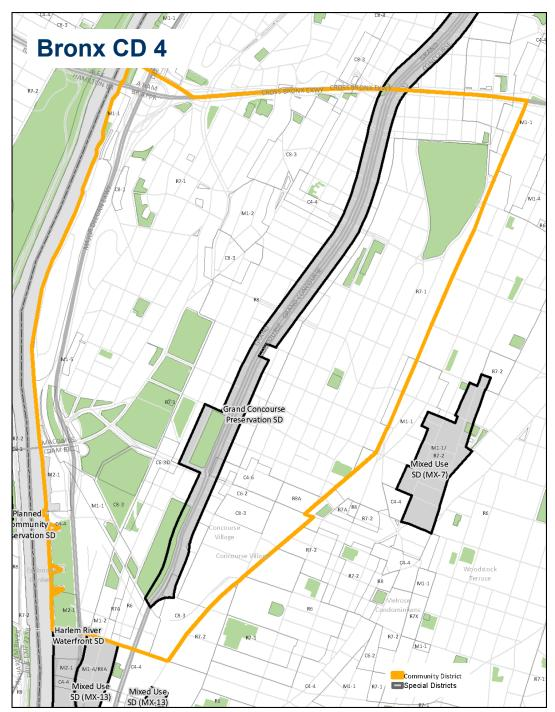
#### **Waterfront Area**

Waterfront zoning is intended to maximize the public's access to the city's waterfront resources while enabling appropriate redevelopment along the shoreline. The district includes special regulations for use, bulk and urban design. ZQA proposes the following changes:

- ZR 62-323 updates regulations for non-profit residences for the elderly to bring in line with rules Citywide for affordable senior housing and care facilities.
- ZR 62-341(d) updates the base and maximum heights to reflect proposed changes to underlying contextual districts.
- ZR 62-354(f) updates to the ground floor transparency and use requirements within Waterfront Access Plan to be consistent with rules Citywide.

ZQA's general changes to the underlying regulations which are not modified by Waterfront zoning would be applicable. These include:

- Provisions for design flexibility applicable in R6+ districts (such as court and density factor regulations)
- Provisions for constrained lots applicable in R6+ districts (such as shallow lot regulations)

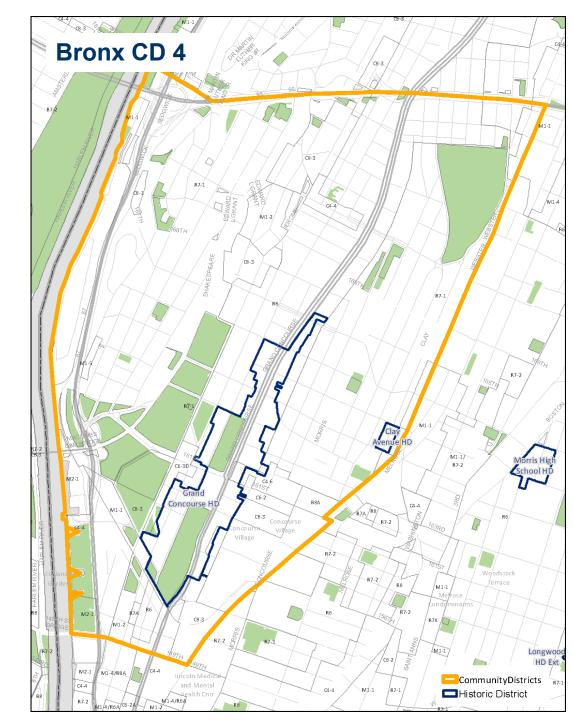


## **Other Reference Maps**

For informational purposes we are providing reference maps for other areas in this Community District.

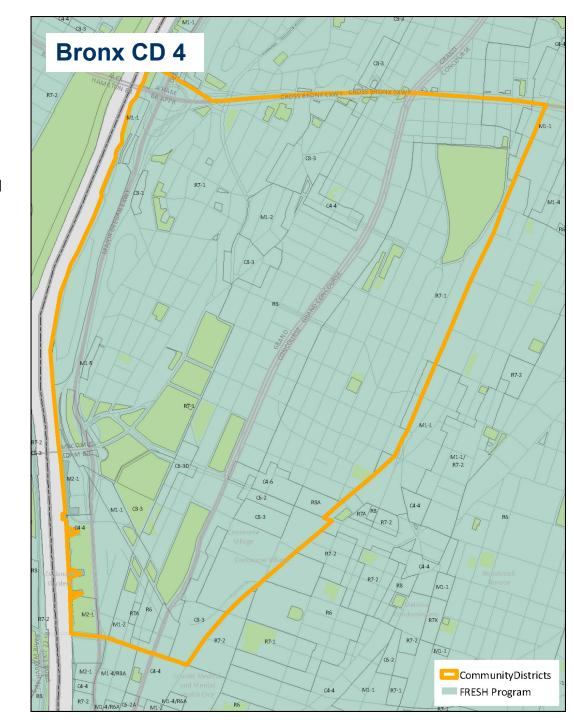
#### **Historic Districts**

The proposal will not alter Landmark
 Preservation Commission (LPC) review of all
 modifications and new buildings in historic
 districts. No additional height would be
 permitted without public input and LPC
 approval.



#### **FRESH Zoning Incentive Program**

The proposal will harmonize ground-floor transparency requirements with citywide rules. As is the case today, the CPC authorization for additional height for FRESH developments will be added to underlying district maximums.



#### **FEMA Flood Zones**

 Maximum heights will increase with underlying districts and continue to be measured from the Flood Resistant Construction Elevation (FRCE).

