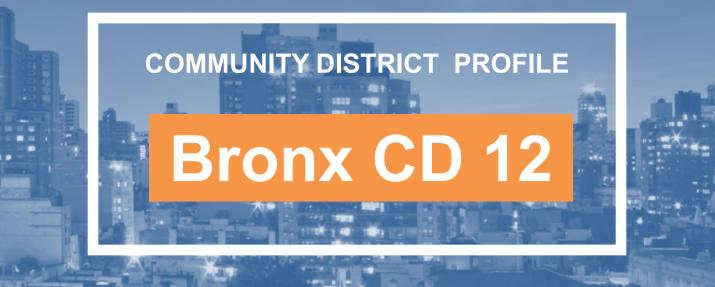
HOUSING NEW YORK: Zoning for Quality and Affordability



HOUSING NEW YORK

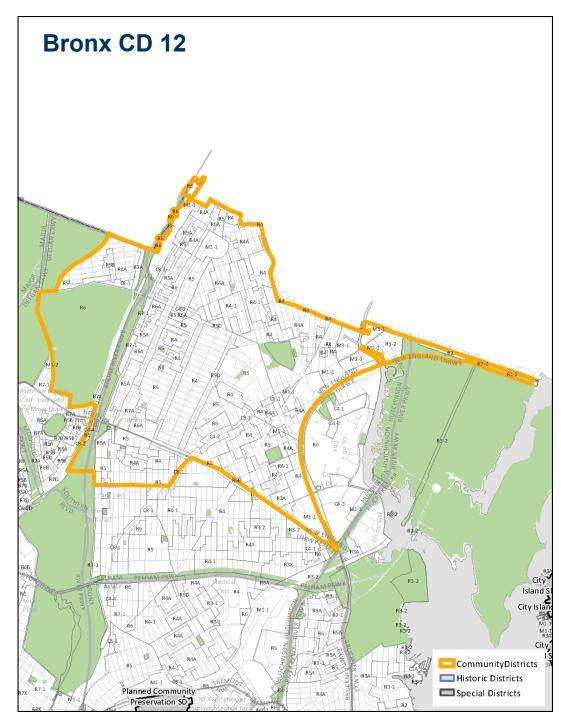
May 2015

Purpose: To promote affordable housing and foster diverse, livable neighborhoods

Applicability in Bronx CD 12:

- Basic Residential Height Changes:
 - Contextual
 - Non-Contextual
- Senior Housing Far and Height Changes :
 - Contextual
 - Non-Contextual
- Parking Changes:
 - Transit Zone
- Zoning Special Areas
 - Waterfront Areas
- Other Reference Maps
 - FEMA Flood Zone





Basic Residential height changes

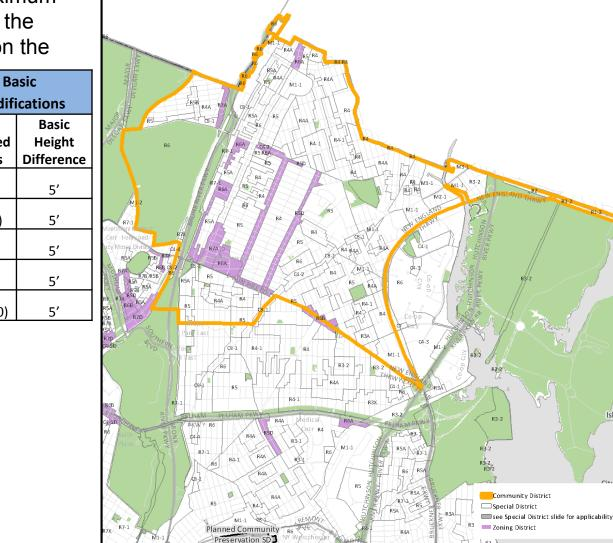
PURPOSE: In many instances, changing regulations and building practices have made it difficult to fit floor area already permitted today within existing building envelopes. Current regulations limit design flexibility and can result in buildings that lack the variation and texture of older apartment buildings. The proposal also provides minor increases in height to encourage housing production and increase design flexibility.

APPLICABILITY: Residential development in moderate and high density zoning districts and their commercial district equivalents.

<u>Contextual Districts:</u> Basic Residential changes

 In order to better accommodate the floor area already permitted today and allow better design, maximum heights would be updated in the contextual districts shaded on the map.

Bronx	CD	12
--------------	----	----



City Island SI

> City Island ^{R3AI} ^{M1-2} ^{R3AI} ^{R3AI}

			Modifications	
Residential Equivalent	Zoning District	Existing Max Height	Basic Proposed Stories	Basic Height Difference
R5D	R5D	40'	45' (4)	5′
R6A	R6A	70'	75'(7)	5′
R6B	R6B	50'	55' (5)	5′
R7A	R7A	80'	85' (8)	5′
R7D	R7D	100'	105' (10)	5′

Non-Contextual Districts: Basic Residential changes

- In Non-Contextual Districts, buildings have a "Quality Housing option" similar to the Contextual envelope.
- In order to match the Contextual envelope, the Quality Housing option will be updated in the shaded districts.

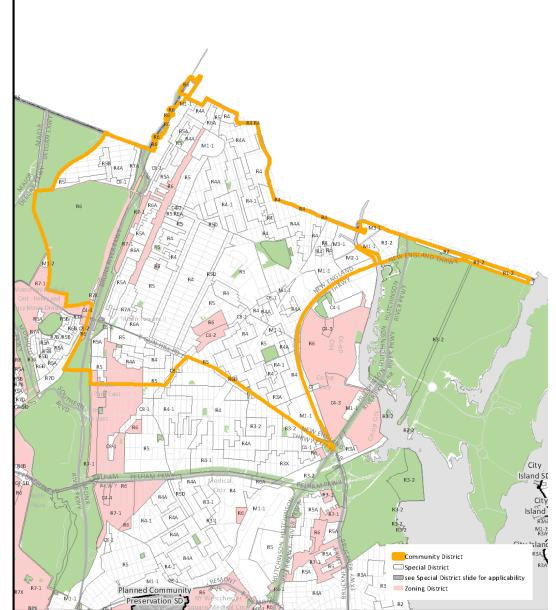
			Basic Residential Modifications		
Residential Equivalent	Zoning District	Existing Max Height	Basic Proposed Stories	Basic Height Difference	
R6 (wide)	C4-2	70'	75' (7)	5′	
	R6	70′	75' (7)	5'	
R7-1 (wide)	R7-1	80'	85' (8)	5'	
R7-2 (wide)	C4-4	80'	85' (8)	5′	

* In addition, developments in R6 through R10 districts could use the applicable Quality Housing option envelope.



5

Bronx CD 12



Affordable Senior Housing height and floor area changes

PURPOSE: Older New Yorkers are a diverse and rapidly growing segment of the city's population. There is an increasing need for a range of housing and long-term care options for our seniors. The proposal encourages greater housing production and a greater variety of residential options for older New Yorkers.

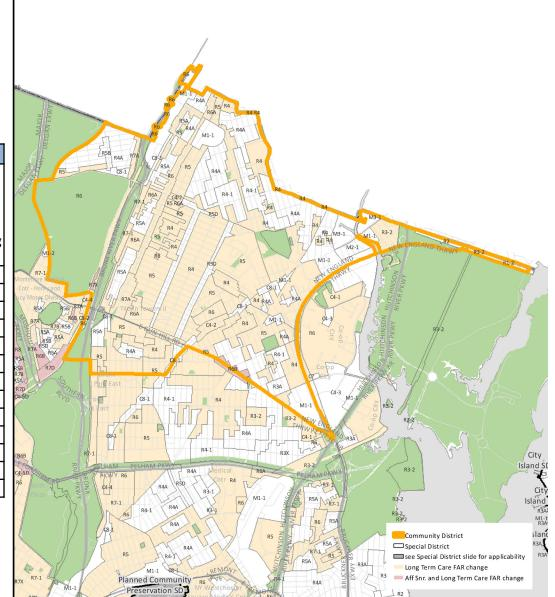
APPLICABILITY: Affordable Independent Residences for Seniors (AIRS) and Long Term Care Facilities (LTCF) in R3-R10 zoning districts and their commercial district equivalents.

Affordable Senior Housing and Long Term Care Floor Area

 Floor area ratio maximums would be updated for certain types of affordable senior housing and long term care facilities in the districts shaded on the map.

				PROPOSED
		Existing nonprofit residences for the	Existing Nursing Home and Health	Proposed Affordable Independent Residences for
Residential	Zoning	elderly	Related	Seniors and Long
Equivalent	District	(FAR)	Facilities (FAR)	Term Care (FAR)
R3	R3-2	0.95	0.5	0.95
R4	R4	1.29	0.75	1.29
R5	C4-1	1.95	1.27	1.95
	R5	1.95	1.27	1.95
R6	C4-2	3.9	2.43	3.9
	R6	3.9	2.43	3.9
R6A	R6A	3.9	3	3.9
R6B	R6B	2	2	2.2
R7	C4-4	5.01	3.44	5.01
	R7-1	5.01	3.44	5.01
R7A	R7A	5.01	4	5.01
R7D	R7D	5.01	4.2	5.6
R7X	R7X	5.01	5	6

Bronx CD 12

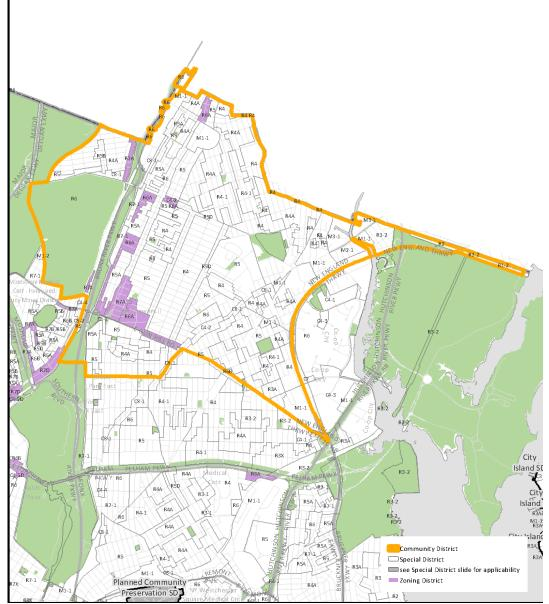




Affordable Senior Housing and Long Term Care: Contextual districts

 To fit permitted floor area, maximum heights would be updated in the contextual districts shaded on the map.

Bronx	CD	12
--------------	----	----



			Modifications	
Res. Equiv.	Zoning District	Existing Height (stories)	AIRS and LTCF Proposed (Stories)	LTCF
R6A	R6A	75'(7)	85' (8)	10' (1)
R7A	R7A	85' (8)	105' (10)	20' (2)
R7D	R7D	105' (10)	125' (12)	20' (2)
R7X	R7X	125' (12)	145' (14)	20' (2)

Senior

Affordable Senior Housing and Long Term Care: Non-Contextual districts

- Currently affordable senior housing developments in non-contextual districts may choose between a height factor building, without fixed height maximums, or a Quality Housing option, which creates a contextual envelope.
- Buildings providing affordable senior housing or long-term care facilities would be able to utilize the enhanced Quality Housing envelope applicable for that zoning district.

Bronx CD 12

Planned Community

Preservation SD

City Island SI City Island R3A M1.1 R3A Situ Island R3A

Community District

Zoning Distric

see Special District slide for applicability



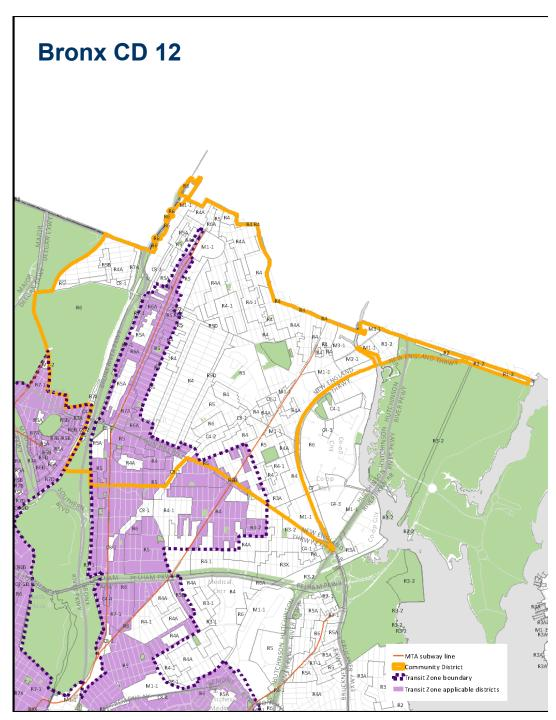
Transit Zone parking changes

PURPOSE: The cost of providing off-street parking can hamper the production of affordable housing. In transit-accessible neighborhoods, low-income households own many fewer cars, and often don't use the parking that has been provided. The proposal eliminates or reduces parking requirements for a range of affordable and senior housing units.

APPLICABILITY: Affordable and affordable senior housing in moderate and high density zoning districts where car-ownership is low.

Transit Zone: Off-street parking requirements

- Portions of Bronx CD 12 are included in the proposed Transit Zone.
- To encourage senior and affordable housing, parking requirements would be eliminated for new affordable and senior units in the Transit Zone shaded on the map.
- Outside the Transit Zone, parking requirements for new senior and affordable housing will be simplified and in some cases reduced.



11 HOUSING NEW YORK

Zoning Special Areas

PURPOSE: Where appropriate, the proposal will modify regulations in special zoning areas to promote the overall goals of the Zoning for Quality and Affordability text amendment. The proposal will not modify regulations that are essential to the character and purpose of the special areas.

APPLICABILITY: Waterfront Area

Special Areas

Waterfront Area

Waterfront zoning is intended to maximize the public's access to the city's waterfront resources while enabling appropriate redevelopment along the shoreline. The district includes special regulations for use, bulk and urban design. ZQA proposes the following changes:

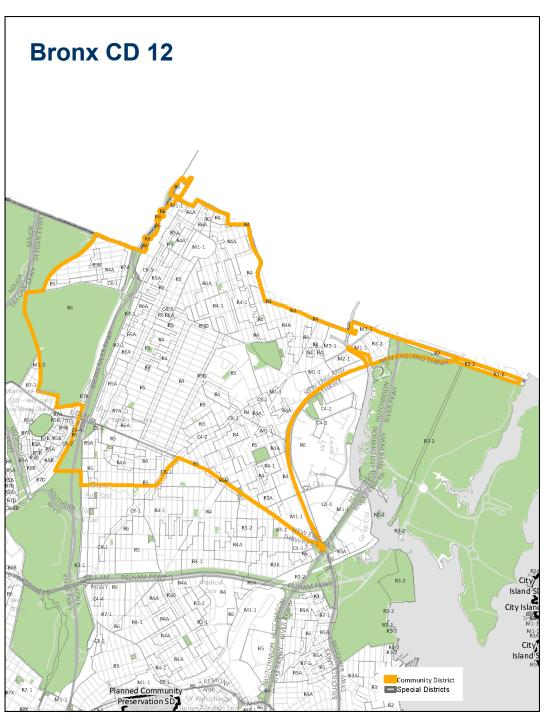
- ZR 62-323 updates regulations for non-profit residences for the elderly to bring in line with rules Citywide for affordable senior housing and care facilities.
- ZR 62-341(d) updates the base and maximum heights to reflect proposed changes to underlying contextual districts.

• ZR 62-354(f) – updates to the ground floor transparency and use requirements within Waterfront Access Plan to be consistent with rules Citywide.

ZQA's general changes to the underlying regulations which are not modified by Waterfront zoning would be applicable. These include:

• Provisions for design flexibility applicable in R6+ districts (such as court and density factor regulations)

• Provisions for constrained lots applicable in R6+ districts (such as shallow lot regulations)



Other Reference Maps

For informational purposes we are providing reference maps for other areas in this Community District.

Special Areas

FEMA Flood Zone

• Maximum heights will increase with underlying districts and continue to be measured from the Flood Resistant Construction Elevation (FRCE).

