#### HOUSING NEW YORK: Zoning for Quality and Affordability

# COMMUNITY DISTRICT PROFILE

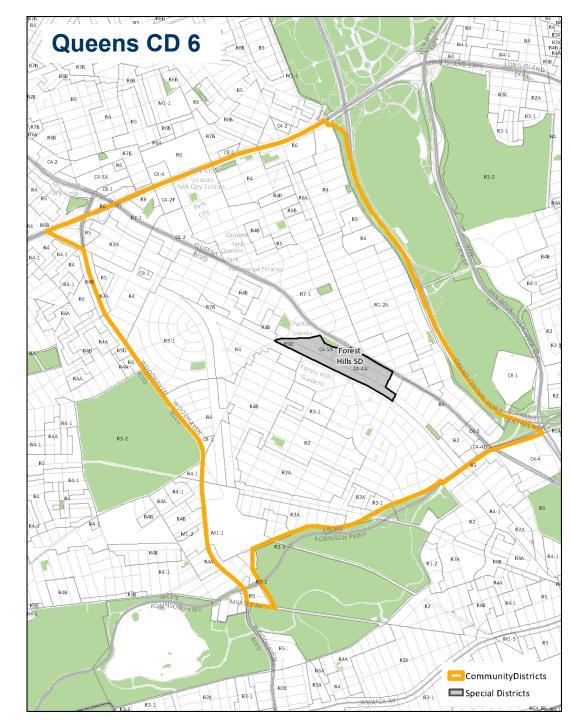
## HOUSING NEW YORK

May 2015

**Purpose:** To promote affordable housing and foster diverse, livable neighborhoods

#### Applicability in Queens CD 6

- Basic Residential Height Changes
  - Contextual
  - Non-Contextual
- Senior Housing FAR and Height Changes
  - Contextual
  - Non-Contextual
- Parking Changes
  - Transit Zone
- Zoning Special Districts





#### **Basic Residential height changes**

**PURPOSE:** In many instances, changing regulations and building practices have made it difficult to fit floor area already permitted today within existing building envelopes. Current regulations limit design flexibility and can result in buildings that lack the variation and texture of older apartment buildings. The proposal also provides minor increases in height to encourage housing production and increase design flexibility.

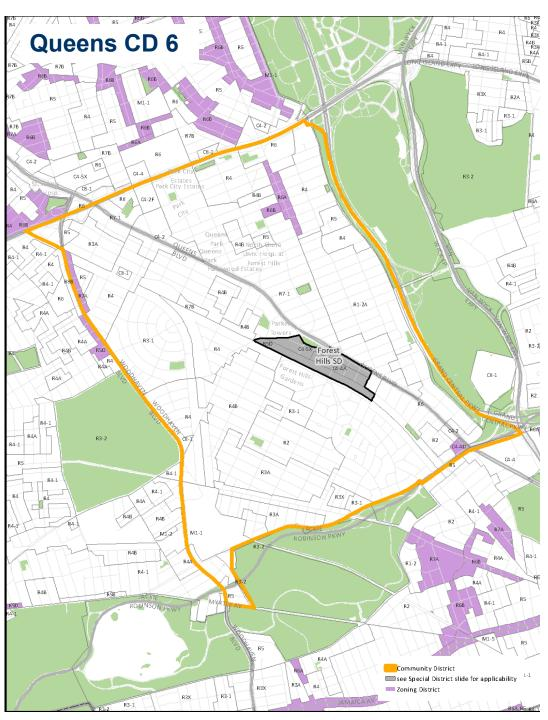
**APPLICABILITY:** Residential development in moderate and high density zoning districts and their commercial district equivalents.

#### **Contextual Districts:** Basic Residential changes

 In order to better accommodate the floor area already permitted today and allow better design, maximum heights would be updated in the contextual districts shaded on the map.

			Basic		
			Modifications		
Res. Equiv.	Zoning District	Existing Max Height	Basic Proposed (Stories)	Basic Height Difference	
R5D	R5D	40'	45' (4)	5′	
R6A	R6A	70'	75' (7)	5′	
R6B	R6B	50'	55' (5)	5′	
R7A	R7A	80'	85' (8)	5′	
R8A	C4-4D	120'	125' (12)	5′	

SING NEW YORK



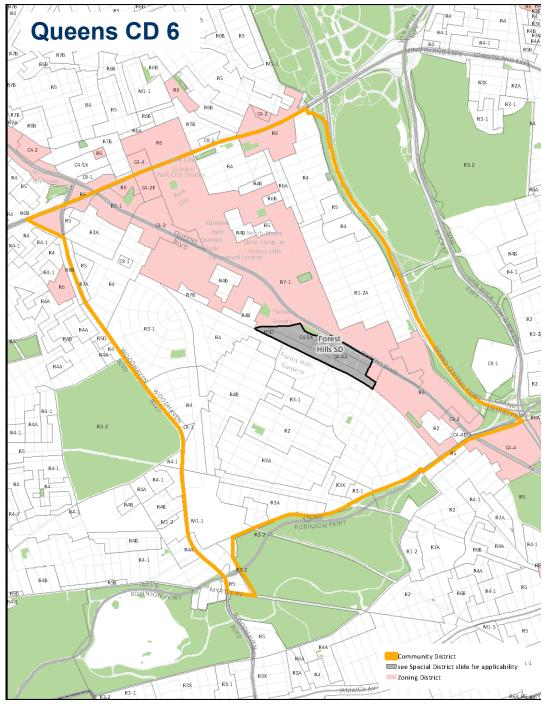
#### **Non-Contextual Districts:** Basic Residential changes

- In Non-Contextual Districts, buildings have a "Quality Housing option" similar to the Contextual envelope.
- In order to match the Contextual envelope, the Quality Housing option will be updated in the shaded districts.

			Basic	
			Residential	
			Modific	ations
		Existing Max	Basic Proposed	Basic Height Differen
Res. Equiv.	Zoning District	Height	(Stories)	се
R6 (narrow)	C4-2	55'	55' (5)	0'
	R6	55'	55' (5)	0'
R6 (wide)	C4-2	70'	75' (7)	5′
	R6	70'	75' (7)	5′
R7-1 (narrow)	R7-1	75'	75' (7)	0'
R7-1 (wide)	R7-1	80'	85' (8)	5′
R7-2 (narrow)	C4-4	75'	75' (7)	0'
R7-2 (wide)	C4-4	80'	85' (8)	5′
R8 (narrow)	C4-2F	105'	125' (12)	20'
	R8	105'	125' (12)	20'
R8 (wide)	C4-2F	120′	145' (14)	25'
	R8	120′	145' (14)	25'

\* In addition, developments in R6 through R10 districts could use the applicable Quality Housing option envelope.





### Affordable Senior Housing height and floor area changes

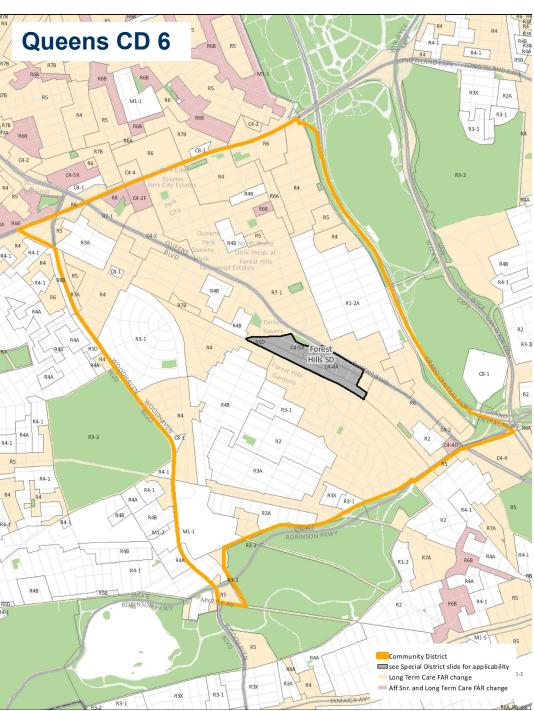
**PURPOSE:** Older New Yorkers are a diverse and rapidly growing segment of the city's population. There is an increasing need for a range of housing and long-term care options for our seniors. The proposal encourages greater housing production and a greater variety of residential options for older New Yorkers.

**APPLICABILITY:** Affordable Independent Residences for Seniors (AIRS) and Long Term Care Facilities (LTCF) in R3-R10 zoning districts and their commercial district equivalents.

#### Affordable Senior Housing and Long Term Care Floor Area

 Floor area ratio maximums would be updated for certain types of affordable senior housing and long term care facilities in the districts shaded on the map.

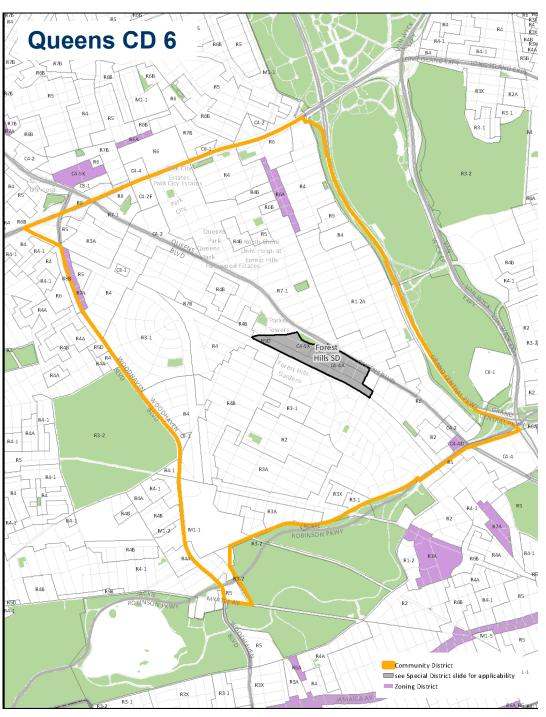
				PROPOSED
Res. Equiv.	Zoning District	Existing nonprofit residences for the elderly (FAR)	Existing Nursing Home and Health Related Facilities (FAR)	Aff. Ind. Residences for Seniors and Long Term Care (FAR)
R3-2	R3-2	0.95	0.5	0.95
R4	R4	1.29	0.75	1.29
R5	R5	1.95	1.27	1.95
R6	C4-2	3.9	2.43	3.9
	R6	3.9	2.43	3.9
R6A	R6A	3.9	3	3.9
R6B	R6B	2	2	2.2
R7	C4-4	5.01	3.44	5.01
	R7-1	5.01	3.44	5.01
R7A	R7A	5.01	4	5.01
R7B	R7B	3.9	3	3.9
R8	C4-2F	6.02	6.02	7.2
	R8	6.02	6.02	7.2
R8A	C4-4D	6.02	6.02	7.2



#### Affordable Senior Housing and Long Term Care: Contextual districts

 To better accommodate floor area already permitted today, maximum heights would be updated in the contextual districts shaded on the map.

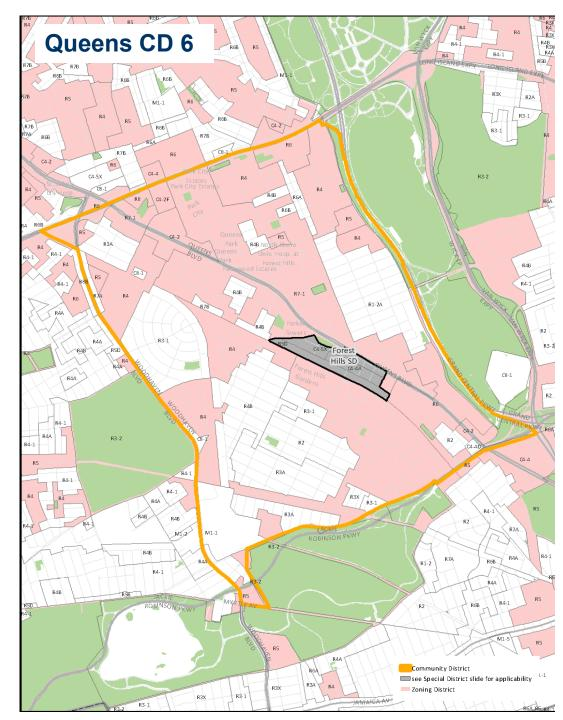
			Senior Modifications		
Res. Equiv.	Zoning District	Existing Height (stories)	AIRS and LTCF Proposed (Stories)	LTCF	
R6A	R6A	75' (7)	85' (8)	10' (1)	
R7A	R7A	85' (8)	105' (10)	20' (2)	
R8A	C4-4D	125' (12)	145' (14)	20′ (2)	



8 HOUSING NEW YORK

#### **Affordable Senior Housing** and Long Term Care: **Non-Contextual districts**

- Currently affordable senior housing developments in non-contextual districts may choose between a height factor building, without fixed height maximums, or a Quality Housing option, which creates a contextual envelope.
- Buildings providing affordable senior housing or long-term care facilities would be able to utilize the enhanced Quality Housing envelope applicable for that zoning district.



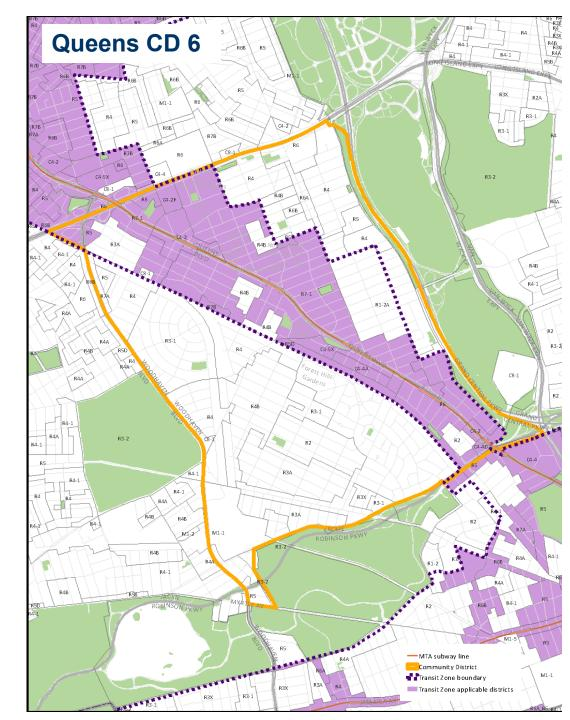
#### **Transit Zone parking changes**

**PURPOSE:** The cost of providing off-street parking can hamper the production of affordable housing. In transit-accessible neighborhoods, low-income households own many fewer cars, and often don't use the parking that has been provided. The proposal eliminates or reduces parking requirements for a range of affordable and senior housing units.

**APPLICABILITY:** Affordable and affordable senior housing in moderate and high density zoning districts where car-ownership is low.

### Transit Zone: Off-street parking requirements

- Portions of Queens CD6 are located in the proposed Transit Zone.
- To encourage senior and affordable housing, parking requirements would be eliminated for new affordable and senior units in the Transit Zone shaded on the map.
- Outside the Transit Zone, parking requirements for new senior and affordable housing will be simplified and in some cases reduced.





#### **Zoning Special Districts**

PURPOSE: Where appropriate, the proposal will modify regulations in special zoning districts to promote the overall goals of the Zoning for Quality and Affordability text amendment. The proposal will not modify regulations that are essential to the character and purpose of the special areas.

**APPLICABILITY: Special Districts** 

#### **Zoning Special Districts**

The **Forest Hills Special District** is intended to support the Austin Street commercial hub and the surrounding area. The district includes special regulations for use, bulk and parking. ZQA proposes the following changes:

- ZR 86-11 and 86-14 updates to the ground floor transparency and use requirements to bring in line with rules Citywide.
- ZR 86-13 corrects use location provisions to bring in line with underlying regulations that allow residential and community facility uses on the same floor
- All other regulations in the special district would be unchanged, including the special heights in C4-4X and C4-4A districts().

ZQA's general changes to the underlying regulations are not modified by the Special District and would be applicable. These include:

- Modifications to the street wall and maximum heights in the R5D district mapped in the Special District
- Provisions for design flexibility applicable in R6+ districts (such as court regulations)
- Provisions for constrained lots applicable in R6+ districts (such as shallow lots regulations)
- Parking requirements for affordable housing and affordable senior housing

