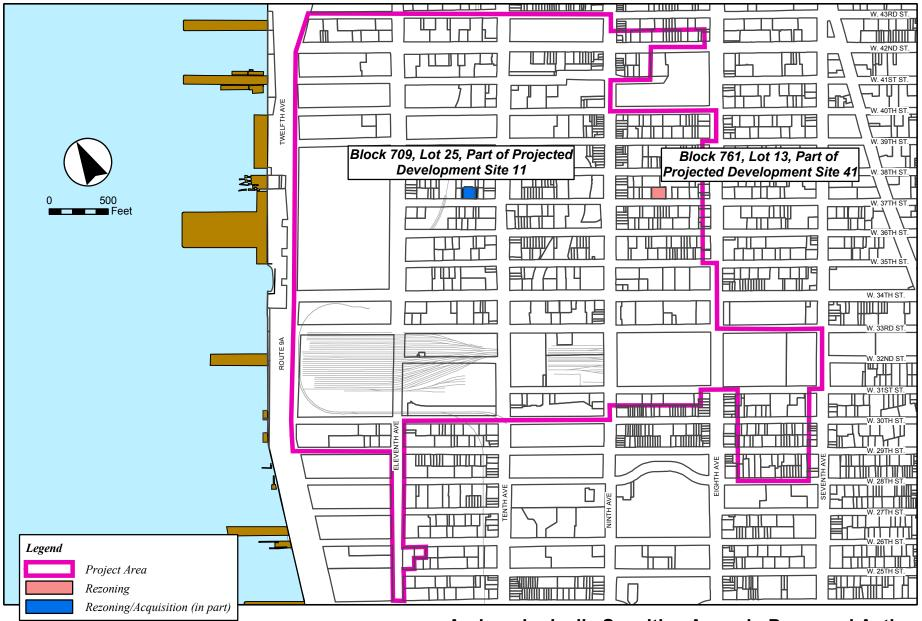


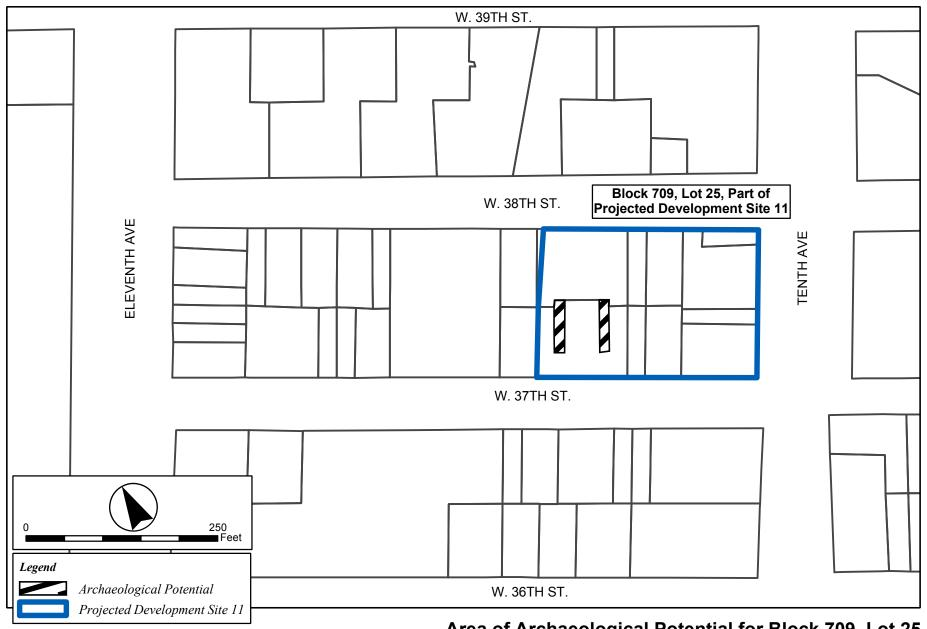
NO. 7 SUBWAY EXTENSION-HUDSON YARDS REZONING AND DEVELOPMENT PROGRAM



Archaeologically Sensitive Areas in Proposed Action Figure 10-2

SOURCE: New York City Department of City Planning

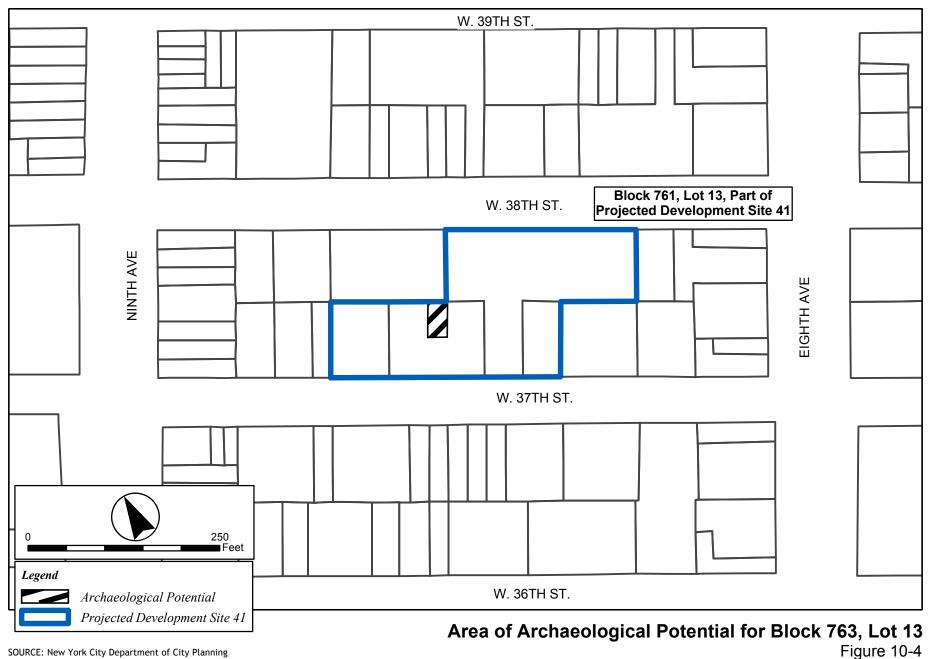
NO. 7 SUBWAY EXTENSION-HUDSON YARDS REZONING AND DEVELOPMENT PROGRAM



Area of Archaeological Potential for Block 709, Lot 25 Figure 10-3

SOURCE: New York City Department of City Planning

NO. 7 SUBWAY EXTENSION-HUDSON YARDS REZONING AND DEVELOPMENT PROGRAM



SOURCE: New York City Department of City Planning

NO. 7 SUBWAY EXTENSION-HUDSON YARDS REZONING AND DEVELOPMENT PROGRAM