

Architectural Resources: North of West 36th Street

NO. 7 SUBWAY EXTENSION-HUDSON YARDS REZONING AND DEVELOPMENT PROGRAM



NO. 7 SUBWAY EXTENSION-HUDSON YARDS REZONING AND DEVELOPMENT PROGRAM




Macy's Seventh Avenue facade, view northeast 2a



Macy's view west from Broadway and West 34th Street 2b



St. Francis Roman Catholic Church Complex, 129-143 **3a** West 31st Street. View north




St. Francis Roman Catholic Church Complex, **3b** 129-143 West 31st Street. View north




New Amsterdam Theater, 214 West 42nd Street. **4** View southwest on West 42nd Street



Candler Building, 220 West 42nd Street. 5 View west on West 42nd Street



St. John the Baptist Roman Catholic Church, 207-215 6a West 30th Street. View northeast



St. John the Baptist Roman Catholic Church, 207-215 **6b** West 30th Street. View north




Penn Station Service Building, 236-248 West 31st Street. View southeast 7



Times Square Hotel. View northeast from Eighth Avenue and West 43rd Street 8



Holy Cross Roman Catholic Church and Rectory, 329-333 West 42nd Street 9a



Holy Cross Roman Catholic Church School, 334 West 43rd Street 9b



McGraw-Hill Building, 330 West 42nd Street. View west on West 42nd Street 10



Commercial building, 300 West 38th Street. View southwest 11



United States General Post Office. View northwest from Eighth Avenue and West 31st Street 12a



United States General Post Office. View northeast from Ninth Avenue and West 31st Street 12b



Former French Hospital, 326-330 West 30th Street. View southwest 13



Film Center Building, 630 Ninth Avenue. **14** View northeast form Ninth Avenue and West 44th Street



State Bank and Trust Company, 681-685 Eighth Avenue. View west 15



Actor's Studio, 432 West 44th Street 16



Morgan General Mail Facility. Ninth Avenue facade, view west **17**



Public School 51, 520 West 45th Street.18View east on West 45th Street



Lincoln Tunnel Entrance (19A). View west 19a



Lincoln Tunnel entrance (19A). View north of wall along West 39th Street 19b



Lincoln Tunnel Ventilation Building (19B), 491 Eleventh Avenue. View west. 19c



1950's Lincoln Tunnel Ventilation Building (19C). View southeast 19d



Lincoln Tunnel North Ventilator (19D). View west on West 39th Street 19e



U.S.S. Intrepid. View northwest on Twelfth Avenue 20



New York Terminal Warehouse Company. Eleventh Avenue facade, view north 23a



New York Terminal Warehouse Company. View west on West 27th Street 23b



Starrett-Lehigh Building. View northeast from West 24th Street and Twelfth Avenue 24a



Starrett-Lehigh Building. Eleventh Avenue facade, view north 24b



B & O Railroad Warehouse. View west from Eleventh Avenue 25



Terminal Hotel. 563-565 West 23rd Street. View east 26



West 29th Street trestle. View west 27a



Rail spur over Tenth Avenue and West 30th Street. View north on Tenth Avenue from West 29th Street 27b



Rail spur platform over Tenth Avenue at West 30th Street. View southwest on West 30th Street 27c



Rail spur along West 30th Street and trestle over West 30th Street. View west 27d



West 30th Street viaduct. View west toward Eleventh Avenue from West 30th Street trestle 27e



Trestle over Eleventh Avenue. View north 27f



West 30th Street viaduct, View west towards Twelfth Avenue 27g



Viaduct along Twelfth Avenue. View north on Twelfth Avenue from West 30th Street 27h



West 33rd Street trestle. View west 27i



Curve in the viaduct as it moves from Twelfth Avenue to parallel West 34th Street **27j** View northwest from West 33rd Street



345-353 Seventh Avenue. View northeast 28



Seventh Avenue Building, 323-335 Seventh Avenue. View southeast 29



Kheel Tower, 311-315 Seventh Avenue. View southeast 30



Shampan 8th Avenue Building, 553-555 Eighth Avenue. View northwest **31**



Former American Union Bank Building, 540-552 Eighth Avenue. **32** View east



Thirty-Six Thirty-Seventh Street Arcade, 520-528 Eighth Avenue. 33 View east



509-519 Eighth Avenue. View southwest 34



Hoover Building, 501-507 Eighth Avenue. View northwest 35



322-326 Eighth Avenue. View east 36



Harding Building, 440-448 Ninth Avenue. View southeast **37**



263-267 West 40th Street. View northwest 38



251-255 West 39th Street. View northeast 39




Former Kermacoe Building, 257-267 West 39th Street. View northwest 40



323-327 West 39th Street. View north 41



Shampan Building, 252-258 West 37th Street. View southeast 42



Garment Wear Arcade, 306 West 37th Street. View southeast **43**



315-325 West 36th Street. View northwest 44



144-154 West 30th Street. View southwest 45



Fur Craft Building, 242-246 West 30th Street. View southwest 46



214-222 West 29th Street. View southwest 47



231-239 West 29th Street. View northeast 48



241-245 West 29th Street. View northeast 49



249-251 West 29th Street. View north 50



Industrial Building, 150-154 West 28th Street. View southwest 51



Fur Towers, 156-160 West 28th Street. View southeast 52




Fur Art Building, 236-240 West 27th Street. View southeast 53

Architectural Resources Garment Industry Resources



Nelson Tower, 446-456 Seventh Avenue. View north 54



Fairmont Building, 239-241 West 30th Street. View north 55

Architectural Resources Garment Industry Resources



Hill Building, 469-475 Tenth Avenue. View west 56



Master Printers Building, 406-416 Tenth Avenue. View southeast 57

Architectural Resources Printing Industry Resources



Zinn Building, 210 Eleventh Avenue. View northeast 58



United Publishers Building. 231-249 West 39th Street. View northwest 59

Architectural Resources Printing Industry Resources



Finck Building, 316-326 West 39th Street. View southwest **60**



344-348 West 38th Street. View south. 61

Architectural Resources Printing Industry Resources



Underhill Building, 438-448 West 37th Street. View southeast 62a



Detail of Underhill Building, 438-448 West 37th Street 62b

Architectural Resources Printing Industry Resources Figure 9-42

NO. 7 SUBWAY EXTENSION-HUDSON YARDS REZONING AND DEVELOPMENT PROGRAM



424 West 33rd Street, View south 63



406-426 West 31st Street. View southwest 64

Architectural Resources Printing Industry Resources Figure 9-43



523-539 Ninth Avenue. View southwest **65**



347-353 West 44th Street. View north 66



446-448 West 44th Street. View south 67



454 West 44th Street. View south 68

Architectural Resources Hell's Kitchen Residential Resources



309 West 43rd Street. View north 69



417-419 West 43rd Street. View northeast **70**

Architectural Resources Hell's Kitchen Residential Resources



435 West 43rd Street. View north 71



Model Tenements, 500, 502, and 506 West 42nd Street. View southwest 72



274 West 40th Street. View southeast 73



408 West 39th Street. View south 74



Former Barbour Dormitory, 330 West 36th Street 75

Architectural Resources Hell's Kitchen Residential Resources



346 West 36th Street. View south 76



367 West 35th Street. View north 77

Architectural Resources Hell's Kitchen Residential Resources



463 west 35th Street. View east from Tenth Avenue **78**



William F. Sloan Memorial YMCA, 360 West 34th Street. View south 79



Webster Apartments, 419 West 34th Street. View northeast 80



Former Second German Baptist Church, 407 West 43rd Street. View north 81



St. Raphael Roman Catholic Church and Rectory, 502-504 West 41st Street. View west 82a



St. Raphael Roman Catholic Church and Rectory, 502-504 West 41st Street. View north from West 40th Street 82b



Christ Church Memorial, 334-344 West 36th Street, View southwest 83a



Christ Church Memorial, 334-344 West 36th Street. View south 83b



West Side Jewish Center, 347 West 34th Street. View north 84



St. Michael's Roman Catholic Church Complex, 414-424 West 34th Street. View south of church and rectory 85a



St. Michael's Roman Catholic Church Complex, 409-429 West 33rd Street. View west of vestry, church, **85b** convent, and school



Glad Tidings Tabernacle, 325-329 West 33rd Street. View north 86



Former New York Public Library West 40th Street Branch, 87 457 West 40th Street. View north



Former Manhattan Opera House, 311 West 34th Street. 88 View northwest



Former Otis Elevator Company, 246-260 Eleventh Avenue. View north 89



Former New York Edison Company, 308-312 West 36th Street 90



343-345 West 39th Street. View north 91



Former Franco-American Baking Company, 509-517 West 38th Street. View north 92



500 West 37th Street. View southwest from Tenth Avenue 93



Former Pinehill Crystal Spring Water Company, 500-504 West 36th Street. View west from Tenth Avenue 94



Former Gledhill Wall Paper Company. 541-545 West 34th Street. View north 95



Cheyenne Diner, 411 Ninth Avenue. View west 96



Former Hess Brothers Confectionery Factory, 502-504 **97** West 30th Street. View southwest



Former Charles P. Rodgers and Co. Building, 517-523 **98** West 29th Street. View north

Architectural Resources Chelsea Industrial Resources




Former W&J Sloane Warehouse, 541-561 West 29th Street. View northeast from Eleventh Avenue 99



550 West 29th Street. View south 100

Architectural Resources Chelsea Industrial Resources Figure 9-65



Former Berlin & Jones Envelope Company, 547-553 **101** West 27th Street. View northeast



241-245 West 26th Street. View north 102

Architectural Resources Chelsea Industrial Resources




537-547 West 26th Street. View north 103



Standard Oil Offices, 551-555 West 25th Street. View north 104

Architectural Resources Chelsea Industrial Resources Figure 9-67

NO. 7 SUBWAY EXTENSION-HUDSON YARDS REZONING AND DEVELOPMENT PROGRAM



Hotel Pennsylvania, 401 Seventh Avenue. View east 105



Former Equitable Life Assurance Company, 383-399 **106** Seventh Avenue. View southeast

Architectural Resources Commercial Resources Near Penn Station Figure 9-68




Former Governor Clinton Hotel, 371-377 Seventh Avenue. 107 View southeast



New Yorker Hotel, 481-497 Eighth Avenue. View west on 34th Street 108

Architectural Resources Commercial Resources Near Penn Station



Pennsylvania Building, 225 West 34th Street. View northeast 109



Former J.C. Penney Building, 330 West 34th Street, View southeast 110

Architectural Resources Commercial Resources Near Penn Station



NO. 7 SUBWAY EXTENSION-HUDSON YARDS REZONING AND DEVELOPMENT PROGRAM



Development Sites South of West 36th Street

Figure 9-72

NO. 7 SUBWAY EXTENSION-HUDSON YARDS REZONING AND DEVELOPMENT PROGRAM



Farley Building (12). Existing view west on 33rd Street **111**



Farley Building (12). Proposed view west on 33rd Street **112**

Architectural Resources Contextual Images Figure 9-73



Hill Building (56). Existing view northwest on Tenth Avenue 113

Hill Building (56). Proposed view northwest on Tenth Avenue 114

Architectural Resources Contextual Images Figure 9-74



Model Tenements (72). Existing view west on 42nd Street **115**



Model Tenements (72). Proposed view west on 42nd Street **116**

Architectural Resources Contextual Images Figure 9-75