East Side Coastal Resiliency Pre-Construction Update CB6 Transportation Committee Meeting Virtual Meeting December 7, 2020



HIGHLIGHTS

- Project Area 2 Overview
- Pedestrian Access
- Bicycle Access
- Communications & Signage



PROJECT AREA OVERVIEW DRAFT FOR ILLUSTRATIVE PURPOSES ONLY SUBJECT TO CHANGE



PROJECT AREA 2 (PA2) Project Area

Notice to Proceed granted November 16, 2020 for Asser Levy Playground & Solar One Area



PA2 PHASED CONSTRUCTION

PA2 CONSTRUCTION CRITERIA

This plan will be reviewed and approved by DDC Construction to ensure the criteria is met:

- Phased access to **minimize park closures**
 - Asser Levy Park in 2020,
 - Stuyvesant Cove Park in 2021 (phased to keep half of the park open to the community)
 - Murphy Brothers Playground in 2022
- Open park areas during construction will have **supported amenities**
- Safe pedestrian access is maintained to open areas during phased construction



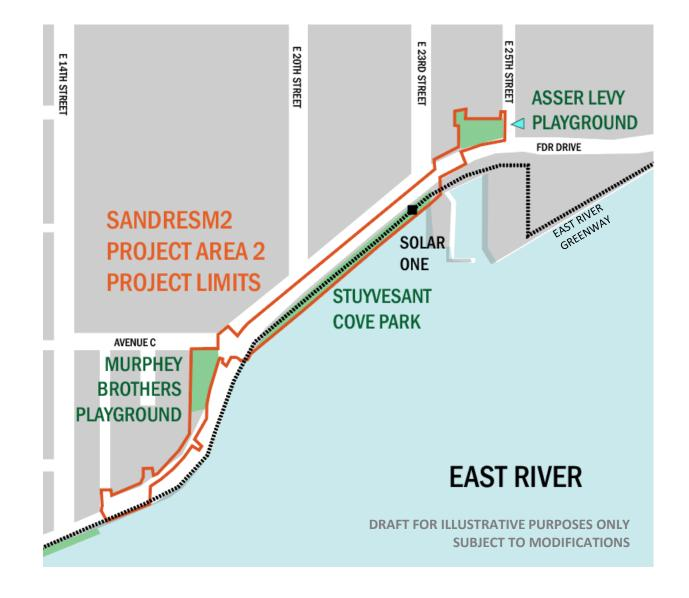
PROJECT AREA 2 (PA2) Estimated Timeline

SUBJECT TO CHANGE



PEDESTRIAN ACCESS

- Asser Levy Handball and Track access on E 25th Street
- Work adjacent to Solar One will not inhibit pedestrian circulation along the waterfront
- Pedestrian circulation along the waterfront will be detoured starting Fall 2021 with the start of work at Stuyvesant Cove Park
- Pedestrian detours will be communicated in advance of closures





BICYCLE ACCESS

- Houston Street detour in place for Project Area 2 when closures are needed
- Detours will be communicated in advance of closures
- Detour subject to change in coordination with DOT
- Detour subject to change once Project Area 1 begins






SIGNAGE

- Standard DOT signage
- Custom East River Bikeway Closure / Detour signage
 - at northbound start of detour
 - at southbound start of detour
 - at Ferry Landing
- Additional pedestrian scale signage as needed
- Detours will be communicated in advance of closures
- Detours subject to modifications

COMMUNICATIONS

- Bulletin: weekly Fridays or Mondays ٠
- Advisory: as needed ٠
- Community Construction Liaison (CCL)
- Website: www.nyc.gov/escr ٠

11/23/20 - 11	/25/20		
PROJECT#: SANDRESM2 BOROUGH: MANHATTAN DATE ISSUED: 11/23/20 The following is an anticipated work schedule for the upcoming week. <u>However, due to unforeseen field and weather conditions</u> , it may become necessary to change some schedule dwork locations, poerations, and dates.			
Date	Work Hours	Location	Operation
11/23/20 - 11/25/20	7:30am - 3:30pm	Asser Levy Playground	Construction mobilization at and adjacent to
			Asser Levy Playground






WEELKY FRIDAYS or MONDAYS

stal

음

ast



NEED MORE INFORMATION?

East Side Coastal Resiliency

The East Side Coastal Resiliency (ESCR) Project is a coastal protection initiative, jointly funded by the City of New York and the federal government, aimed at reducing flood risk due to coastal storms and sea level rise on Manhattan's East Side from East 25th Street to Montgomery Street. The boundaries of this project correspond with the natural "pinch-points" in the 100-year floodplain: areas where the land is higher along the coastline, making it easier to close the system off from water entering from the north and south. The project design integrates flood protection into the community fabric, improving waterfront open spaces and access, rather than walling off the neighborhood. Construction on the East Side Coastal Resiliency project will begin in Fall 2020 and continue through 2025.



NYC Parks

VISIT US AT: www.nyc.gov/escr



Mayor's Office of Resiliency