

CORLEARS HOOK PARK

PROPOSED PARK CONTEXT



CORLEARS HOOK PARK

QUESTIONS FROM THE COMMUNITY

PARK RESOURCES

- Will there be water and electrical hook-ups for the FoCHP?
- How many trees will be impacted?
- · What is the timeline for the Comfort Station and Dog Park upgrade projects?
- What new security measures are being provided?
- What will happen to the flag pole?

INTERCEPTOR GATE HOUSE

- What is the area of impact for constructing the Interceptor Gate House?
- Is the Interceptor Gate House part of Corlears Hook Park?
- Will there be a green roof on the building?
- Will there be storage space for the community?

PARALLEL CONVEYANCE

- What is the extent of trenching for the Parallel Conveyance?
- Will construction impact the sports field, including the existing chain link fence?

DESIGN DIRECTION

- Where are there opportunities to create more usable space in Corlears Hook Park?
- What are the planting and grading restrictions in Corlears Hook Park?
- How can we improve the approach to Corlears Hook Bridge?
- How can we preserve views of the water as you approach East River Park?

FDR VIEW



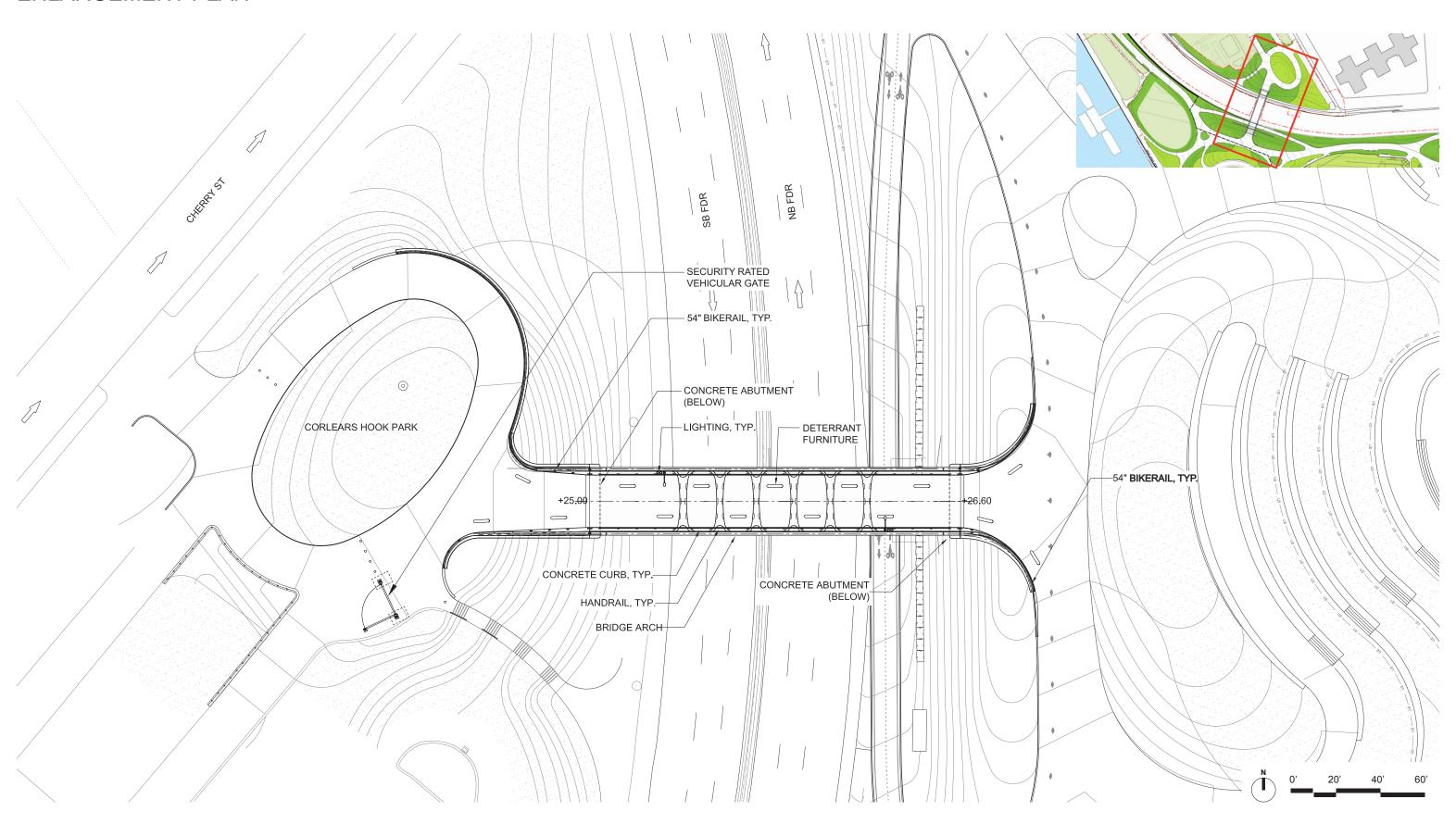
ON-BRIDGE VIEW



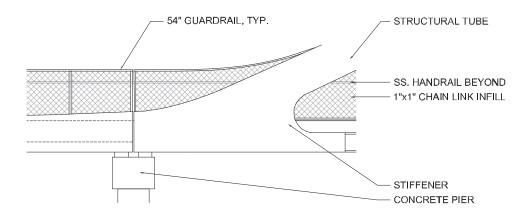
AERIAL RENDERING



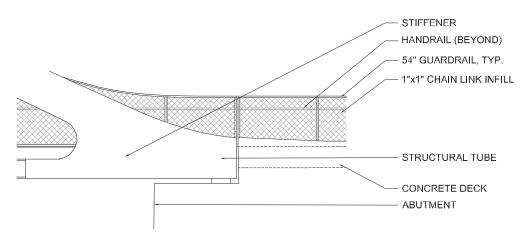
ENLARGEMENT PLAN



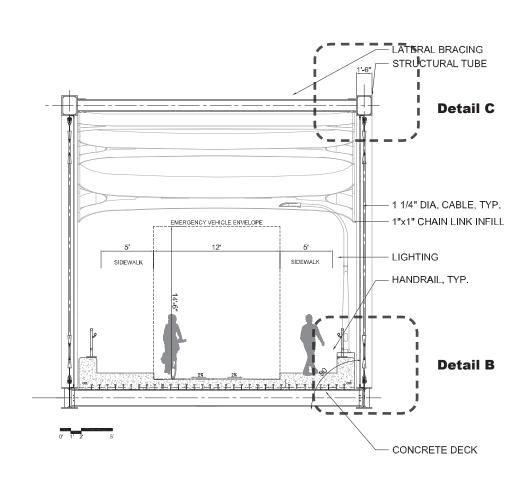
SECTION AND ELEVATION



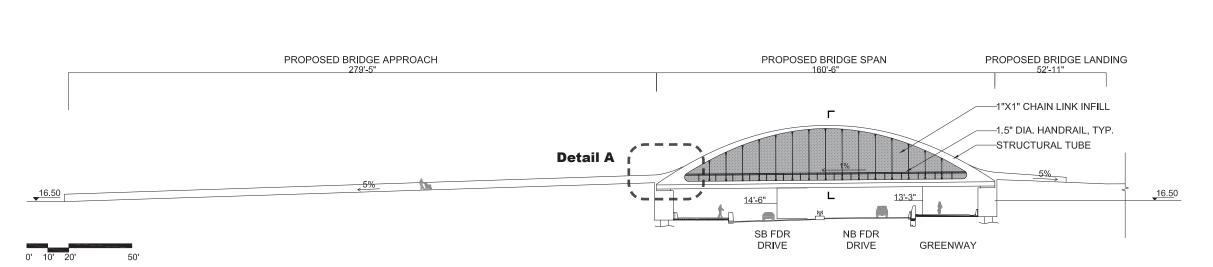
Transition Detail - Bridge to Concrete Pier



Transition Detail - Bridge to Abutment



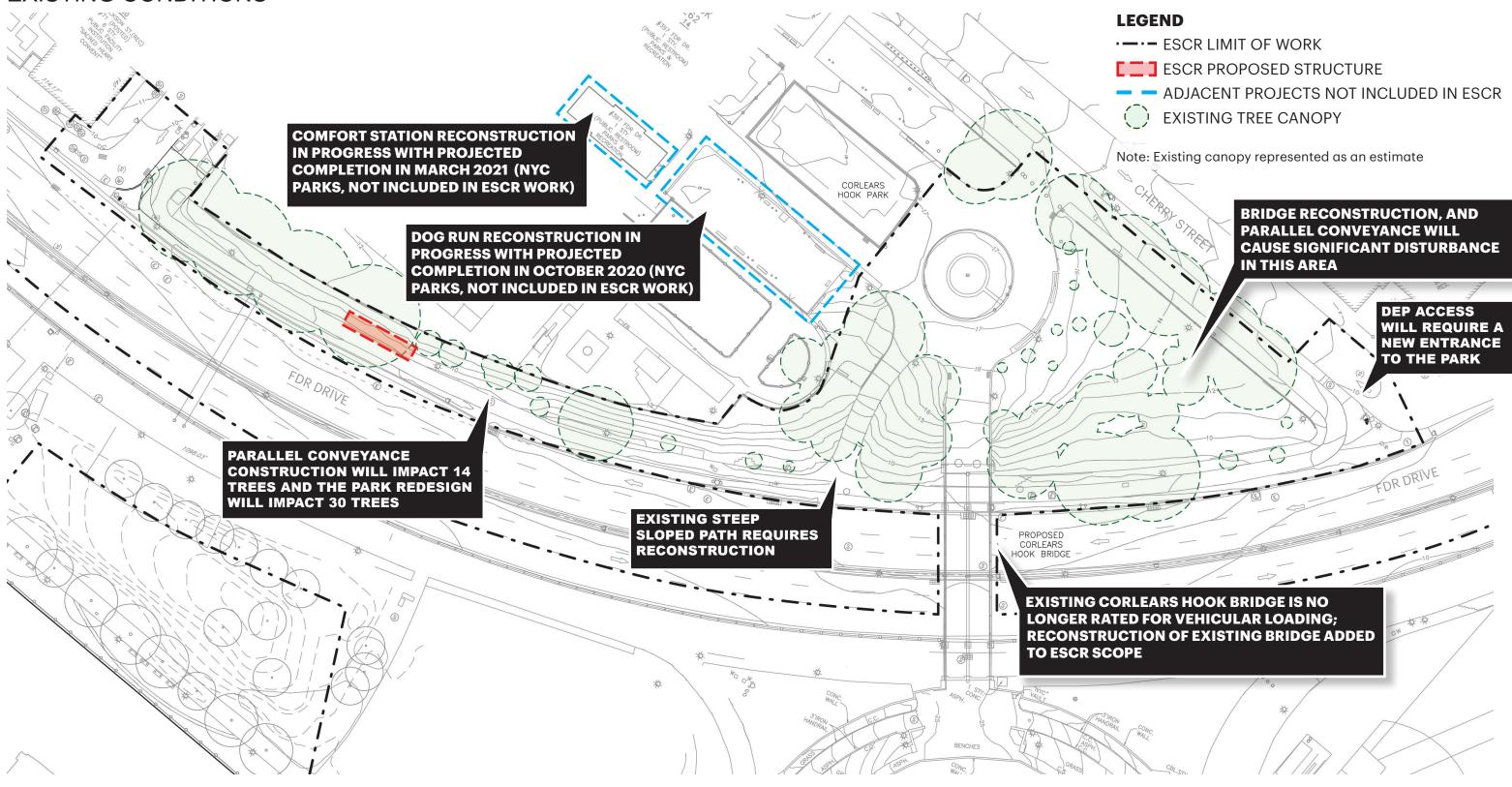
Section Through Bridge Arch



Bridge Elevation

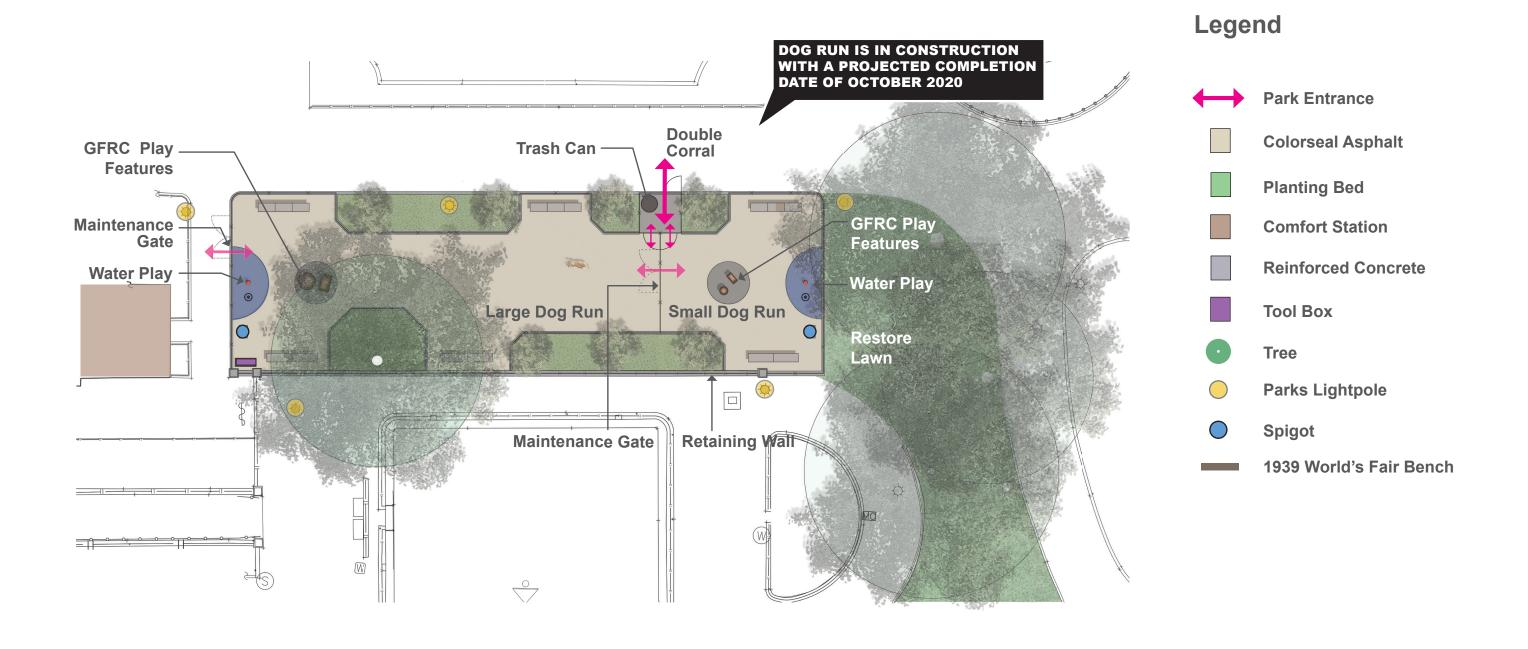
SITE ASSESSMENT

EXISTING CONDITIONS

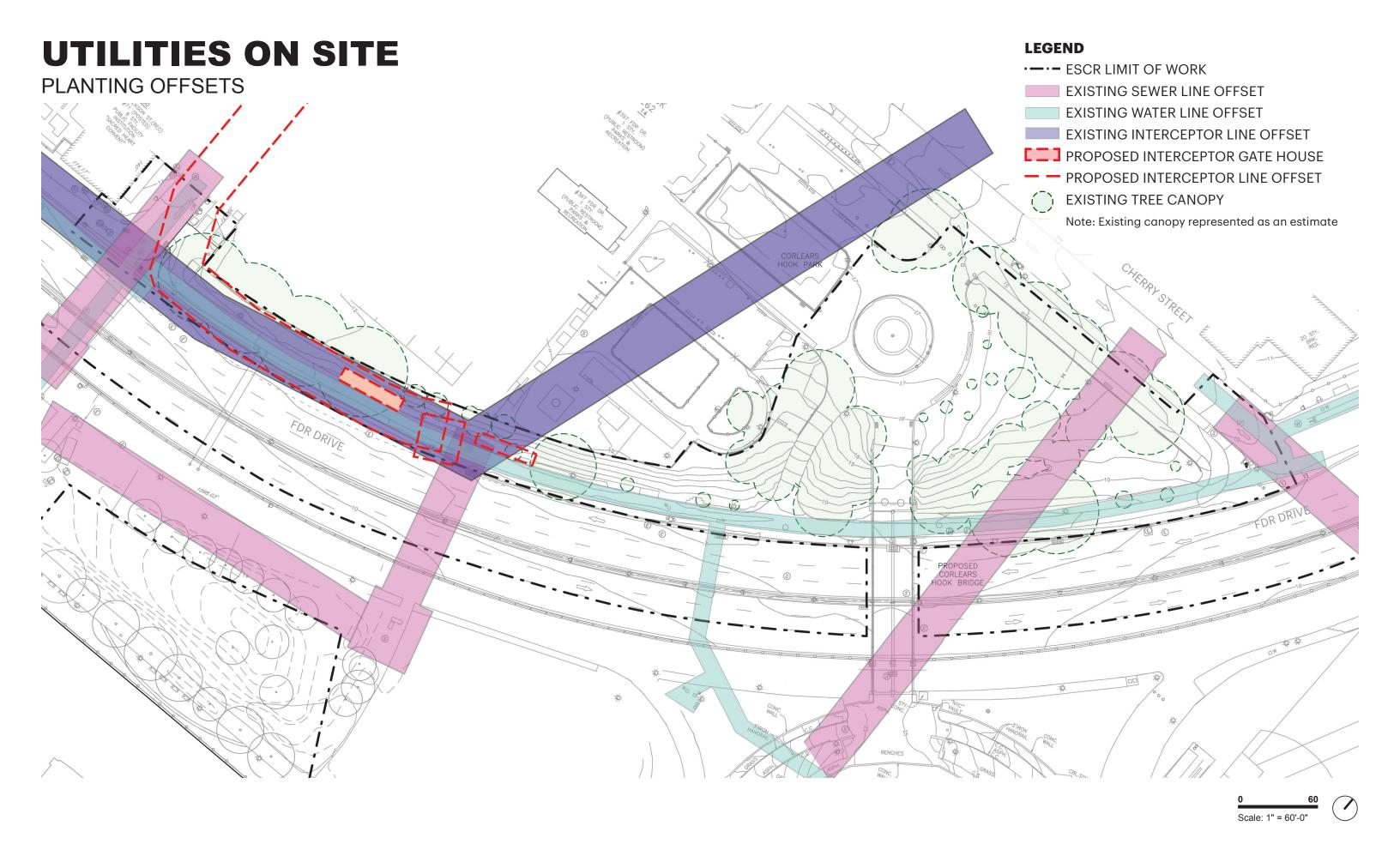


NYC PARKS PROJECTS

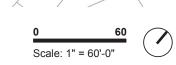
UPGRADES FOR CORLEARS HOOK PARK DOG RUN







EXISTING CONDITION CORLEARS HOOK PARK CIRCULATION LEGEND · —· – ESCR LIMIT OF WORK → PEDESTRIAN CIRCULATION PEDESTRIAN PARK ENTRANCES **EXISTING TREE CANOPY** Note: Existing canopy represented as an estimate CORLEARS HOOK PARK PATH IS FAIRLY WELL USED BY PEDESTRIANS,

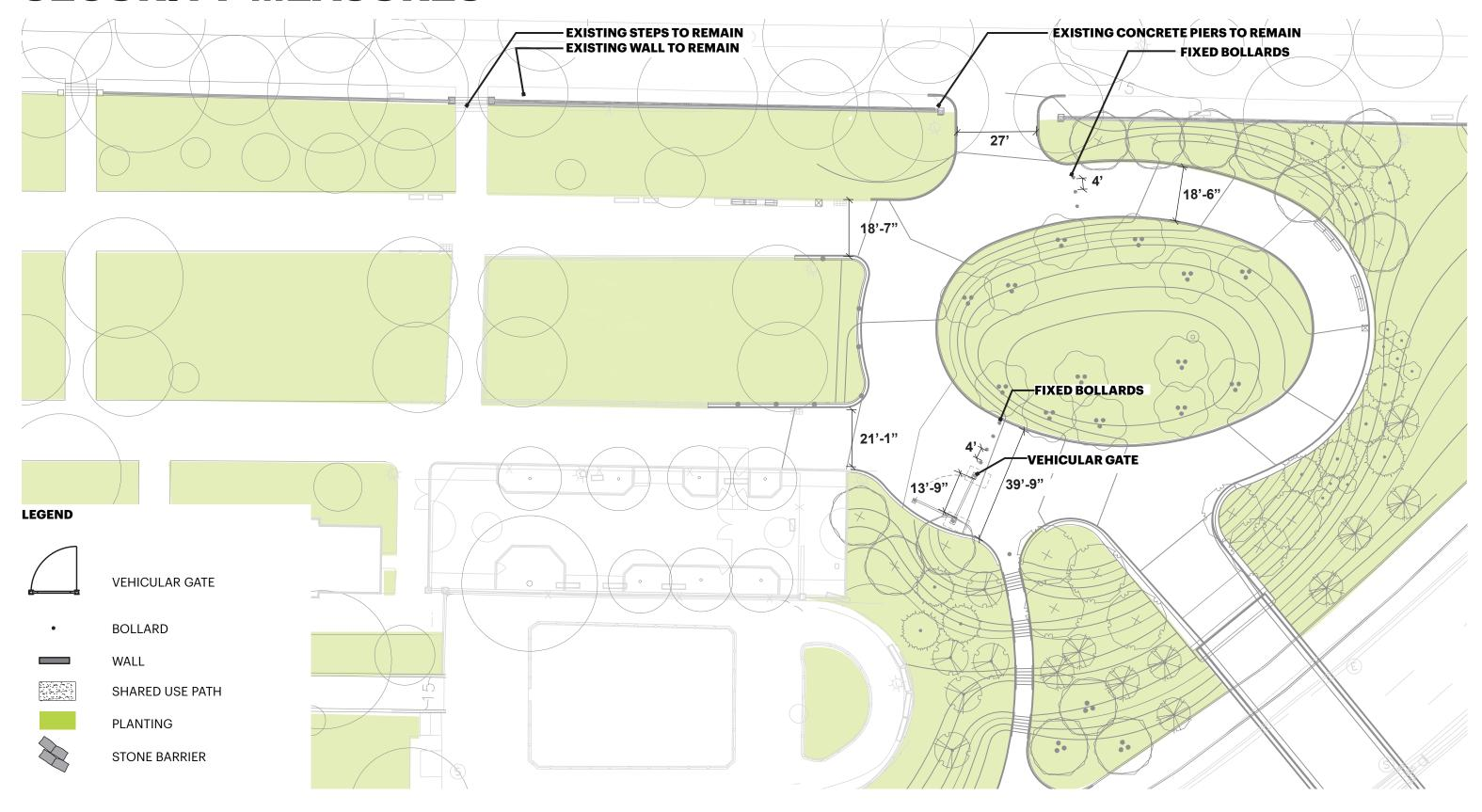


PROPOSED CONDITION


CORLEARS HOOK PARK CIRCULATION LEGEND · —· – ESCR LIMIT OF WORK ACCESSIBLE **PEDESTRIAN** ← ACCESSIBLE PEDESTRIAN CIRCULATION NON-ACCESSIBLE PEDESTRIAN CIRC. VEHICULAR CIRCULATION PEDESTRIAN PARK ENTRANCES VEHICULAR CIRCULATION THROUGH GATE NON-ACCESSIBLE PEDESTRIAN (STEPS) 30+00

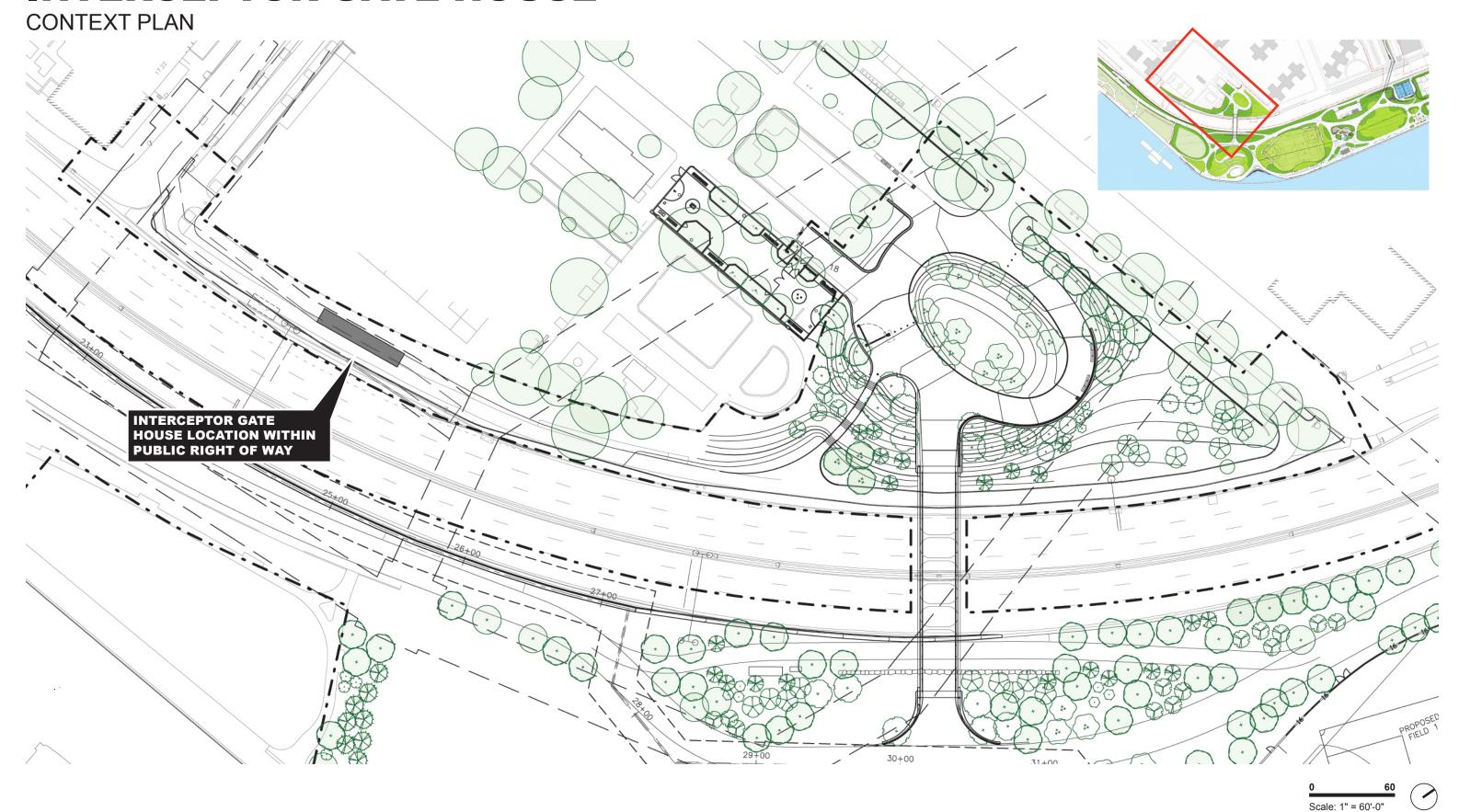
SECURITY MEASURES EXISTING CONCRETE PIERS TO REMAIN **EXISTING STEPS TO REMAIN EXISTING WALL TO REMAIN** FIXED BOLLARDS FIXED BOLLARDS -VEHICULAR GATE **LEGEND FUTURE DOG RUN** VEHICULAR GATE (NOT PART OF ESCR) BOLLARD WALL **EXISTING CONDITION KEY PLAN** SHARED USE PATH PLANTING STONE BARRIER STEPS DIRECTION OF TRAFFIC (ADJACENT STREETS)

SECURITY MEASURES



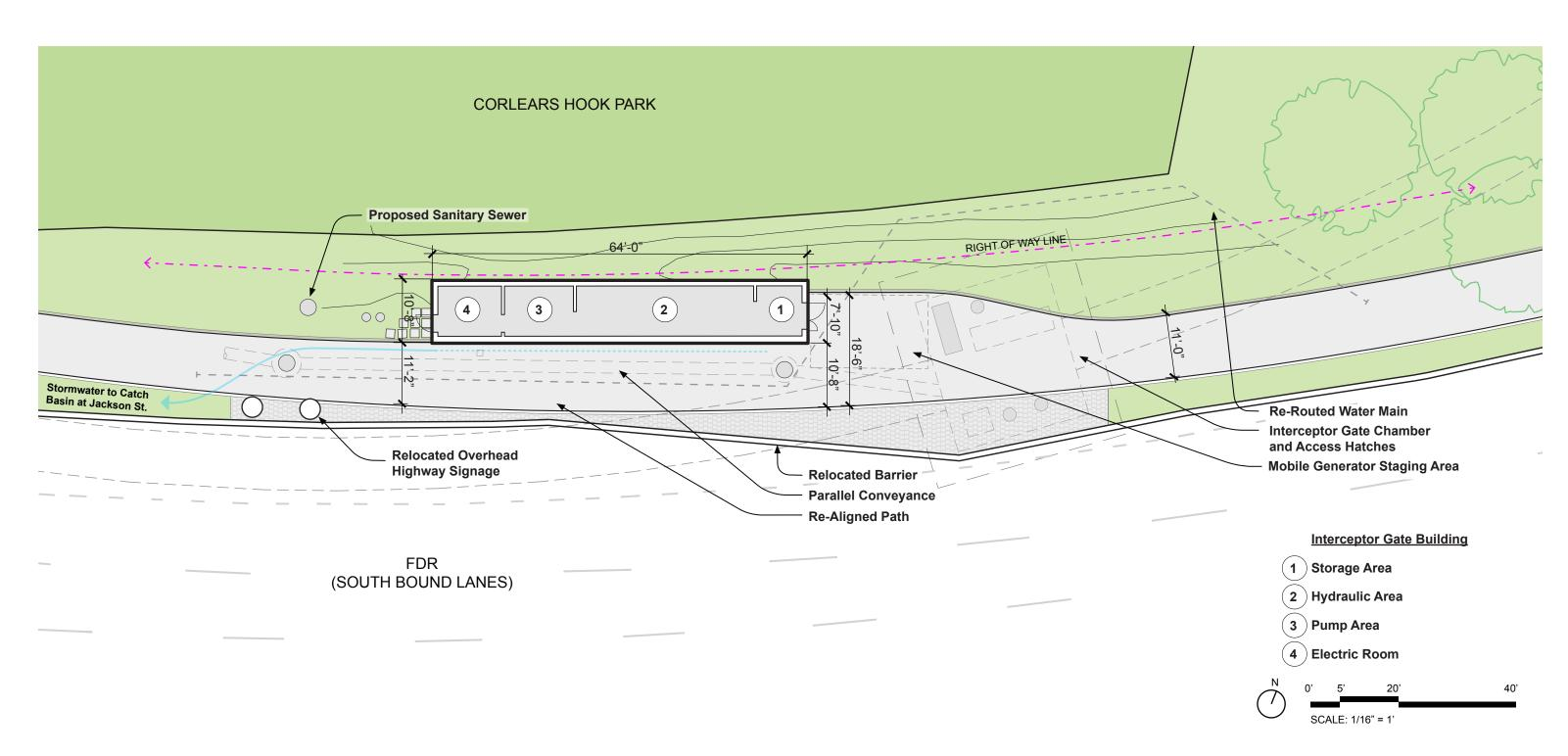
VIEW FROM SOUTHWEST



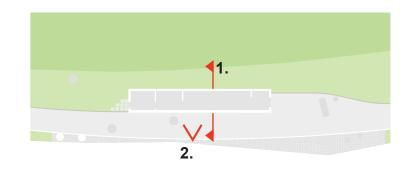


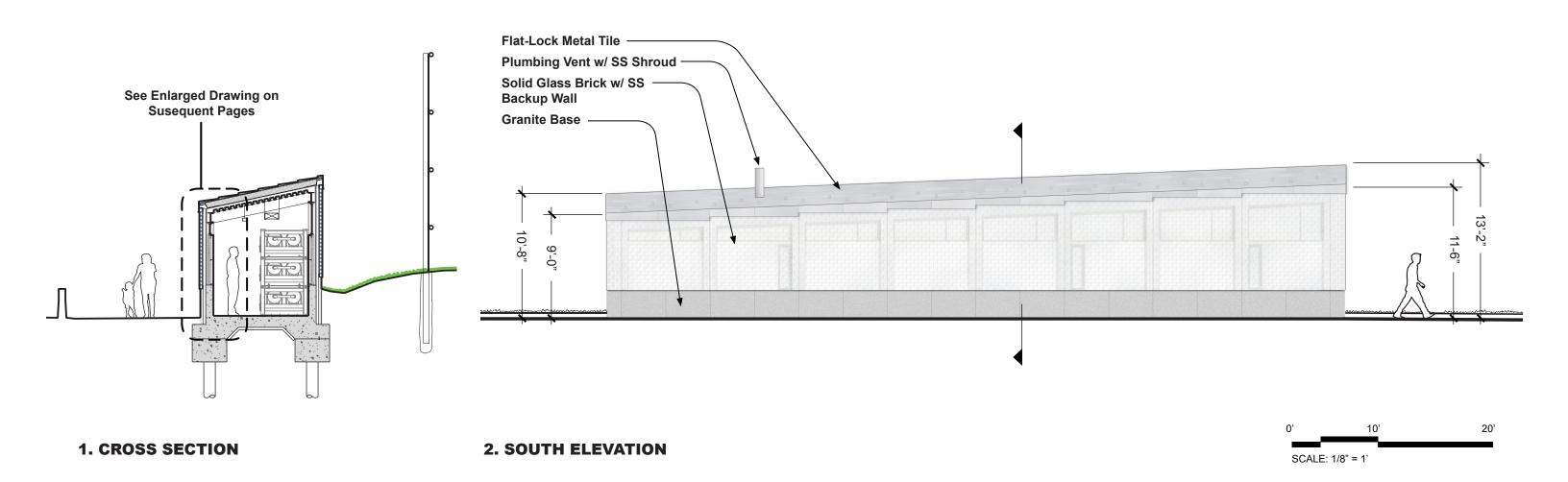
SITE PLAN



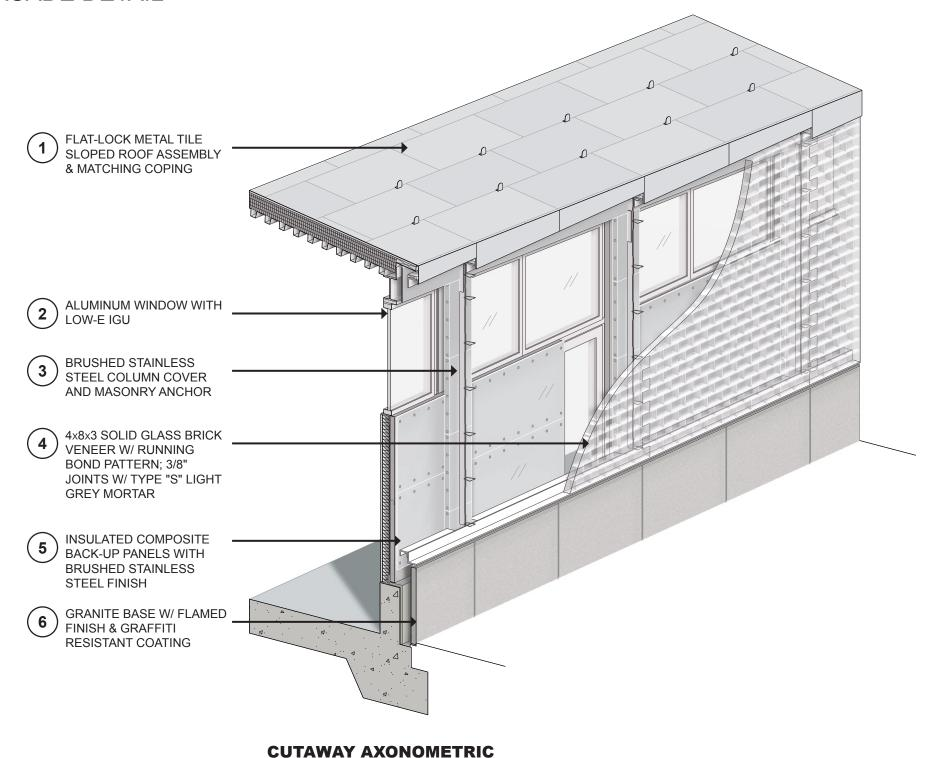


SECTION AND ELEVATION






FACADE DETAIL



(6)

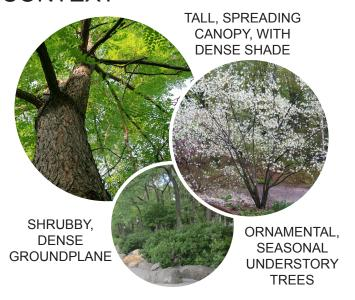
DETAILED RENDERED ELEVATION

AERIAL VIEW




PLANTING STRATEGY

CONTEXT



















- WOODLAND EDGES
- Location: Western urban edge of park.
 Ornamental understory trees, conifers, shrubs, and perennials provide visual interest along paths and slopes while buffering views
- Maintenance: Trees, shrubs, groundcovers



- Location: Open lawns and spectator areas
- Lawn groundplane maintains open sight lines and open circulation
- Maintenance: Trees, lawn



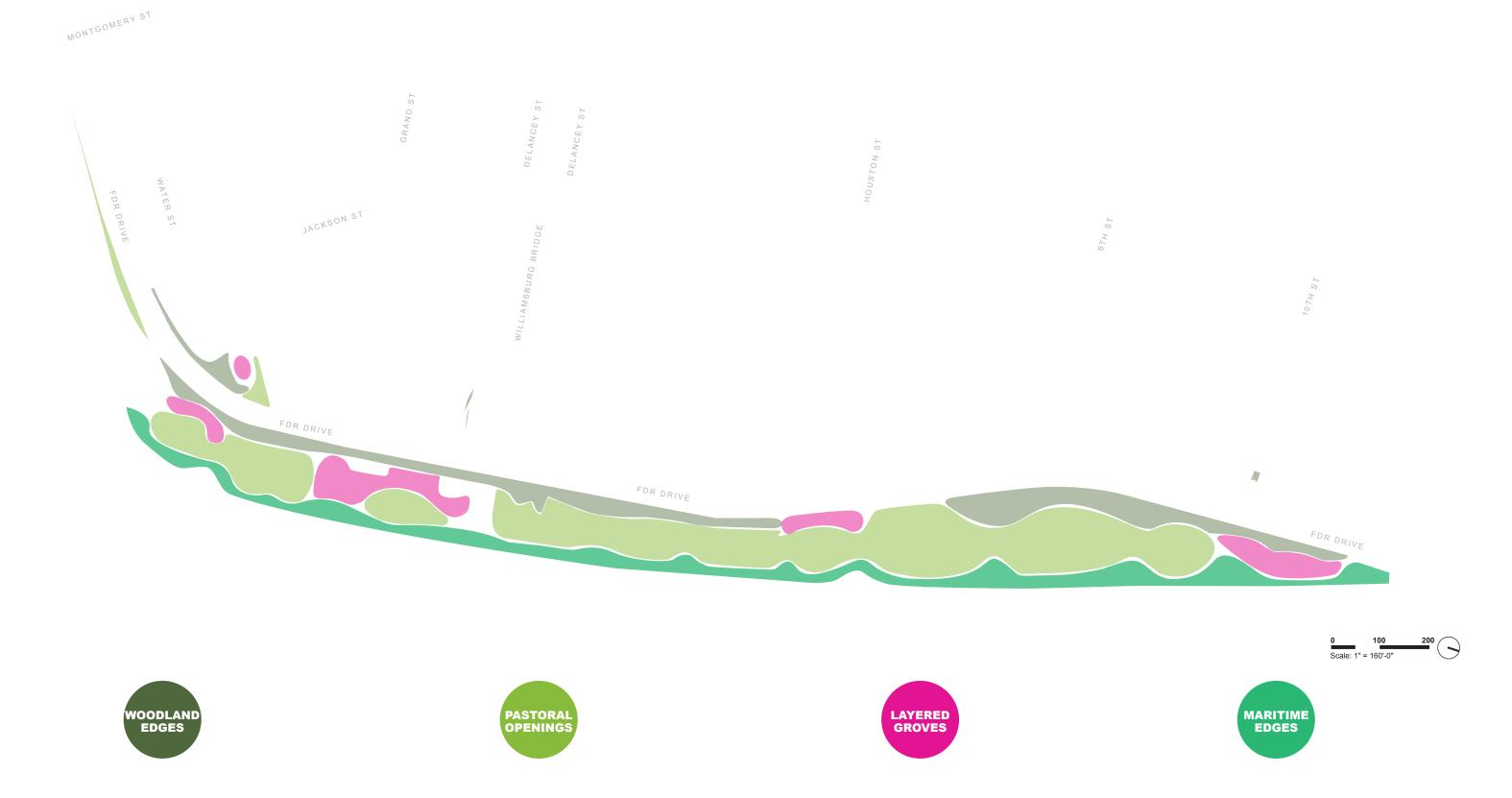
- Location: Clearing edges and special areas
- Ornamental understory trees and a low perennial groundplane maintain veiled, eye-level sight lines
- Maintenance: Trees, garden beds



- Location: Maritime edges of open spaces and esplanade
- Mid and Understory trees, maritime evergreens, shrubs, and grasses provide shade and interest along the river edge
- Maintenance: Trees, shrubs, grasses

PLANTING STRATEGY

CONTEXT





Existing trees to remain

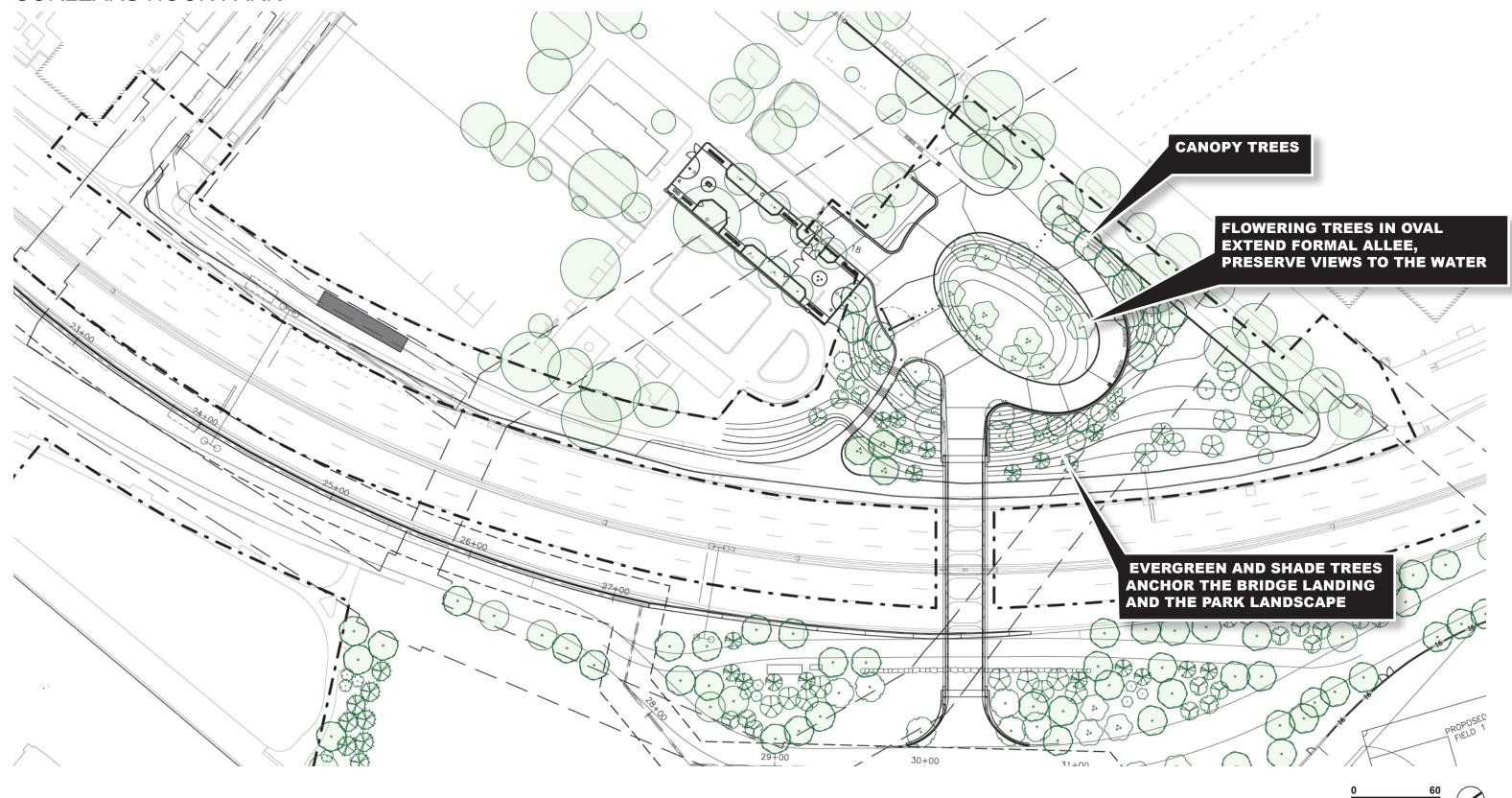
NOTES:

TREE GROWTH WILL VARY BY SPECIES, BUT IN NURSERY SETTINGS A RULE OF THUMB IS THAT TREES WILL OFTEN ADD 1/2" CALIPER PER YEAR WITH 1'-2' OF GROWTH IN THE CANOPY.

THE DESIGN TEAM IS WORKING WITH PARKS PROCUREMENT TO IDENTI-FY WHETHER SOME SPECIES MAY BE ABLE TO BE SOURCED AT LARGER SIZES WITHOUT COMPROMISING TREE HEALTH.

TREE CANOPY

CORLEARS HOOK PARK



CORLEARS HOOK PARK

SITE PLAN

