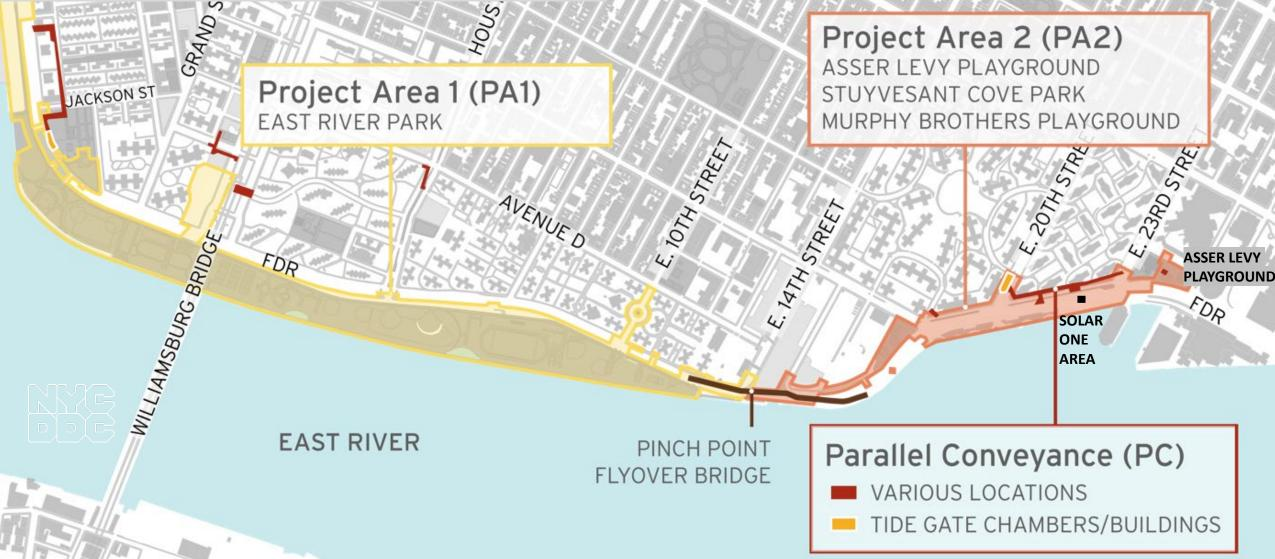
# COMMUNITY ADVISORY GROUP (CAG)

Meeting #33

East Side Coastal Resiliency (ESCR) Project Zoom Conference Call Thursday May 25, 2023 | 4:00 pm

# **Project Area Overview**



COMMUNITY ADVISORY GROUP— East Side Coastal Resiliency Project

#### **ESCR FOCUS AREA TOPICS**



HIRING COMPLIANCE

#### **Hiring Opportunities**

We tabled at a **Job Fair Event** this morning hosted by Henry Street Settlement and partners. GOLES, multiple employers and community orgs. with resources were present. Collaborating with DDC for **next info session event**: DDC led Panel discussion and Job Fair - July 24, 9 AM start. Flyer and more info to come.





- Overview of Contracts
- Project Area 1 Construction Updates
  - PA1 Phasing Review
  - Environmental Monitoring
- Project Area 2 Construction Updates
- Parallel Conveyance Construction Updates

# **Overview of Contracts**

#### Project Area 1 (PA1)

- NTP issued August 2021
- Partial Closures:
  - East River Park south of Stanton St.
  - Greenway closure to E. 10<sup>th</sup> St.
  - Corlears Hook Park & passive lawn
- Delancey St. & Corlears Hook pedestrian bridges under construction. Use Corlears Hook temp. ped bridge
- ongoing ConEd Work
- esplanade removal and deep sewer work in progress. Wick drain install Phase 1 complete.
- floodwall construction activities ongoing
- O&M retaining wall in progress
- E. Houston St. retaining wall in progress

#### Project Area 2 (PA2)

- NTP issued November 2020
- 1,600 ft of floodwall installed
- Asser Levy Playground Open
  - Gate 18 installed
- Stuyvesant Cove Park including Solar One Area under construction
  - Gate **13**, 14, **17** installed
  - site restoration north of E 20<sup>th</sup> St. underway - Greenway open
  - site restoration & flood gate work in progress south of E 20<sup>th</sup> St. – Greenway closed
- Murphy Brothers flood protection construction in progress

#### Parallel Conveyance (PC)

- NTP issued September 2022
- subsurface investigations in progress
- water main replacement in progress
- to begin utility relocation

VISIT PA1 GALLERY: https://www.nyc.gov/site/escr/ project-updates/gallery.page

VISIT PA2 GALLERY:

https://www.nyc.gov/site/escr/ project-updates/gallery.page

# PA1 | 2023 Construction Activities

#### ALL WORK IS SUBJECT TO CHANGE

- Esplanade removal activities along the waterfront. Deep sewer activities and pile install. Floodwall (Combi-wall) installation. Mid-June start for import of fill by barge.
- 2. Delancey Street utility, pile and abutment work.
- 3. Construction for new Corlears Hook bridge.
- 4. Passive lawn partial closure for utility work.
- 5. Utility work near Montgomery Street & South Street. Begin floodwall construction in 2023.
- 6. Montgomery St. Cherry St. Greenway floodwall activities.

- 7. E. Houston Street south retaining wall pile install.
- 8. ConEd work in Shared Use Path E. Houston Street to E. 10th Street Slip Ramps in use.
- 9. E 10<sup>th</sup> Street utility work.
- 10. Ongoing partial FDR lane closures continue at various locations.

Weekly Bulletins & Advisories are issued with construction activities. Saturday work is anticipated for some work operations as indicated.



COMMUNITY ADVISORY GROUP— East Side Coastal Resiliency Project

# PA1 | E. Houston Street Retaining Wall

ALL WORK IS SUBJECT TO CHANGE

#### Demolition and Reconstruction of E. Houston St. Retaining Wall

#### 2023

- MAY: started removal of southern portion of ramp and sidewalk
- JUNE: pile install in southern area

#### 2024

- Q1: build new south retaining wall
- Q3: removal of northern portion of ramp and sidewalk and start pile install

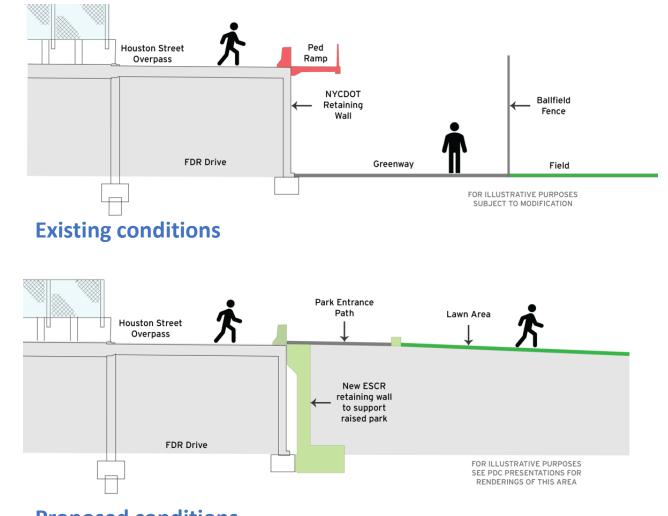
#### 2025

• Q3: build new north retaining wall

#### 2026

• final restoration of E. Houston Street

June 2022 CAG#22 page 18: https://www.nyc.gov/site/escr/project-updates/community-advisory-group.page



#### **Proposed conditions**

## PA1 | What We've Heard

- E. 10<sup>th</sup> Street Construction activities: see CB3 presentation
   <a href="https://www.nyc.gov/site/escr/project-updates/presentations.page">https://www.nyc.gov/site/escr/project-updates/presentations.page</a>
- Pedestrian Signage: Delancey Street pedestrian lane along FDR Service Road is not possible currently due to the existing construction
- CAG Meeting Agenda!



## **PA1 | Construction Approach Update**

# Accomplishments 2022 - 2023

- Averaged 52% Open Space
- Removal of Corlears Hook & Delancey Street Pedestrian Bridges
- Construction of Corlears Hook Temporary Bridge
- 85% of Phase 1 Deep Sewer work completed
- 100% of Phase I and Phase II Stone Column work completed
- Maintained limited public access on Shared Use Path
- Ongoing coordination with Parks on material salvaging
- Maintained Corlears Hook Ferry Access
- Parks/EDC opened Pier 42 Deck



# **Status**

- The ESCR Program is on schedule to finish in 2026.
- The team continues to evaluate the schedule and available work areas to ensure timely completion while maintaining 42% Open Space access to the community.
- The updated phasing approach:
  - Maintains the two-phase approach, however for Phase I, the contractor is working north to south, instead of south to north as originally anticipated
  - This approach prioritizes higher risk and/or long duration operations
  - This prioritization reduces the likelihood of schedule slip
  - Opening dates for Phase I shift slightly, however the phasing realigns in Summer of 2024.



# **ESCR Work Prioritization & Acceleration**

\* October 2021, Preliminary Phasing was a guide to the approach. As work is progressing, there are opportunities to accelerate long duration operations to ensure timely construction completion.

#### 1. PHASE I - WORK NORTH TO SOUTH - IN PROGRESS | Prioritization

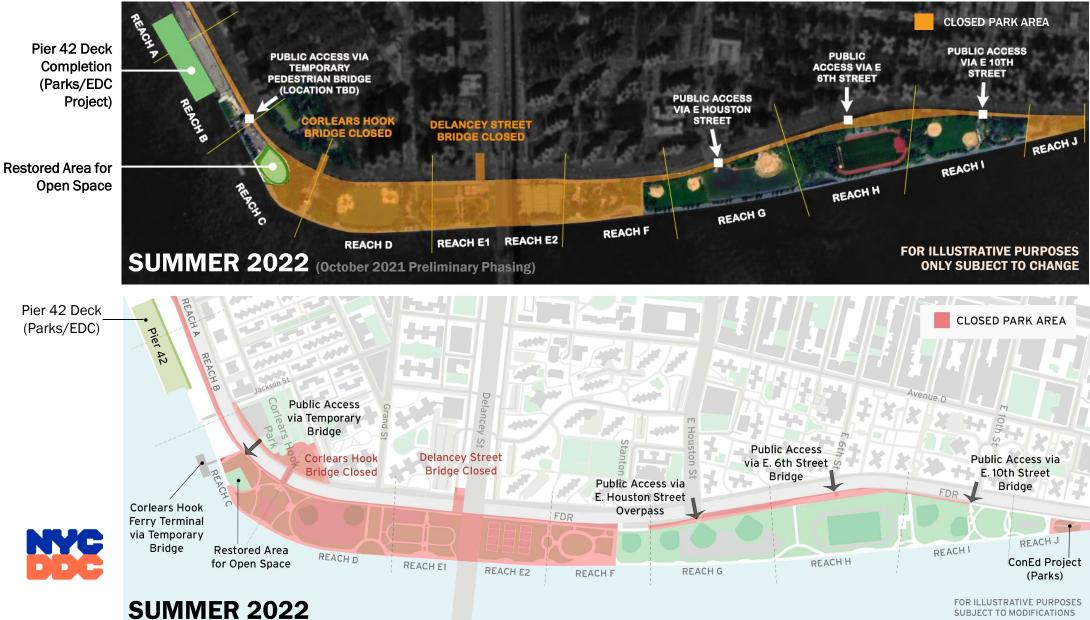
- a) <u>Why</u>: To complete deep sewer utility work for fill operations to begin period of fill settlement is unknown.
- b) <u>How</u>: Prioritizing Phase I northern work operations.
- c) <u>Result</u>: To complete work operations in parallel instead of linearly by completing southern work operations while fill to the north is settling.

#### 2. PHASE II BALLFIELD #3 STONE COLUMN INSTALLATION & SEWER BYPASS - COMPLETED | Acceleration

- a) <u>Why</u>: To complete Phase I utility operations to not delay park openings. Complete stone column work for Phase I & Phase II.
- b) <u>How</u>: Temporary closure of Phase II Ballfield #3 to accelerate operations.
- c) <u>Result</u>: Minimized impact of Phase II work on Phase I.

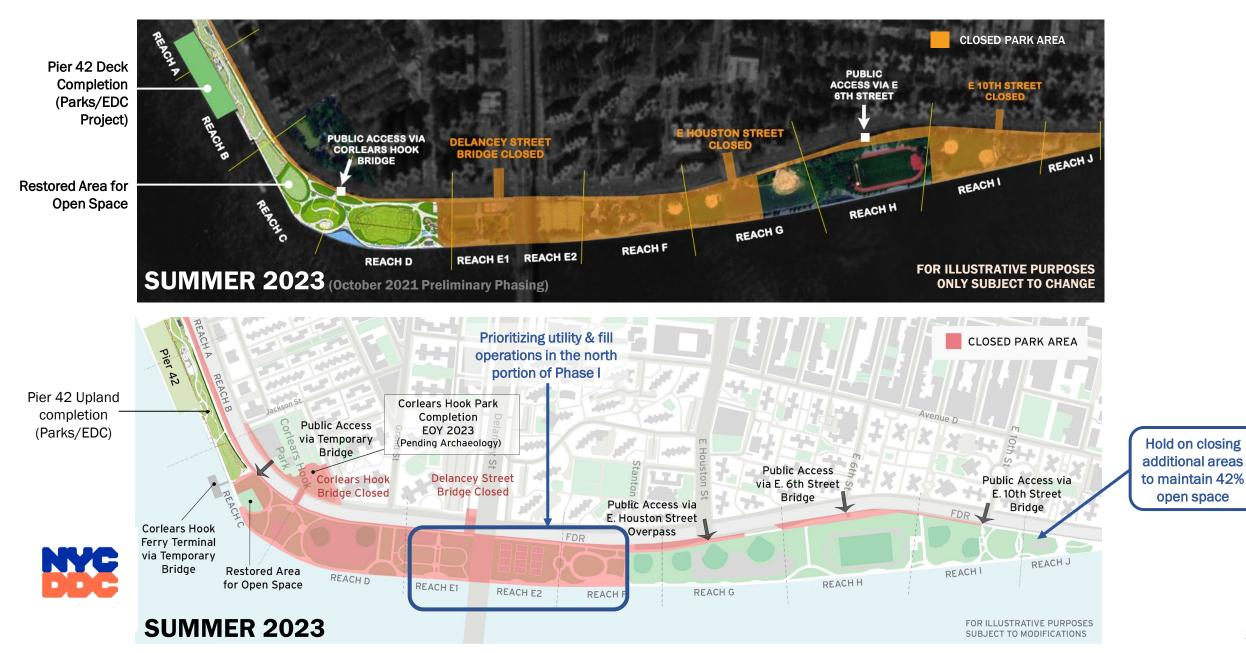


### **Summer 2022**



SUBJECT TO MODIFICATIONS

#### **Summer 2023**



open space

#### **Early Summer 2024**

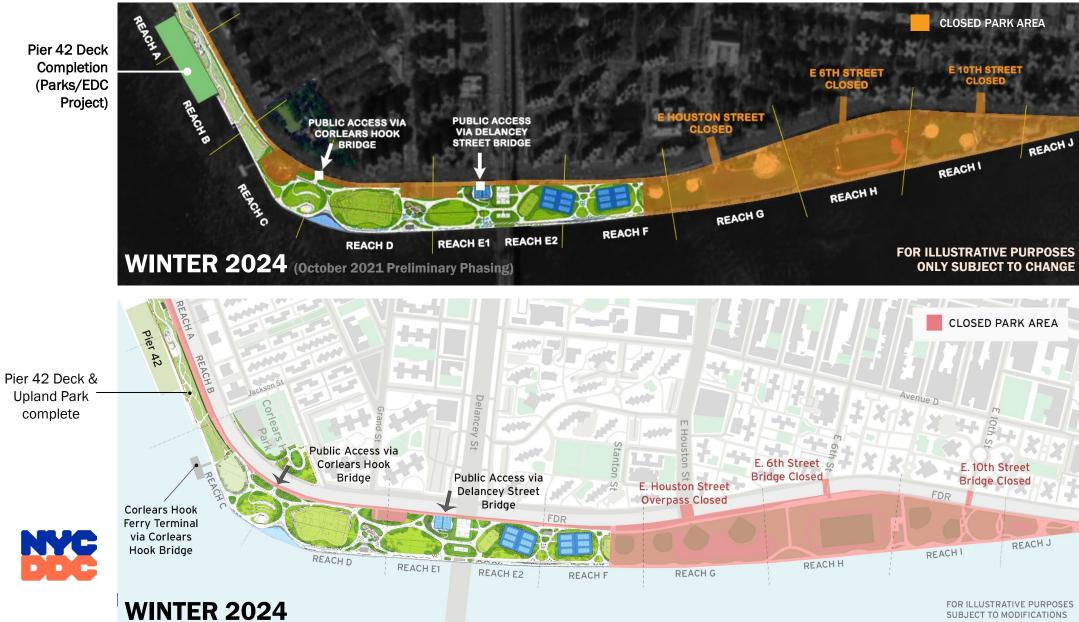




SUBJECT TO MODIFICATIONS

#### **Winter 2024**

Pier 42 Deck Completion (Parks/EDC



#### **Summer 2025**

Pier 42 Deck Completion (Parks/EDC



#### **Summer 2026**

Pier 42 Deck Completion (Parks/EDC



19

SUBJECT TO MODIFICATIONS

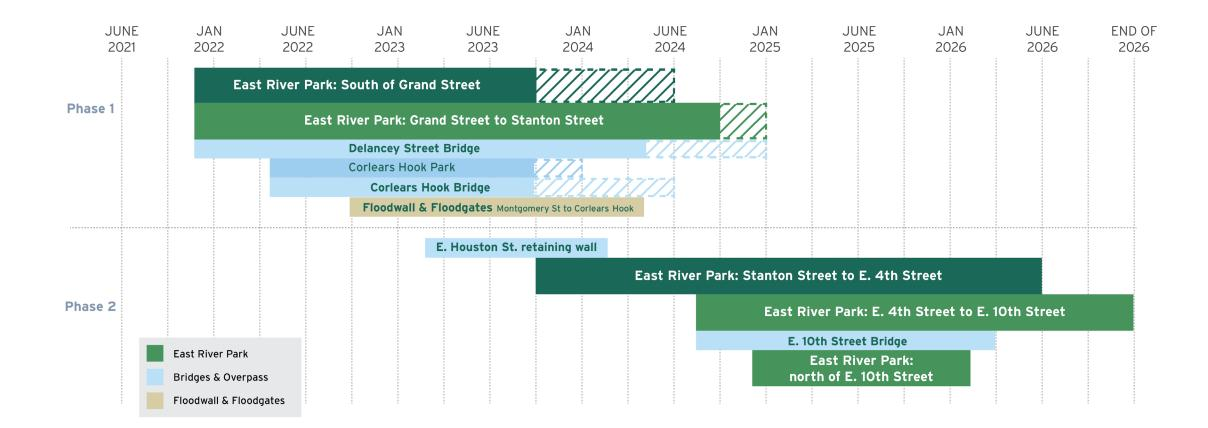
## Late 2026 | Project Completion





COMMUNITY ADVISORY GROUP— East Side Coastal Resiliency Project

### PA1 | Updated Schedule





# **PA2 | Construction Progress**

See 5/22/2023 CB6 Meeting Presentation: https://www.nyc.gov/site/escr/project-updates/presentations.page

# **PA2 | Construction Progress**

#### ALL WORK IS SUBJECT TO CHANGE

#### Asser Levy Playground 1.

- opened to public
- floodwall and floodgate #18 installed

#### E 23<sup>rd</sup> St. Intersection: 2.

- floodwall, curb and sidewalk construction ongoing •
- Gate 17 installed •
- Stuyvesant Cove Park north of E 20<sup>th</sup> St.: 3.
  - Greenway open
  - landscape iron rail fabrication in process
  - Gate 13 installed •
  - scheduled to reopen May 26, 2023









# **PA2 | Construction Progress**

ALL WORK IS SUBJECT TO CHANGE

#### 1. Stuyvesant Cove Park south of E 20 St:

- ongoing floodwall construction
- ongoing Greenway construction
- ferry access will remain open
- scheduled to reopen June 2023
- 2. E 18<sup>th</sup> Street & SB FDR entrance ramp:
  - Floodwall construction ongoing
- 3. Murphy Brothers Playground
  - floodwall construction and pile installation
- 4. E 15th Street between Ave C and FDR Dr.

#### within Con Edison

- sewer replacement & test pits
- 5. Southbound shoulder of E 16th Street
  - Sewer work continues





#### Stuyvesant Cove Park

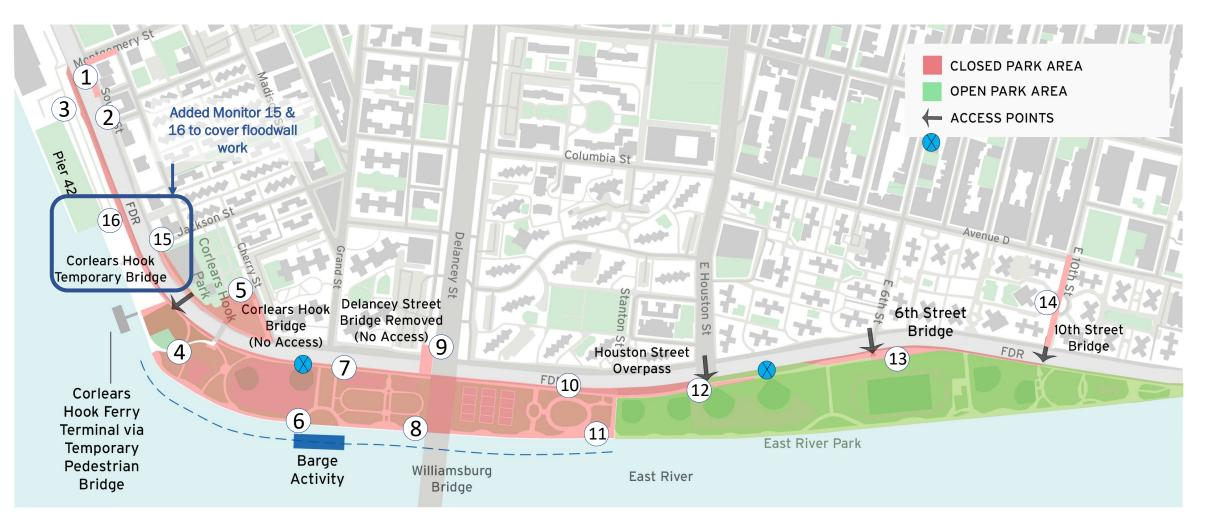
- Area #1 scheduled to reopen Friday May 26, 2023
- Area #2 scheduled to reopen June 2023 – without plantings. Plantings will be completed Fall 2023.
- Greenway connecting to East River Park anticipated to reopen in June 2023

# **PA2 | Construction Progress**





## **PA1 AQM | Monitoring Locations**

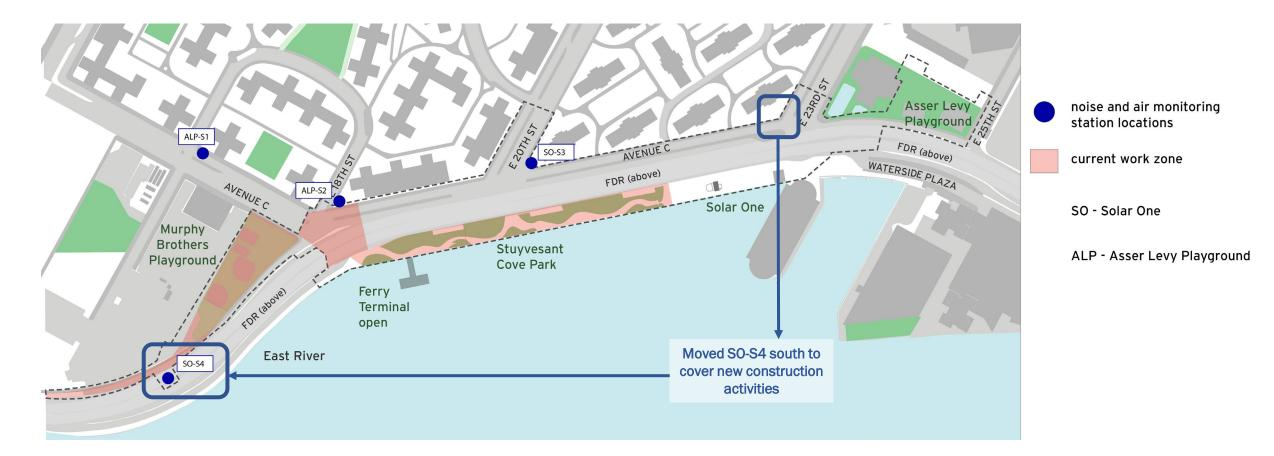


### PA1 AQM | April 2023 Update

The PM daily value (24-hour TWA) did not surpass the PEL for this month. El valor diario de PM (promedio ponderado de tiempo de 24 horas) no superó el límite de exposición permisible (PEL) para este mes. 这个月的颗粒物日值(24小时加权平均值)没有超过允许的暴露标准。 PM = Particulate Matter / Materia Particular / 颗粒物

Location <i>Lubicacion</i> 位置	PM Size PM Tamano <i>颗粒物尺寸</i>	Date / Fecha / 日期 BOLD = net exceedances 加粗 = 净超标 ATREVIDO = superaciones netas	<b>Alert Duration</b> (minutes) Duracion de Aviso (minutos) 预警持续时间(分钟)	Cause <i>Causa</i> 原因	Mitigation <i>Mitigacion</i> 减缓措施
Montgomery Street to Jackson Street (AQM-GS, AQM-1, AQM-6, AQM-CHR, AQM-CH)	PM 2.5	4/13, 4/27 4/12, 4/16, 4/21, 4/25, 4/26, 4/27 4/17, 4/20 4/21	8 - 28 14 - 28 31 - 77 30	<ul> <li>On-site construction activities</li> <li>On-site vehicle traffic</li> <li>Off-site construction activities</li> <li>Off-site vehicle traffic</li> </ul>	Dust suppression techniques applied
	PM 10	4/10 4/13 4/12, <b>4/16</b> , <b>4/18</b> , <b>4/25</b> , <b>4/26</b> , <b>4/27</b> 4/17, <b>4/20</b> <b>4/21</b>	16 8 15 – 30 32 and 81 32	<ul> <li>Anomalous reading</li> <li>On-site construction activities</li> <li>Construction vehicle traffic</li> <li>Off-site construction activities</li> <li>Off-site vehicle traffic</li> </ul>	<ul> <li>None Dust suppression techniques applied</li> </ul>
Jackson Street to Williamsburg Bridge (AQM-2, AQM-3, AQM-5, AQM-AT, AQM-FB, AQM- WB)	PM 2.5	4/2 4/17, 4/27, <b>4/28</b>	16 15 - 33	<ul><li>Anomalous reading</li><li>Construction activities</li></ul>	<ul><li>None</li><li>Dust suppression techniques applied</li></ul>
	PM 10	4/2 4/17	16 15	<ul><li>Anomalous reading</li><li>Construction activities</li></ul>	<ul><li>None</li><li>Dust suppression techniques applied</li></ul>
Williamsburg Bridge to Northern Project Limit (AQM-4, AQM-WBN)	PM 2.5	4/6, 4/21, <b>4/25</b> , <b>4/28</b>	12 - 20	Construction activities and vehicle traffic	Dust suppression techniques applied
	PM 10	4/6, <b>4/12</b> , <b>4/25</b>	17 - 22	Construction activities and vehicle traffic	Dust suppression techniques applied
ConEd Utility Work/East River Park (AQM-HS, AQM-TH)	PM 2.5	4/12	18	Construction vehicle traffic	Dust suppression techniques applied
	PM 10	None	None	None	None
E 10 <sup>th</sup> Street (AQM-10S)	PM 2.5	None	None	None	None
	PM 10	None	None	None	None

## **PA2 AQM | Monitoring Locations**



# PA2 AQM | April 2023 Update

The PM daily value (24-hour TWA) did not surpass the PEL for this month. El valor diario de PM (promedio ponderado de tiempo de 24 horas) no superó el límite de exposición permisible (PEL) para este mes. 这个月的颗粒物日值(24小时加权平均值)没有超过允许的暴露标准。

PM = Particulate Matter / Materia Particular / 颗粒物

Location <i>Lubicacion</i> 位置	PM Size <i>PM Tamano PM 尺寸</i>	<b>Date / Fecha / 日期</b> BOLD = net exceedances 加粗 = 净超 标 ATREVIDO = superaciones netas	<b>Alert Duration</b> (minutes) Duracion de Aviso (minutos) 预警持续时间(分钟)	Cause <i>Causa</i> 原因	Mitigation <i>Mitigacion 减缓措施</i>
Solar One (SO-S3)	PM 2.5	None	None	None	None
	PM 10	None	None	None	None
Murphy Brothers Playground (monitor name: Asser Levy Park) (ALP-S1, ALP-S2, SO-S4)	PM 2.5	4/5, 4/16 4/11, 4/14, 4/18, 4/22, 4/27, 4/28 4/25 4/6	6 – All Day* 5 – 80 15 All Day*	Non-construction activities Construction activities Off-site vehicle traffic Undetermined	None Dust suppression techniques applied None None
	PM 10	4/11, 4/18, 4/22, 4/27, 4/28	5 - 15	Construction activities	Dust suppression techniques applied

\* = Assumed 3<sup>rd</sup> Party Source



### **PC | Construction Progress**

# **PC | Construction Progress**

#### ALL WORK IS SUBJECT TO CHANGE

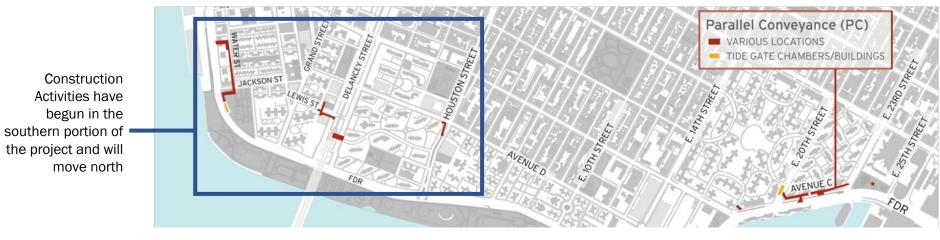
- Location 1 Jackson St. & Water St.
  - Water main replacement in progress on Water Street
  - To begin utility relocation
- Location 2 Lewis St. & Delancey St.
  - Test pit operations
- Location 3 Baruch Dr. & Delancey St.
  - Test pit operations
- Location 4 Houston & Avenue D
  - Test pit operations
- Location 5 Avenue C, E20th to E23rd
  - Project area survey



COMMUNITY ADVISORY GROUP— East Side Coastal Resiliency Project

### **PC | Typical Construction Sequencing**

ALL WORK IS SUBJECT TO CHANGE



#### LOCATIONS WITHOUT TIDE GATE CHAMBER BUILDINGS

- A. Mobilization & Protection
- B. Test Pits and Site Survey
- C. Utility relocation and upgrades
- D. Install parallel conveyance sewer lines
- E. Final restoration

#### LOCATIONS WITH INTERCEPTOR GATE CHAMBER BUILDINGS

- A. Mobilization & Protection
- B. Test Pits and Site Survey
- C. Utility relocation and upgrades
- D. Excavation for Interceptor Gate Chambers
- E. Install parallel conveyance sewer lines
- F. Final restoration

#### COMMUNITY ADVISORY GROUP— East Side Coastal Resiliency Project

