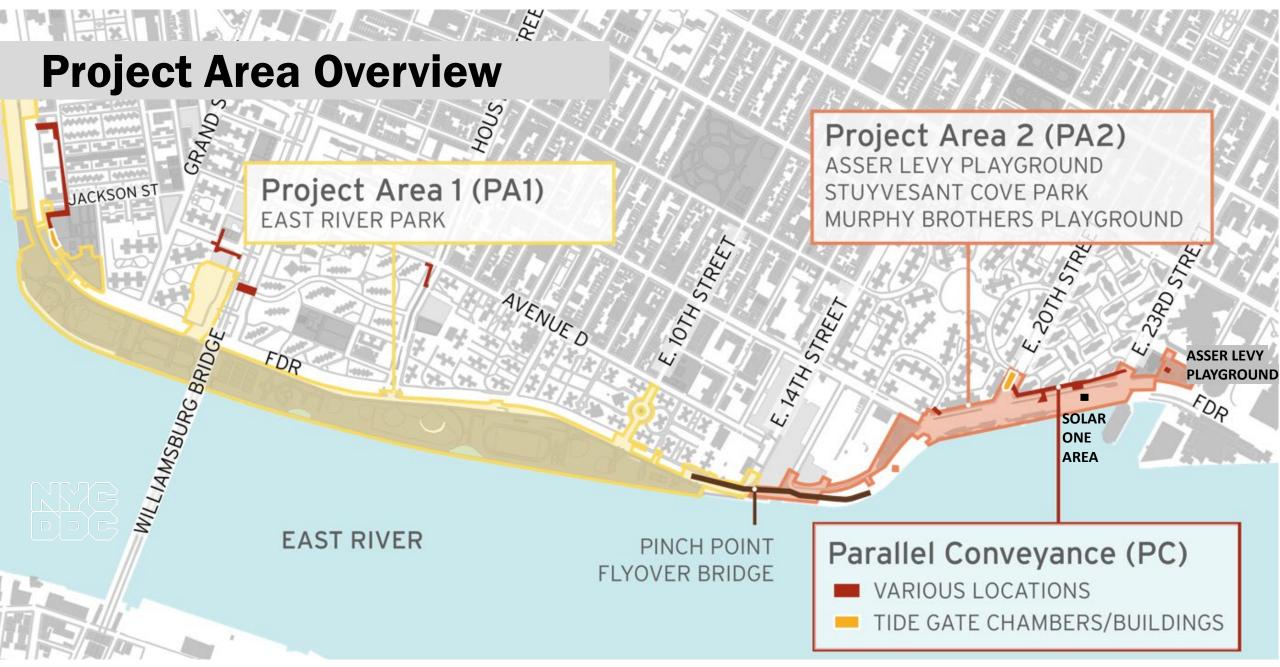
COMMUNITY ADVISORY GROUP (CAG)

Meeting #37



ESCR FOCUS AREA TOPICS





SAVE THE DATE - NOVEMBER 2023

The ESCR Fall Quarterly Info Session will likely be an in-person event coorganized with Good Old Lower East Side (GOLES) featuring local organizations which may include SBS/Workforce1, LESEN/Henry Street Settlement, NYCHA REES, the Girls Club and other local organizations. Planning of this event is still underway, so we will provide more information into the fall as these and other organizations confirm their participation.



- Overview of Contracts
- Project Area 1 Construction Updates
- Project Area 2 Construction Updates
- Environmental Monitoring
- Parallel Conveyance Construction Updates

Overview of Contracts

Project Area 1 (PA1)

- NTP issued August 2021
- Partial Closures:
 - East River Park south of Stanton St.
 - Greenway closure to E. 10th St.
 - Corlears Hook Park & passive lawn
- Delancey St. & Corlears Hook pedestrian bridges under construction. Use Corlears Hook temp. ped bridge
- ongoing ConEd Work
- esplanade removal and utility work in progress.
- floodwall & esplanade construction activities ongoing
- E. Houston St. retaining wall work
- Fill operation via barge

Project Area 2 (PA2)

- NTP issued November 2020
- over 2,400 ft of floodwall installed
- Asser Levy Playground Open
 - Gate 18 installed
- Stuyvesant Cove Park including Solar
 One Area under construction
 - Gates 9, 10, 11, 12, 13, 14, 15, 16, 17
 installed
 - North of E 20th St. Open Greenway open
 - site restoration & flood gate work in progress south of E 20th St. – Greenway closed
- Murphy Brothers under construction

Parallel Conveyance (PC)

- NTP issued September 2022
- subsurface investigations in progress
- water main replacement in progress
- utility relocation in progress

VISIT PA1 GALLERY:

https://www.nyc.gov/site/escr/ project-updates/pa1-gallery.page

VISIT PA2 GALLERY:

https://www.nyc.gov/site/escr/project-updates/pa2-gallery.page

VISIT PC GALLERY:

https://www.nyc.gov/site/escr/project-updates/pc-gallery.page

PA1 | 2023 Construction Activities

ALL WORK IS SUBJECT TO CHANGE

- Esplanade removal activities along the waterfront.
 Deep sewer activities/pile install and park drainage work.
 Floodwall (Combi-wall) pre-drilling and installation.
 Fill material delivery by barge and placement onsite.
- 2. Delancey Street pile install then footing excavation
- 3. Construction for new Corlears Hook bridge.
- 4. Passive lawn partial closure for utility work. PAIR Art Installation.
- 5. Utility work around Montgomery Street & South Street. Begin floodwall construction in 2023.
- 6. Montgomery St. Cherry St. Greenway floodwall activities.

ConEd asbestos abatement work.

- E. Houston Street test piles and future pile install. Pedestrian Detour Shift.
- 8. ConEd work in Shared Use Path E. Houston Street to E. 10th Street Slip Ramps in use.
- 9. E 10th Street utility work in preparation for deep sewer work.
- 10. Ongoing partial FDR lane closures continue at various locations.

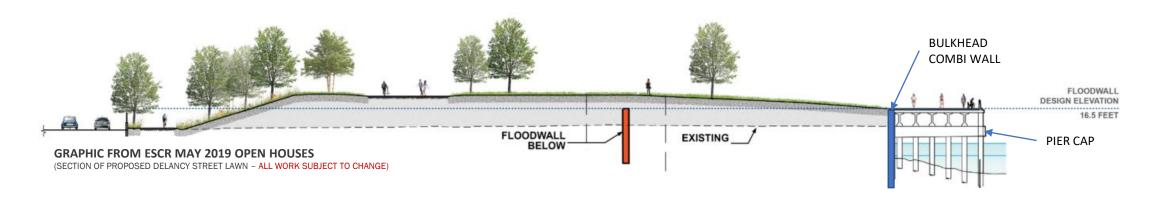
Weekly Bulletins & Advisories are issued with construction activities. Saturday work is anticipated for some work operations as indicated.





PA 1 | Construction Work Sequencing

ALL WORK IS SUBJECT TO CHANGE



INLAND

- A. Mobilization & Removals
- B. Sewer Replacement & Upgrade
- C. Floodwall Pile Installation & Concrete Foundation
- D. Concrete Floodwall
- E. Fill & Compaction
- F. Site Elements & Materials (roadway, sidewalks, parks elements)

WATERFRONT / ESPLANADE

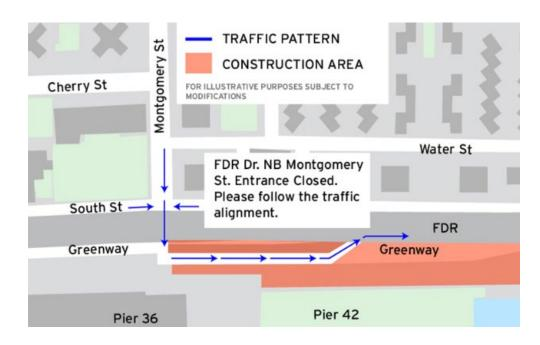
- A. Soil Stabilization
- B. Remove Esplanade
- C. Install new combi-wall & cap wall
- D. Install New Esplanade
- E. Fill (as needed by location)
- F. Site Elements & Materials (esplanade & parks elements)

PA1 | FDR Ramp Shift & ConEd Asbestos Abatement

Ongoing FDR ramp shift

 Construction activities will necessitate the shift of the FDR Drive northbound Montgomery Street onramp onto the East River Park Greenway. Traffic on the FDR Drive will be maintained. Vehicles should follow all posted signs and striping.

Ongoing ConEd Asbestos Abatement




- ConEd is currently upgrading utility lines in the southern portion of the ESCR PA1 project area, adjacent to Pier 42.
- This week, asbestos was found on a portion of the lines which is very common for ConEd utilities all over the City. The removal of materials containing asbestos is completed by a ConEd subcontractor certified in asbestos removal.
- Over the next month, during the week and weekends, the public may see workers in Tyvek suits removing the asbestos in accordance
 with all local, state, and federal guidelines, containing and disposing of as required. This work was also completed in the northern portion
 of East River Park earlier on in the project.

PA1 | New Access Pattern for E. Houston St. Overpass

Starting Friday, October 13, 2023

- Construction activities will necessitate the closure of the E. Houston Street Overpass north ramp and shift pedestrian access to the FDR Drive E. Houston Street on-ramp.
 - Park amenities will not be impacted.
 - One lane of on-ramp traffic will be maintained at all times.
 - Pedestrian and vehicles should follow all posted signs and striping.
- Security booth and pedestrian crosswalk into park will be shifted north.



CONSTRUCTION AREA
PEDESTRIAN PATH
TRAFFIC PATTERN

E. Houston Street
Overpass
(South Ramp
CLOSED)

GREENWAY

FIELD
FIELD
FIELD
ESPLANADE

ESPLANADE




South Ramp Ped lane on FDR off ramp

North Ramp and future location of Pedestrian shift

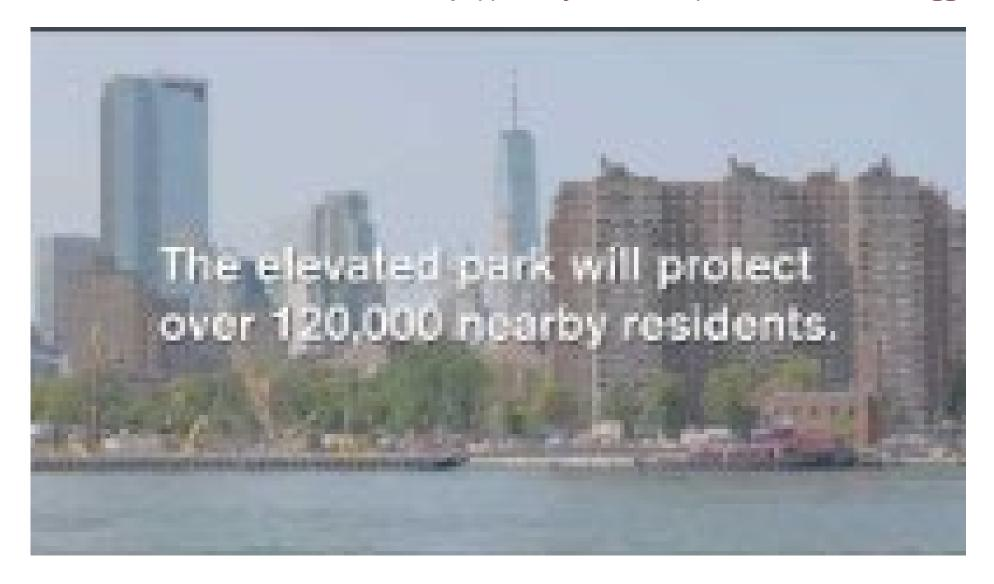
PA1 | Construction Photos






Fill placement - September 2023

PA1 | Construction Video https://www.youtube.com/watch?v=2NN1IVhbbgg



PA1 | PAIR Art Installation Progress



Pannotia - September 2023



The Wave - September 2023

PA1 | What We've Heard

- South Street / Montgomery Street Intersection: the ESCR team is scheduling a site visit with NYC DOT to review
- Hurricane Season / Coastal Storm Protection of Construction Site: IPC has been building out a Storm
 Readiness Plan
- East River Park Drainage inquiry: in progress



PA2 | Construction Progress

PA2 | Construction Progress

- Gates 9, 10, 11,
 12, 13, 14, 15,
 16, 17 and 18
 have been
 installed
- Gates 7, 8
 closer to the
 ConEd facility
 are scheduled
 to be installed
 this year.



PA2 | Construction Progress

Stuyvesant Cove Park

- Area #1 OPEN!
 Northern entrance at E 23 St at Solar One building is closed for upcoming Solar One construction work. Greenway remains open.
- Area #2 Greenway and Park scheduled to reopen Fall 2023.
- Greenway connecting to East River Park will open with Stuyvesant Cove Park South (Area 2).





Environmental Reporting Update Air Quality Monitoring (AQM)

PA1 AQM | Monitoring Locations



PA1 AQM | August 2023 Update

The PM daily value (24-hour TWA) did not surpass the PEL for this month. El valor diario de PM (promedio ponderado de tiempo de 24 horas) no superó el límite de exposición permisible (PEL) para este mes. 这个月的颗粒物日值(24小时加权平均值)没有超过允许的暴露标准。 PM = Particulate Matter / Materia Particular / 颗粒物

Location Lubicacion 位置	PM Size PM Tamano 颗粒物尺寸	Date / Fecha / 日期 BOLD = net exceedances 加粗 = 净超标 ATREVIDO = superaciones netas	Alert Duration (minutes) Duracion de Aviso (minutos) 预警持续时间(分钟)	Cause Causa 原因	Mitigation <i>Mitigacion</i> 减缓措施
Montgomery Street to Jackson Street (AQM-GS, AQM-1, AQM-6, AQM-CHR, AQM-CH)	PM 2.5	8/28 8/2, 8/4, 8/5, 8/7, 8/17, 8/24, 8/28, 8/29, 8/31 8/30 8/10	15 - 27 15 - 41 5 80	 On-site construction activities Construction vehicle traffic Non-construction events Off-site construction activities 	 Dust suppression techniques applied Dust suppression techniques applied None Dust suppression techniques applied
	PM 10	8/28 8/7, 8/10, 8/14, 8/17, 8/24 8/28, 8/29, 8/31 8/28 8/10	16 - 27 13 - 43 16 80	 On-site construction activities Construction vehicle traffic Non-construction events Off-site construction activities 	 Dust suppression techniques applied Dust suppression techniques applied None Dust suppression techniques applied
Jackson Street to Williamsburg Bridge (AQM-2, AQM-3, AQM-5, AQM-AT, AQM-FB, AQM-WB)	PM 2.5	8/2	21	Non-construction events	• None
	PM 10	8/18 8/2 , 8/30	16 23 and 4	On-site construction activitiesNon-construction events	Dust suppression techniques appliedNone
Williamsburg Bridge to Northern Project Limit (AQM-4, AQM-WBN)	PM 2.5	8/2, 8/14, 8/22	19 - 24	Construction vehicle traffic	Dust suppression techniques applied
	PM 10	None	None	None	None
ConEd Utility Work/East River Park (AQM-HS, AQM-TH)	PM 2.5	None	None	None	None
	PM 10	None	None	None	None
E 10 th Street (AQM-10S)	PM 2.5	None	None	None	None
	PM 10	8/2	17	On-site construction activities	Dust suppression techniques applied

ESCR | Lead Discovery, Notification, and Mitigation

- Throughout construction, soil samples are collected to analyze soil conditions and determine disposal methods.
- When the soil tests return with a lead reading greater than 5.00 mg/L, the Local Law 72 procedure is initiated.
- Generally, soil is left in the ground, undisturbed, and away from the public. Much of the soil in the park is NYC typical urban fill from when the park was created. Typical urban fill is found all over NYC.

Lab report confirms >5mg/L lead: Contractor notifies PMCM and prepares Sampling Report and **Executive Summary** for PMCM/DDC review. NYS DEC and NYC DOHMH are notified.



Within 5 business days of contractor notifying PMCM/DDC, DDC shares Sampling Report and **Executive Summary** on DDC website and with elected officials and CBs.



Contractor will continue to test soil to determine limits of contamination, as needed. Community Air Monitoring Program (CAMP) performed whenever soil is disturbed.



When removal of the lead soil is scheduled, DDC will inform elected officials, CB and community through **Bulletins** and Advisories.



In accordance with CAMP and all regulations, Contractor excavates hazardous soil for transport to an approved disposal facility.



Elected officials and CB will also be notified when the work is complete, and operation will be removed from the weekly bulletin.



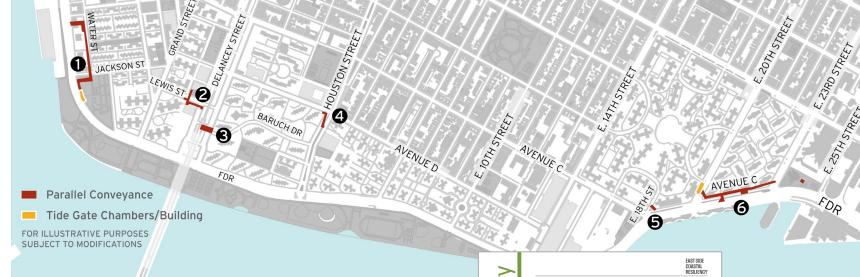


PC | Construction Progress

PC | Construction Progress

ALL WORK IS SUBJECT TO CHANGE

- Location 1 Jackson St. & Water St.
 - Water main installation on Jackson St. between South St. and Water St.
 - Water main installation on South St. between Jackson St. and Gouverneur Slip. E.
 - Utility relocation on Water St. between Jackson St. and Gouverneur Slip E.
 - Utility relocation on Jackson St. between South St. and Water St.
- Location 2 Lewis St. & Delancey St.
 - Utility relocation
- Location 3 Baruch Dr. & Delancey St.
 - Test pits and soil sampling
 - To begin water main upgrades
- Location 4 Houston & Avenue D
 - Test pits



- Location 5 Avenue C and E18th
 - Test pits
 - Tree guard installation
- Location 6 Avenue C, E23rd to E25th
 - Test pits
 - Tree guard installation



PC | Construction Photos



Casting water main valve on Gouverneur Slip E. - September 2023



New fire hydrant on Gouverneur Slip E. - September 2023



Valve installation on Gouverneur Slip E. - September 2023



Housekeeping on Gouverneur Slip E. - September 2023

