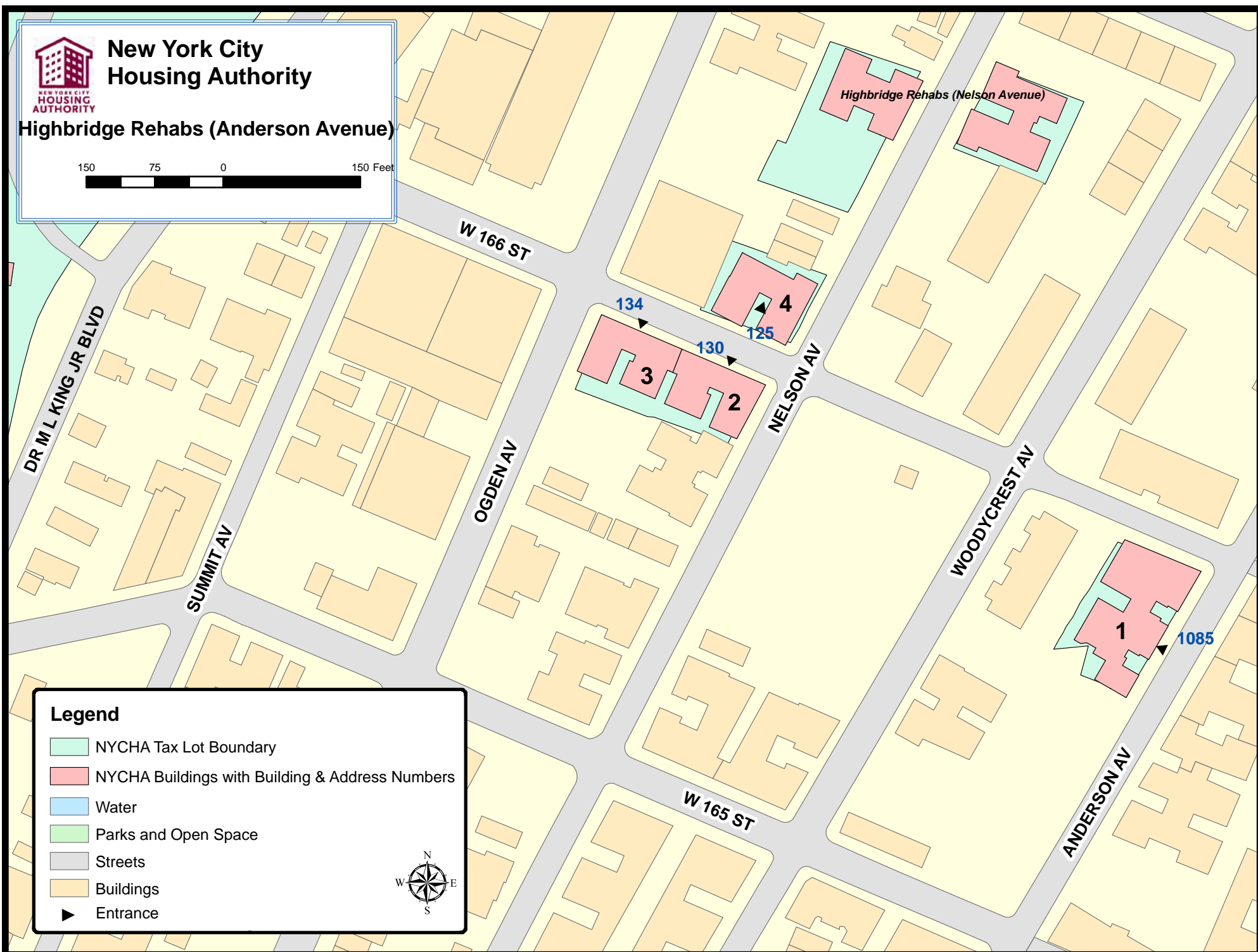












# New York City Housing Authority

## Highbridge Rehabs (Anderson Avenue)



### Legend

-  NYCHA Tax Lot Boundary
-  NYCHA Buildings with Building & Address Numbers
-  Water
-  Parks and Open Space
-  Streets
-  Buildings
-  Entrance



## HIGHBRIDGE REHABS (ANDERSON AVENUE)

BLDG#	BIN #	M	SH#	ADDRESS	ZIP CODE	BLOCK	LOT	AMP#	FACILITY
1	2003149	M	004	1085 ANDERSON AVENUE	10452	2509	18	NY005015310	BOILER
2	2003258	M	005	130 WEST 166TH STREET	10452	2514	20	NY005015310	BOILER
3	2003257	M	006	134 WEST 166TH STREET	10452	2514	15	NY005015310	
4	2003279	M	007	125 WEST 166TH STREET	10452	2514	77	NY005015310	FAMILY ASSISTANCE PROGRAM/ BOILER/ LAUNDRY ROOM

**NOTE:**

*BLDG# = Building #*

*SH# = Stairhall # (Account # for FHA)*

*M = Residential Mailing Address*

*BIN# = Building Identification Number*

*AMP# = Abbreviation for Asset Management Project (AMP) Numbers*

*Revised as of 03/31/2011*