
## **GOWANUS NEIGHBORHOOD PLANNING STUDY**

SUSTAINABILITY, REMEDIATION, RESILIENCY PUBLIC MEETING #2





## Agenda

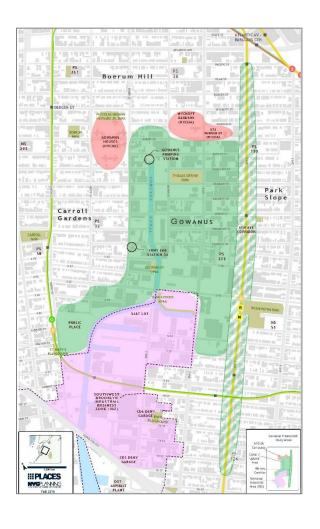
- 1. Welcome and Introductions
- 2. Recap of Oct 27 Kickoff & Process & Engagement
- 3. Process & Engagement Proposal
- 4. Presentation on Sustainability, Remediation, & Resiliency
- 5. Open House
  - To learn about the sustainability and resiliency planning context in Gowanus



### What was discussed?

- Neighborhood Approach is zoning and broad look at current and future needs
- Study Goals and Framework Study Areas
- Path to a Neighborhood Plan includes development of a draft planning & land use framework














### What we heard?

"...outreach [...] that bridge gaps between community and CBO"

"Protect rent stabilized tenants"

"Affordable units that will remain affordable in perpetuity"

"Protect businesses from displacement."

"Support...supermarkets."

"Provide more school seats to meet future...needs."

"Plan parks for all people..."

"Give info and subsidies for residences to build solar..."

"Attend Gowanus NYCHA monthly meetings."



Presentation and feedback documentation available on nyc.gov/gowanus

### What were the outcomes?

- Received feedback and ideas on a broad array of topics
- Confirmed and clarified broad based goals distilled from Bridging Gowanus
- Received ideas and input for tonight's event and community engagement strategy going forward

#### **Public Realm**

- Improve streetscapes, pedestrian safety, and access along Canal <u>for all people</u>
- Encourage and expand neighborhood services and amenities, <u>like supermarkets</u>

#### **Appropriate Mix of Uses**

- Explore ways to <u>support</u> and develop job-generating uses, including industrial, arts and cultural uses
- Promote new housing, with affordable housing, and protect **and support** existing residences **and residents**

#### **Coordinate Infrastructure**

- Support existing and future resiliency and sustainability efforts
- Coordinate necessary improvements to support cleanup of the Canal and accommodate existing & future needs (e.g. schools, parks, transportation)



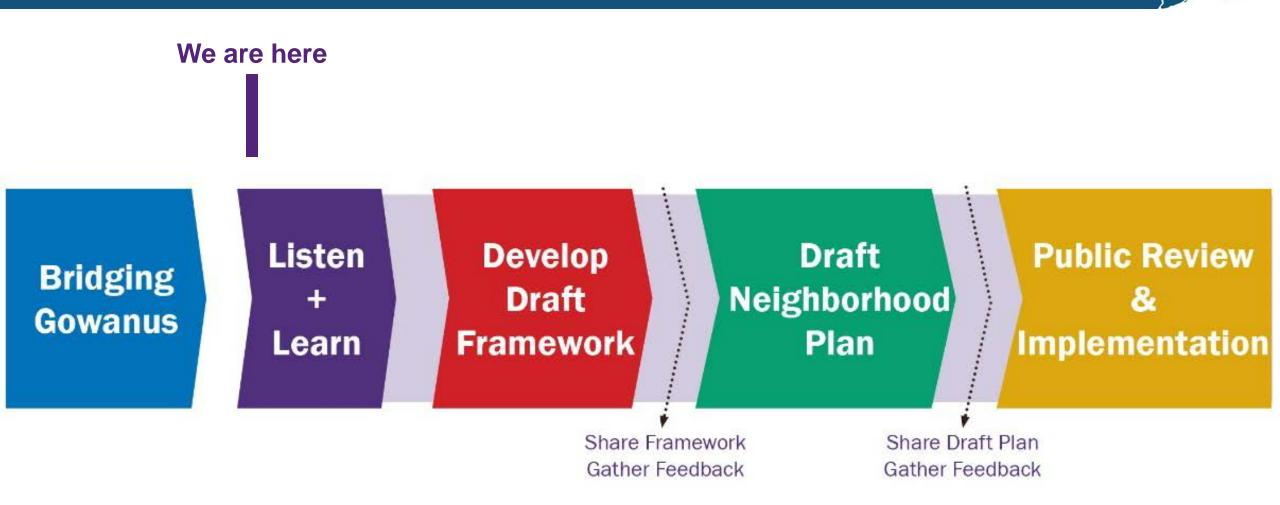
## Oct. 27, 2016: DCP kicked off the Gowanus PLACES study

### What were the outcomes?

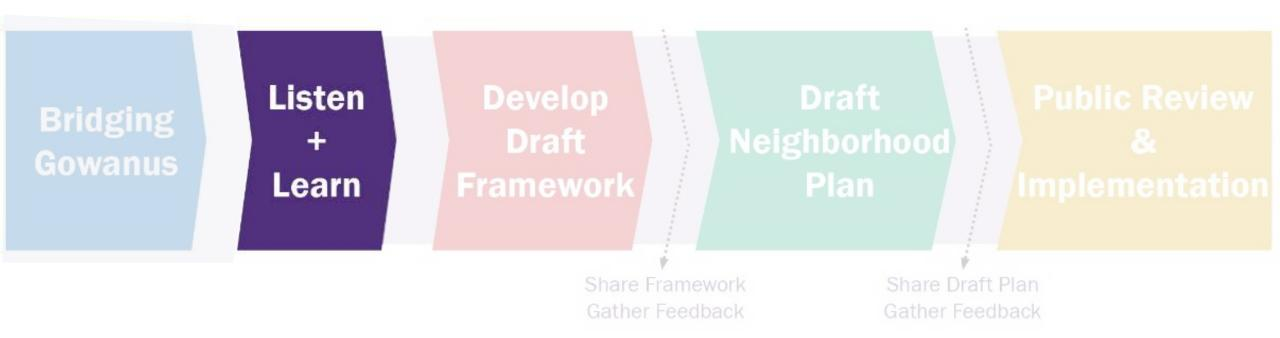
- Received feedback and ideas on a broad array of topics
- Confirmed and clarified broad based goals distilled from Bridging Gowanus
- Received ideas and input for tonight's event and community engagement strategy going forward











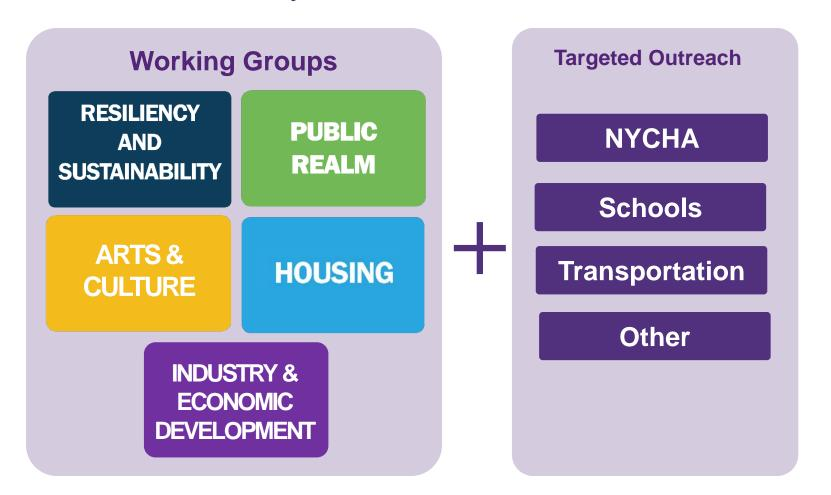


The state of the s





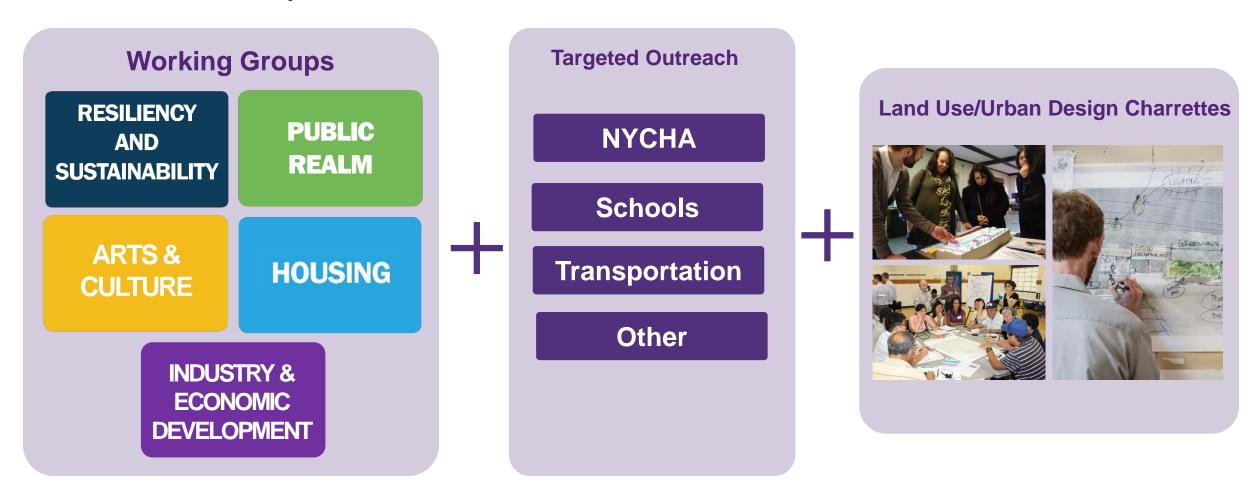
The state of the s





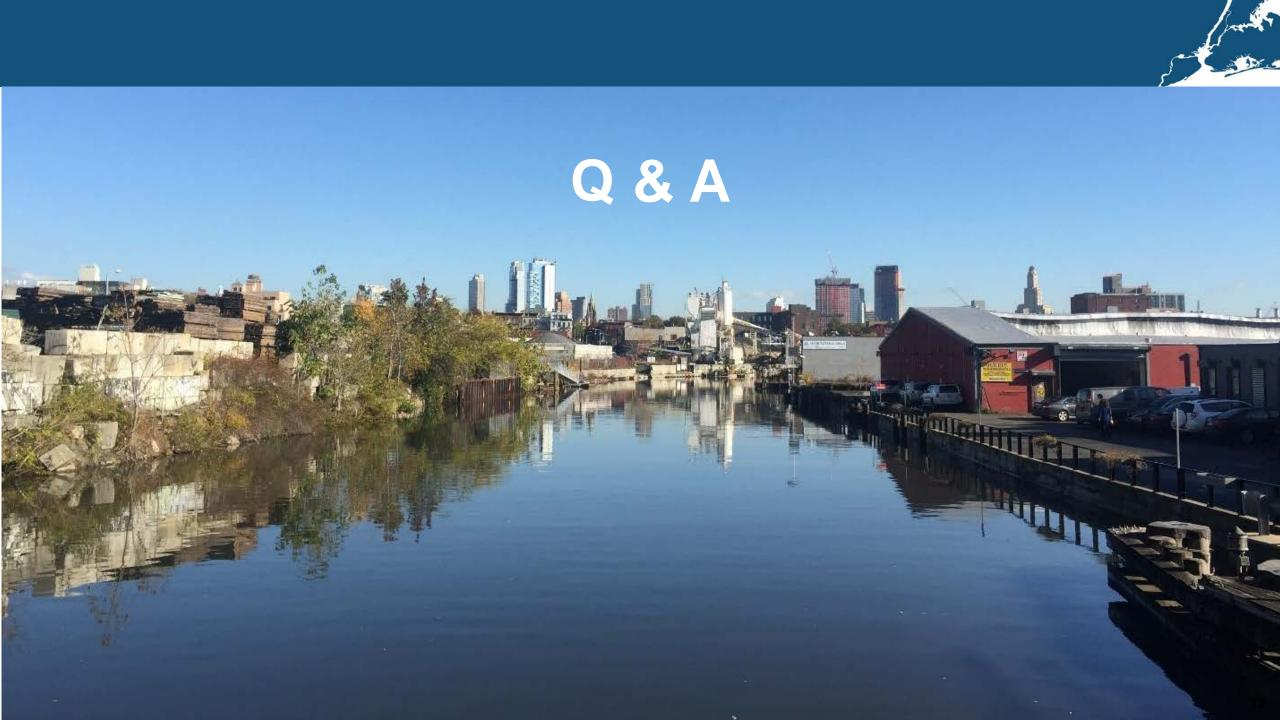










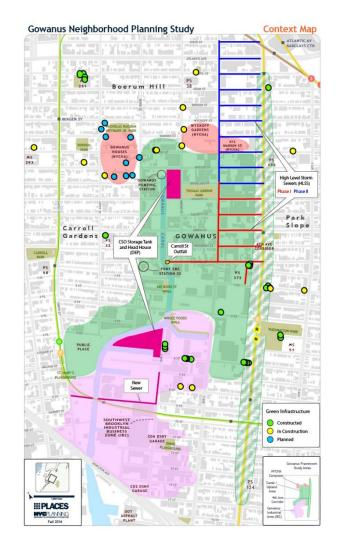


## **Sustainability**

# Cities are our greatest tool in fighting climate change because mixed-use growth in walkable, transit-accessible areas supports a low-carbon lifestyle

## What is sustainability?

- Not compromising present or future generations' ability to meet needs
- Reducing human impact on climate change
- All levels of society tackling physical, regulatory, institutional, financial and social challenges

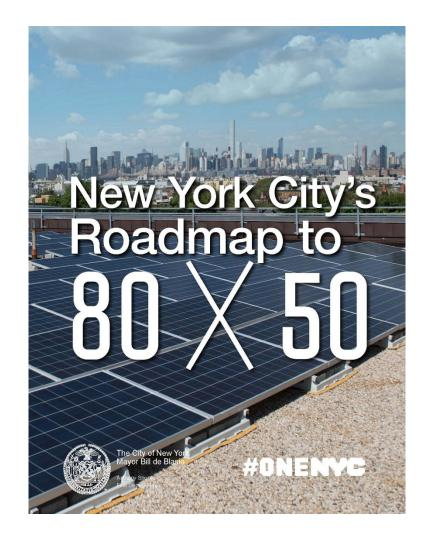




## **Sustainability**

## What are some recent City initiatives?

- Roadmap to 80 x 50
- Zero Waste x 2030
- NYC Clean Fleet
- Net Zero Energy Wastewater Treatment Plants
- DOT: Strategic Plan






### **Environmental Remediation**

Contamination generally occurred from coal gasification plants, storm and

combined sewer overflows, and other industrial wastes

### What needs to be remediated?

- Pollutants in the Canal (EPA)
- Former MGP Sites (DEC)
- Various properties throughout area





Source: http://gowanuscag.org

### **Environmental Remediation**

# City, State and Federal agencies are working on the cleanup of the Gowanus Canal and surrounding environs

### What needs to be remediated?

- Pollutants in the Canal (EPA)
- Former MGP Sites (DEC)
- Various properties throughout area



Fulton Municipal Gas Works MGP Gowanus, 1924



### **Environmental Remediation**

## Dr. Daniel Walsh, Director, NYC Office of Environmental Remediation

## **Frequently Asked Questions**

- What is environmental remediation?
- How does government regulate environmental remediation?
- What government cleanup programs are active in the Gowanus area?
- What process is followed to remediate a property?

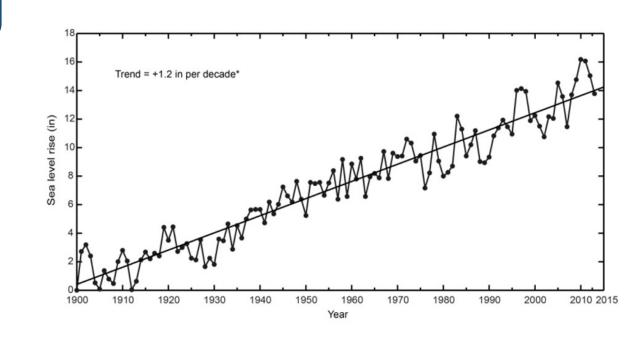






# We are already seeing our climate change.

- Mean temperatures have risen by 3.4°F
- Mean annual precipitation has increased a total of 8 inches per year
- Sea level has risen a total of 1.1 feet, nearly twice the global average

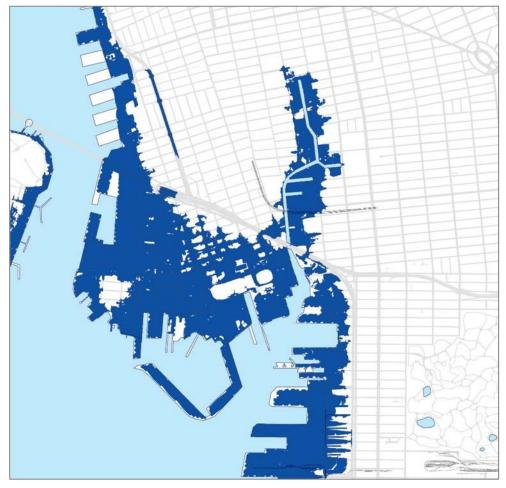






# How has climate change affected Gowanus already?

- Superstorm Sandy (2012)
  - Storm Surge
  - Damages to Bridges
- Sewer Backups
- Street Flooding



Inundation from Superstorm Sandy



### How can we make Gowanus resilient?

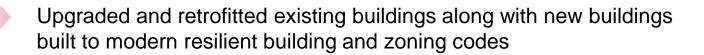


Neighborhood





**Buildings** 





Infrastructure

Infrastructure systems across the region and in Gowanus will need to adapt



**Coastal Defense** 

New York City's coastal defenses will be strengthened against flooding and sea level rise

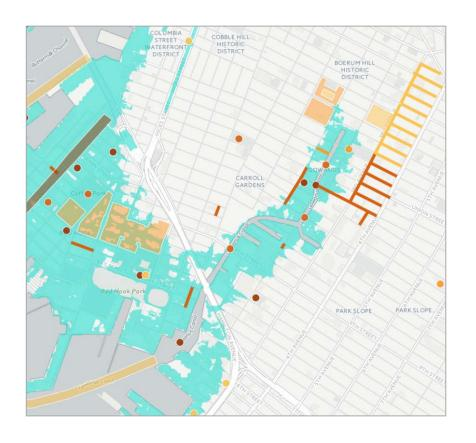


## **Infrastructure**

Infrastructure systems across the region and in Gowanus will need to adapt

## Some of what has happened already?

- Pumping Station
- Flushing Tunnel
- High Level Storm Sewers Phase I





## **Infrastructure**

Infrastructure systems across the region and in Gowanus will need to adapt

## Ongoing/Upcoming work

- 9<sup>th</sup> Street and 2<sup>nd</sup> Avenue Sewer
- Union Street Bridge
- High Level Storm Sewers Phase I
- NYCHA Gowanus Houses Sandy Repairs





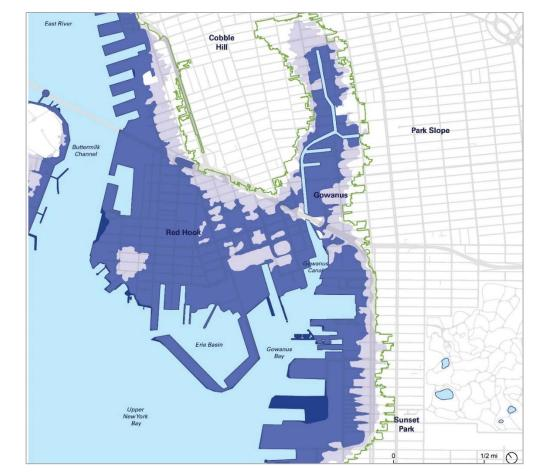
### **Coastal Defense**

Citywide coastal defenses will be analyzed and where feasible strengthened against

flooding and sea level rise

## **NYC Gowanus Surge Barrier Study**

- Identified 3 potential options of varying feasibility
  - Hamilton Avenue most feasible
- Was conducted for the City to advocate for Gowanus to be a Focus Area for additional study in the Army Corps NY-NJ Harbor and Tributaries Study





## **Buildings & Neighborhoods**

- Most buildings in Gowanus were built before any flood resilient codes were in place
- Current Base Flood Elevations in Gowanus range from 2 to over 12 feet
- Building and Zoning codes update needed to address retrofits
- Flood insurance for non-resilient homes can be expensive

## What has happened already?

- Building Code Appendix G
- Flood Resilient Zoning Code Text I

## **Ongoing Initiatives**

- FEMA NFIP Map Appeal
- NFIP Policy Reform: partial mitigation
- Citywide Flood Resilience Zoning Code Text II
- Resilient Neighborhood, Retail, and Industry Studies



