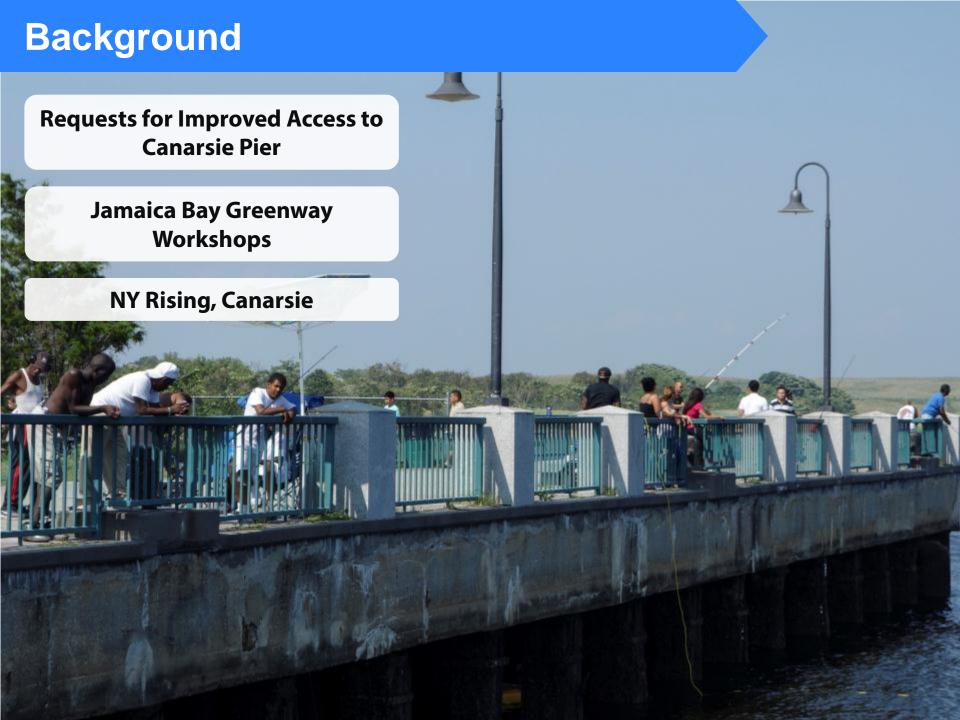
Canarsie Pier Connector

E 108th St, Seaview Av, E 102nd St, Shore Pkwy, Canarsie Circle







Overview

Proposed Improvements

Separate people from traffic

Create continuous path linking parks

Capitalize on existing road space

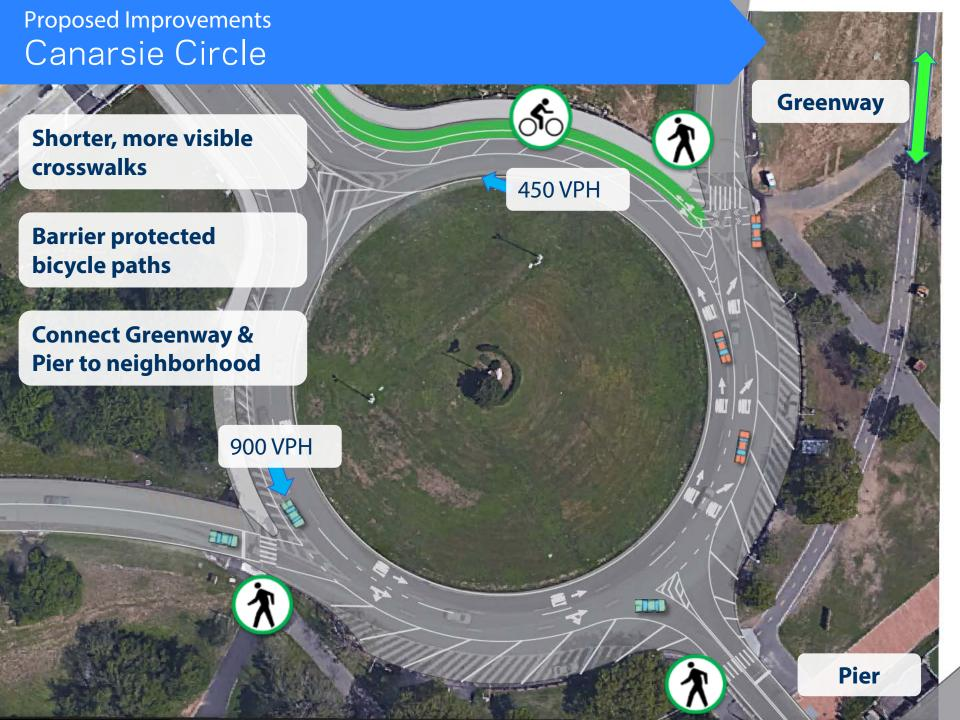




Precedent: Paerdegat Ave N.

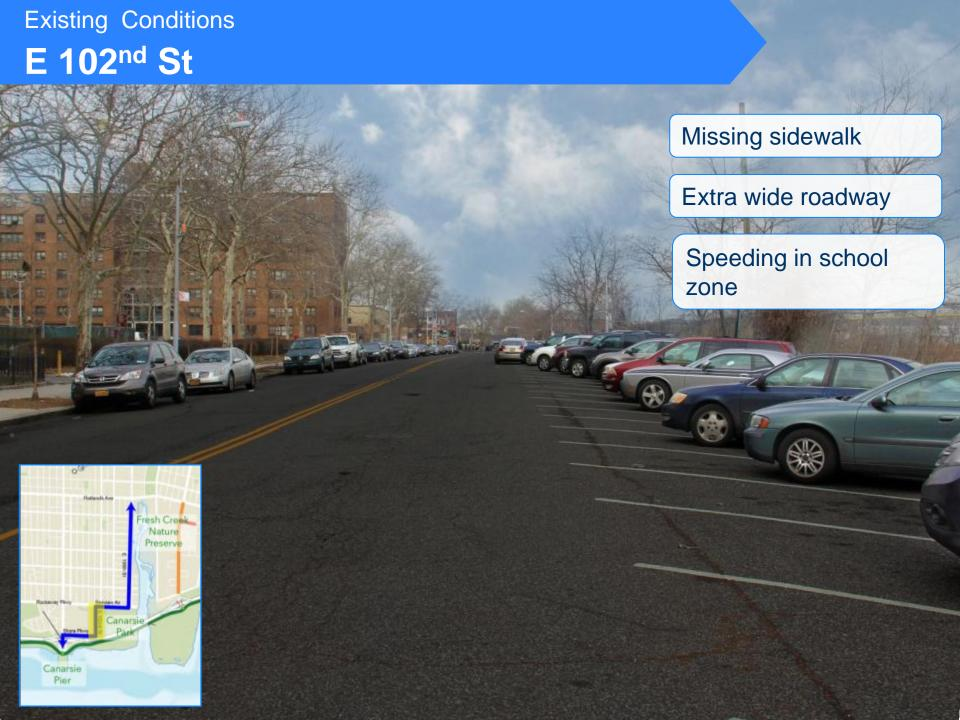




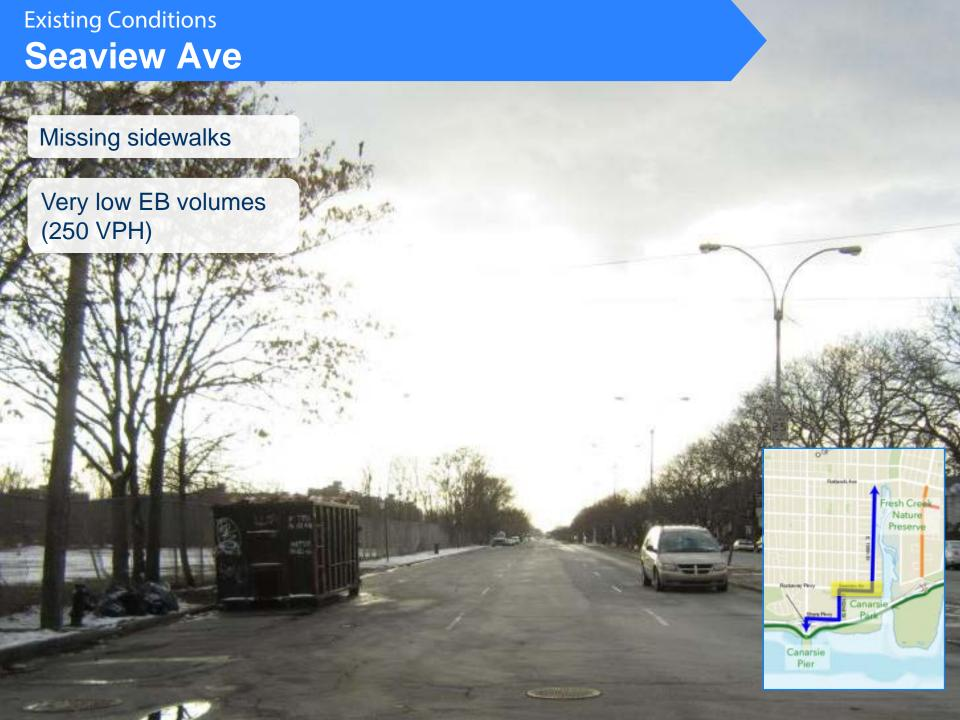












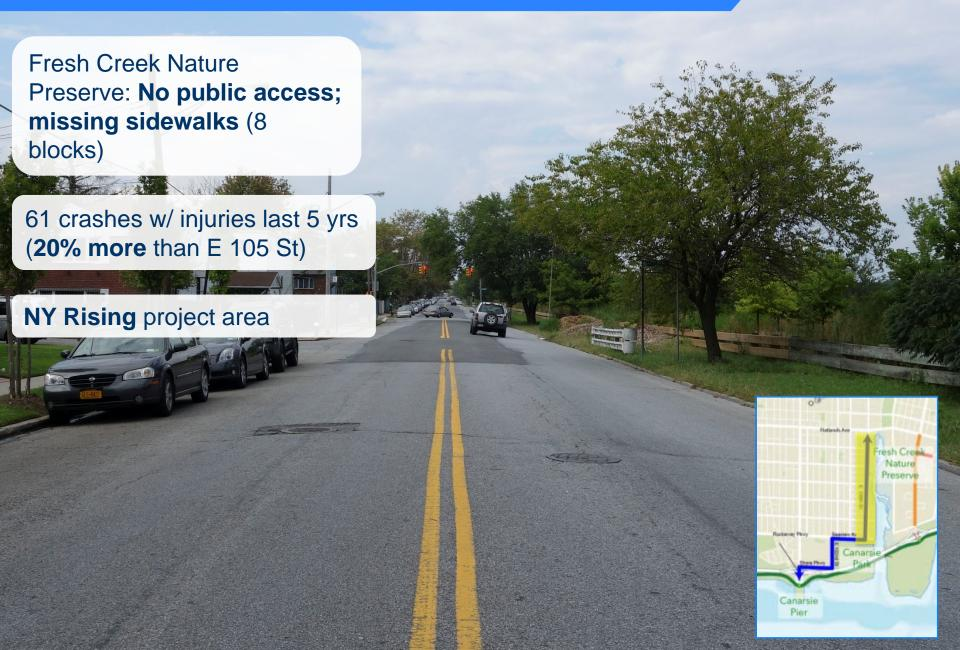
Seaview Ave



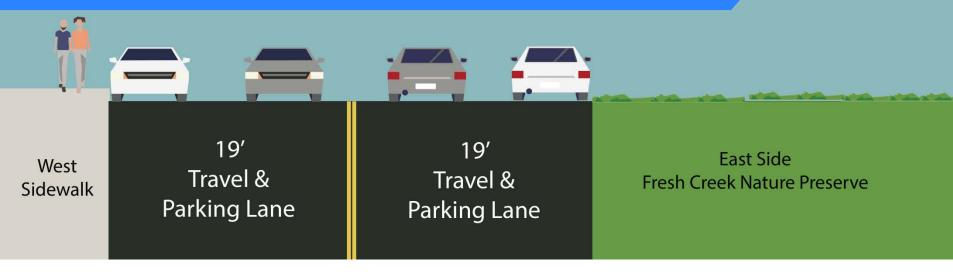
Create parking-protected shared-use path, install bus island at 105th St stop



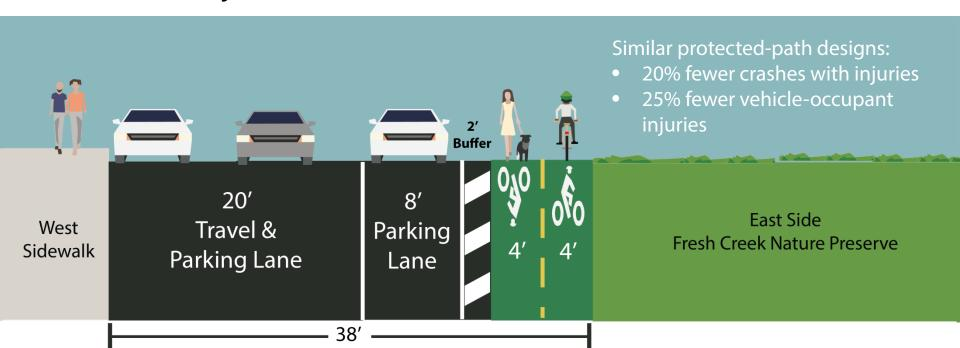
Existing Conditions E 108th St



Proposed Short Term Configuration E 108th St



One-way conversion between Seaview Ave and Flatlands Ave



One-Way Conversion Traffic Analysis

E 108th St

Southbound travel dominates E 108th St

PM Peak: 497 SB vs 209 NB

Capacity available on E 105th St

NB Peak: 262 AM / 213 PM

One-way streets are usually safer

Typically fewer 10%-20% crashes (FHWA)



E 105th St Peak VPH

NB: 262 AM / 213 PM SB: 195 AM / 187 PM E 108th St Peak VPH NB: 255 AM / 209 PM SB: 386 AM / 497 PM

Greenway sets stage for future projects

Greenway sets stage for Featured Project:
"Park Edge Enhancements"
One-way conversion allows construction of *usable* open space next to Fresh Creek

