

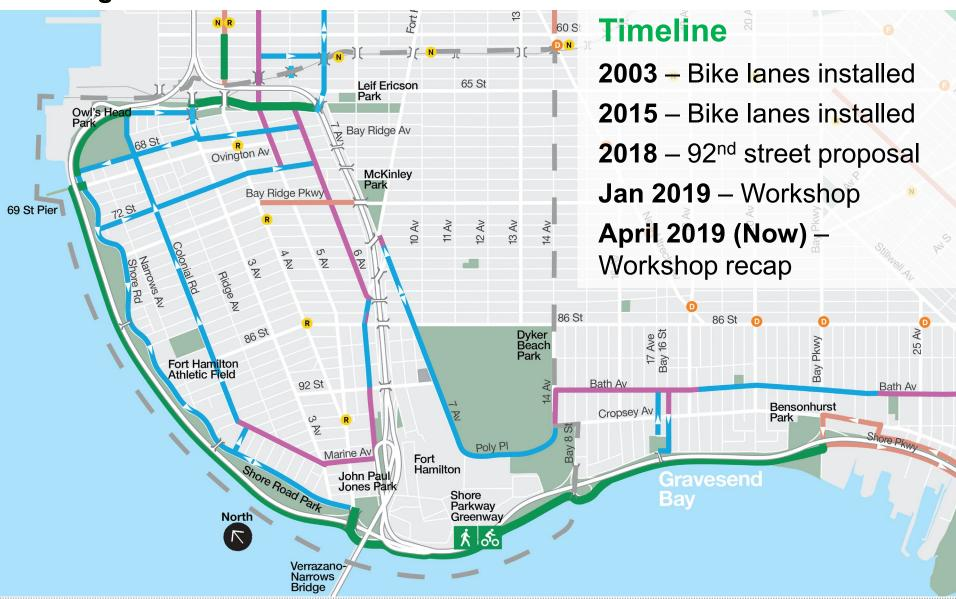
Bike Network Expansion Workshop Recap

April 1, 2019





### **Existing Bike Network**



### **Overview**

Wednesday, January 16, 2019 Shore Hill Community Room, 9000 Shore Rd

Over 70 people in attendance

Attendees included people who walk, people who bike, people who drive

DOT <u>website</u> opened for additional community feedback








### Background

### Where People are Going

- Ferry
- Owl's Head Park
- McKinley Park
- Schools
- 3<sup>rd</sup>, 4<sup>th</sup> and 5<sup>th</sup>
  Avenue
  Commercial
  Destinations
- 86<sup>th</sup> Street Destinations
- Greenway
- Industry City
- Downstate Medical Center
- Sunset Park
- Park Slope
- Bensonhurst
- Manhattan
- Staten Island
- Coney Island









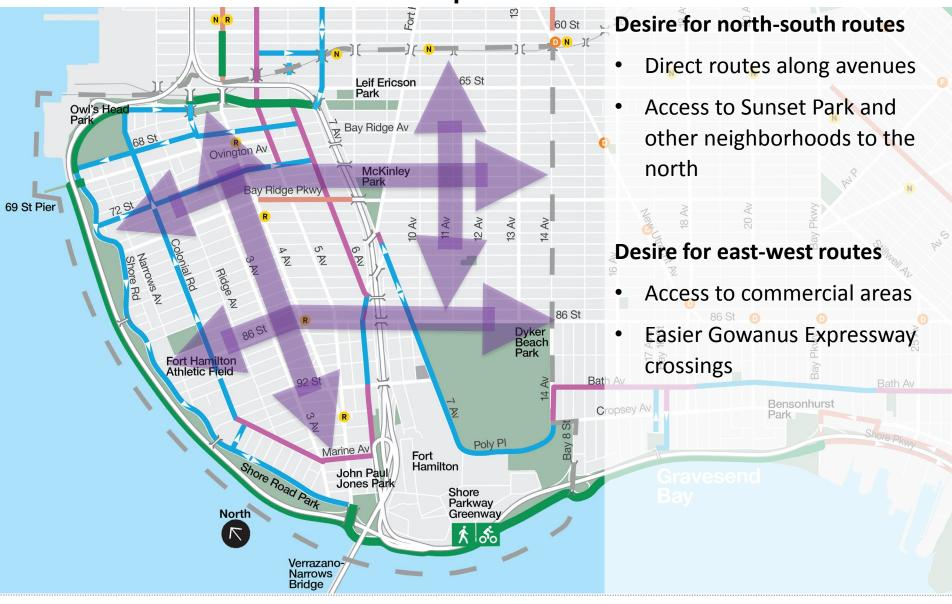
## **Community Concerns**

- Double parking
- Truck loading
- Congestion on main thoroughfares
- Bus and Bike conflicts
- Enforcement of traffic law
- Traffic education



Safety Education

**Routes Mentioned in the Workshop** 




## Requests for improved neighborhood access



## **Next Steps**

DOT to return to the community board with bike route proposals







# **THANK YOU!**

Questions?











