

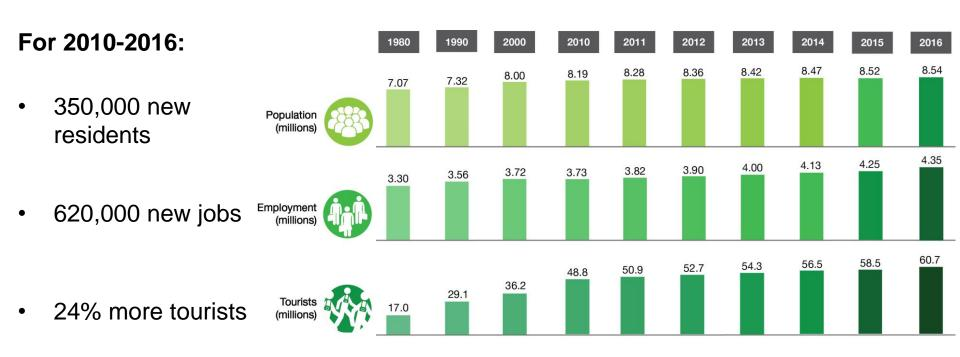


# **OVERVIEW**

- 1. Background
- 2. Mayor's Initiative
- 3. Timeline



## **Largest Population in Recorded History**



ownership steady

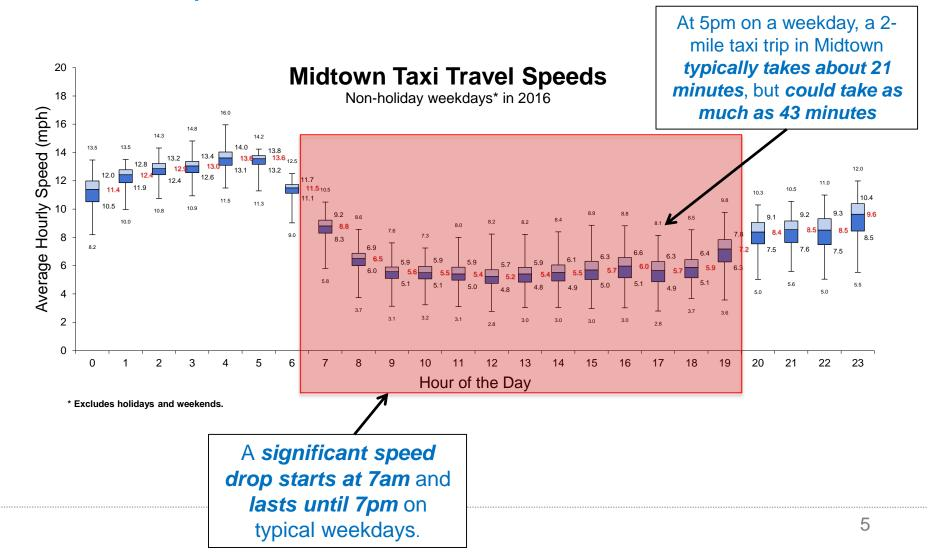
## **Slower Travel Speeds in Manhattan's CBD**

Registrations

(thousands)

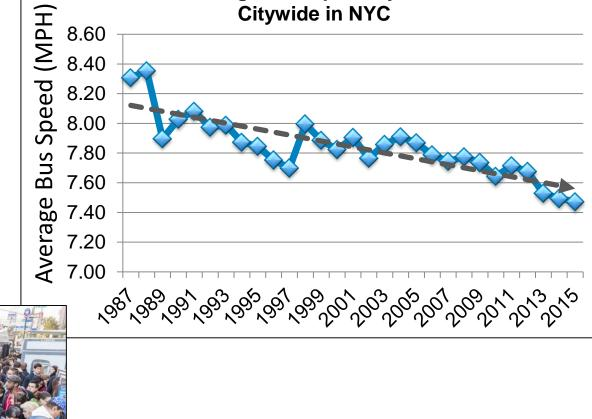
#### For 2010-2016: 1990 2000 2010 2011 2012 2013 2014 2015 2016 751 Traffic volumes into Vehicles Entering Manhattan the CBD dropped south of 60th St N/A (thousands/day) Travel speeds in Travel Speed in Manhattan south MN CBD down 21% of 60th St (mph) N/A N/A N/A 1,852 1,854 1,767 Per capita car Household Vehicle

## **Midtown Travel Speeds**



## **Effects of City Growth**

- Slower bus speeds
- Declining bus ridership



**Average Bus Speed by Year** 



## **Effects of City Growth**

#### Increased number of truck deliveries:

- Residential deliveries up 29% (from 2010 to 2015)
- In Manhattan, 98% of goods are moved by truck
- More double-parking
- Reduced mobility for vehicular traffic



## **Effects of City Growth**

### More pedestrians:

- More crowded sidewalks and crosswalks
- More pedestrians blocking turning vehicles





#### What Is the Result?

Greater competition for street space and impacts on quality of life for residents and businesses

## **Congestion affecting all modes:**

- Slower traffic
- Crowded sidewalks
- Unreliable transit
- More bikes mixing with vehicular traffic



"With a targeted effort to help clear travel lanes, delivery zones, intersections and highways, these initiatives will address these concerns head-on, using established and new tools that will keep our City moving, from midtown to all of our neighborhoods," said Mayor Bill de Blasio.



**Five Point Plan to Reduce Congestion** 

- 1. Clear Lanes
- 2. Clear Curbs
- 3. Clear Intersections
- 4. Clear Zones
- 5. Clear Highways

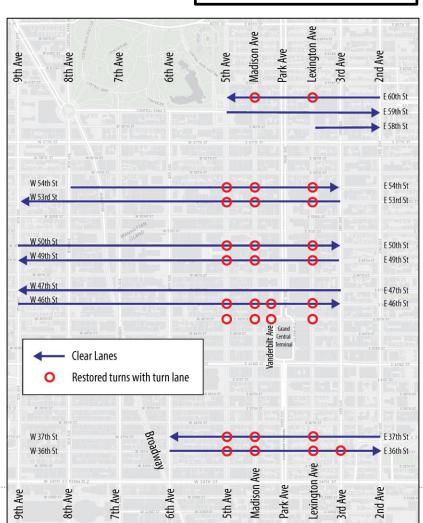


## **Clear Lanes: Keeping Traffic Moving in Manhattan's CBD**

Clear Lane Regulations

NO STANDING
Monday - Friday
7am - 7pm
Monday - Friday
7pm - Midnight
Monday - Friday
7pm - Midnight

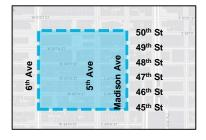
- Streamline curbside regulations on one side of the street during weekday peak hours (7AM – 7PM) on 11 crosstown streets in Midtown
- Permit deliveries on the opposite curb and DOT will investigate new loading zones
- Expand off-hour delivery program to assist businesses that opt to shift deliveries to less busy times
- Restore turns along Clear Lane corridors where turns had previously been restricted (complete)
- Install turn lanes on cross streets where turns have been restored and study for signal timing changes



## **Clear Curbs: Restricting Deliveries During Rush Hours**

#### **Pilot Locations:**

#### **Manhattan** Midtown



**Brooklyn**Flatbush Ave



**Queens**Roosevelt Ave



- Restrict curbside parking and loading on both sides of the street during weekday peak hours (7-10AM and 4-7PM)
- Regulations will allow expeditious pick-up and drop-off of passengers and deliveries to off-street loading docks
- Monitor operations during pilot and reassess in 2018



#### **Off Hour Deliveries**

#### **Off Hour Deliveries Program Development**

Work with shippers and receivers to shift deliveries to less busy times

#### **Program Introduction**

 Encourages goods delivery during the off peak hours of 7pm to 6am

#### **Program Goal**

 Expand the OHD program to 900 new food and non-food retail locations in NYC

### **Program Implementation**

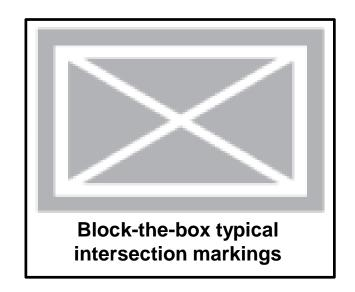
- NYC DOT provides support and resource guides:
  - Curb Access & Accommodations
  - How-To Guide for Transporters & Receivers
  - Recognition Scheme



For more information, contact the team at <a href="mailto:ohdnyc@dot.nyc.gov">ohdnyc@dot.nyc.gov</a>

Clear Intersections: Expanding Block-the-Box Enforcement to Reduce Gridlock

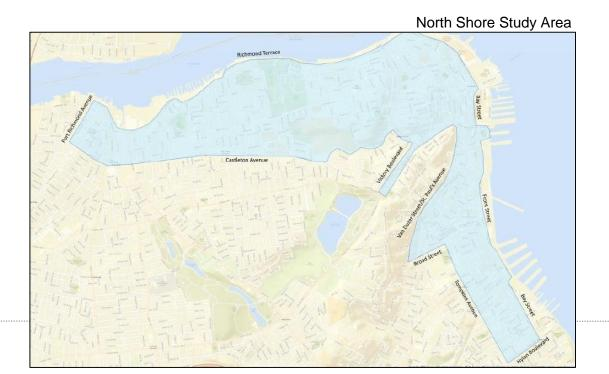
- Install updated block-the-box markings and signage to increase driver awareness at 50 key intersections citywide
- Focus on major routes leading to river crossings, highway on-ramps, and commercial centers
- Install signs only at locations with priority intersection safety markings



**Clear Zones: Reducing Congestion in Commercial Districts Outside Manhattan** 

#### **Studies underway in:**

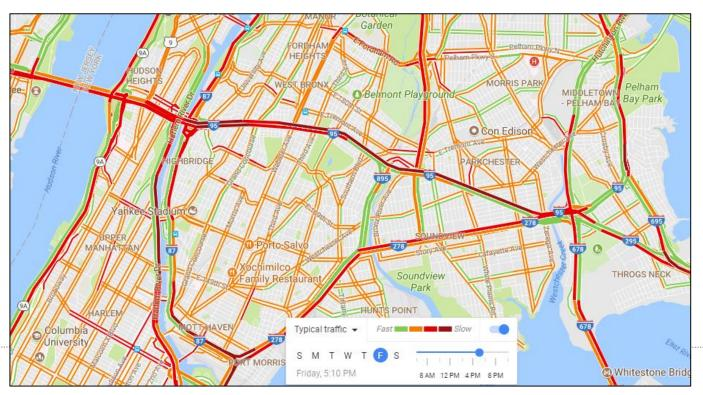
- Downtown Flushing
- North Shore of Staten Island
- Hunts Point
- Downtown Jamaica



**Clear Highways: Reducing Congestion on the Arterial Highway System** 

City to engage state and local elected officials to convene task forces outside the City's jurisdiction, starting with:

- Cross Bronx Expressway
- Staten Island Expressway/Verrazano-Narrows Bridge/Gowanus Expressway




#### What Does This Mean for You?

These actions are part of a comprehensive citywide plan to address congestion

#### Plan features curb access restrictions that:

- Build upon existing operating rules for drivers in NYC
- Similar to other time-based curbside access restrictions currently implemented across the city



#### **How Will This Be Enforced?**

- NYPD will double the Midtown Manhattan
   Traffic Enforcement Task Force from 40 to
   80 and increase uniform headcount by 110
   officers for Clear Lanes
- Additional NYPD staff will be assigned to the pilot Clear Curbs locations to enforce the new restrictions and keep curbs clear
- NYPD will hire an additional 50 uniformed officers to enforce block-the-box rules



#### **How Will This Be Evaluated?**

- DOT will monitor effects of these initiatives
- Clear Curbs in Manhattan, Flatbush Avenue and Roosevelt Avenue will be reported on and reassessed following the six month trial period

# **THANK YOU**

Contact us at: congestionplan@dot.nyc.gov











