

Presentation to Queens Community Board 14 Transportation Committee May 22, 2018



Overview

- 1. Background
- 2. Proposal
- 3. Summary

Community Requests for Street Improvements

- 1. Signalized pedestrian crossing at Beach Channel Drive and B 94th St
- 2. Address concerns about cut-through traffic across Rockaway Fwy at B 92nd St
- 3. Repairs to sidewalks and medians on B 95th St at bridge exit




Project History

Presentation to Rockaway Civic Association on March 25, 2015

Concerns about street closure and loss of parking

Jamaica Bay Greenway Plan - released in 2016

- 16 community planning workshops and events
- 26 projects identified throughout Jamaica Bay
- Workshop participants prioritized Cross Bay Bridge to beach connection



Rockaway & Broad Channel 10.16.14

Project Overview

New traffic signal at Beach Channel Dr and B 94th St

Concrete repairs at B 95th St

- **New Greenway Connection**



1

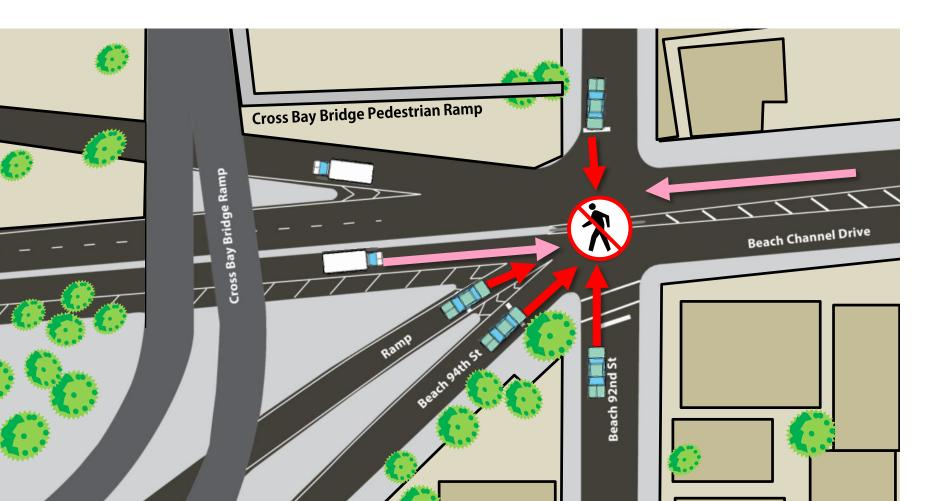
Beach Channel Dr and B 94th St, B 92nd St

Existing Conditions

- Un-signalized intersection
- Complex merging
- High volume of pedestrians crossing

Community request:

Pedestrian crossing between commercial destinations, parking, Cross Bay Bridge pedestrian path





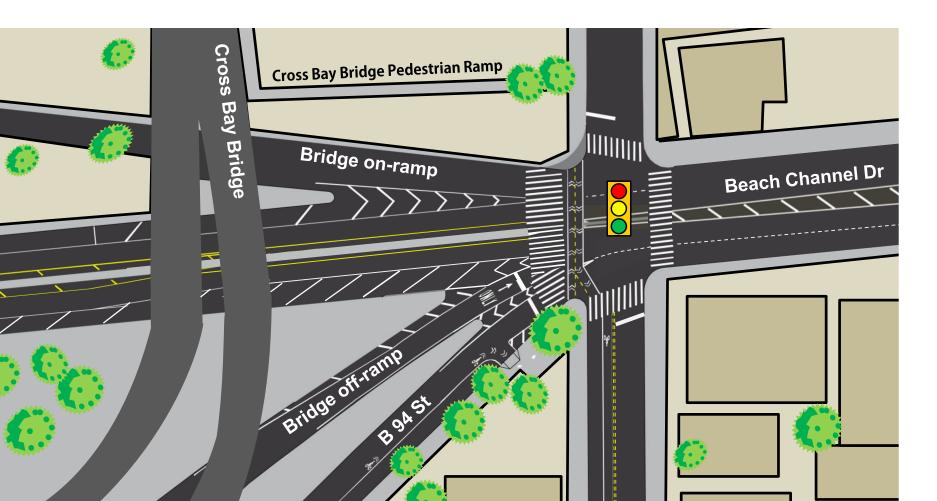
Beach Channel Dr and B 94th St, B 92nd St

Proposed Configuration

- Install new signalized crossing
- Maintain all vehicle access
- Maintain concrete barriers in intersection
- Loss of 1-2 parking spaces

Benefits

- Adds safe pedestrian and bicycle crossing
- Organizes traffic flow



2 Rockaway Freeway and B 95th St

Existing Conditions

- Concrete in need of repair
- Inadequate east-west pedestrian crossings





2 Rockaway Freeway and B 95th St

Proposed Changes

- Increase pedestrian space with new concrete curb extensions
- Create new east-west pedestrian crossing



Existing Conditions

- No designated route for cyclists between Cross Bay Bridge and Rockaway Boardwalk
- Bridge access point is unclear

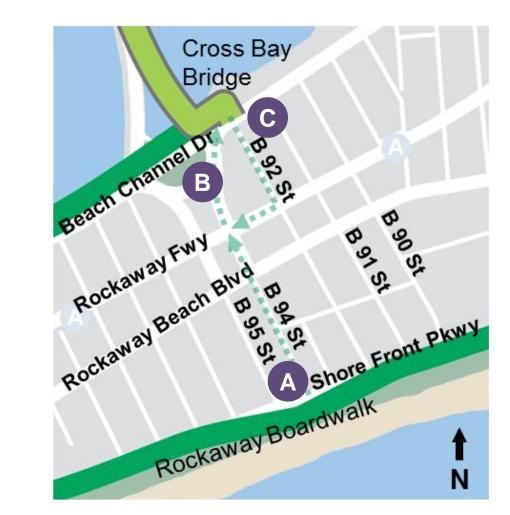


3

Bay to Ocean Bicycle Connection

Proposed

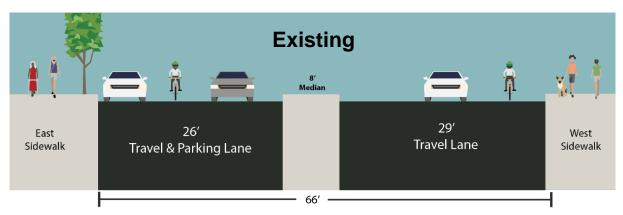
- Create north- and southbound bicycle facilities on B 94 St adjacent to center median connecting cyclists from Cross Bay Bridge to Rockaway Boardwalk
- A Beach 94th St Shorefront Pkwy to Rockaway Freeway
- B NB Connection to Cross Bay Bridge on B 94th St
- C SB Connection from Cross Bay Bridge on B 92nd St and Rockaway Fwy

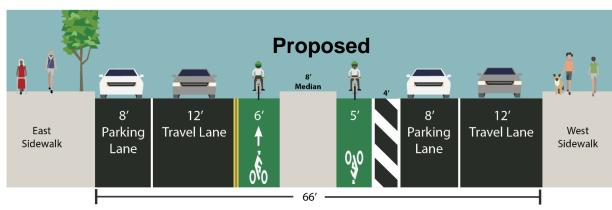


3

Bay to Ocean Bicycle Connection

A Beach 94th St Shorefront Pkwy to Rockaway Freeway (Typical)





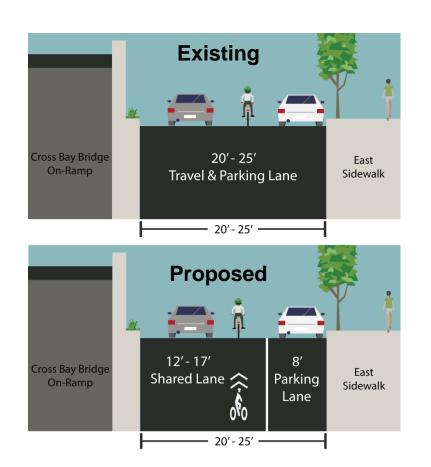
Two-way bike lane along median provides direct connection to Rockaway Beach

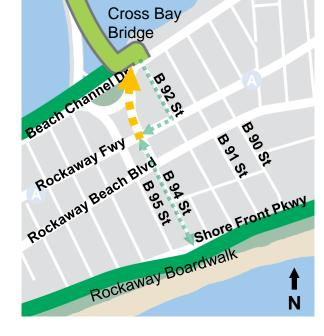
ADDS PARKING on main line (approx. 38 spaces)





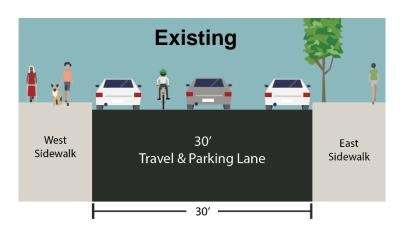
B NB Connection to Cross Bay Bridge on B 94th St

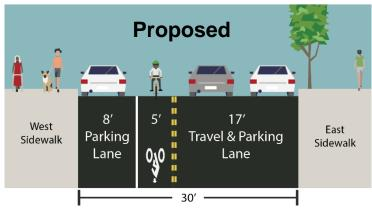


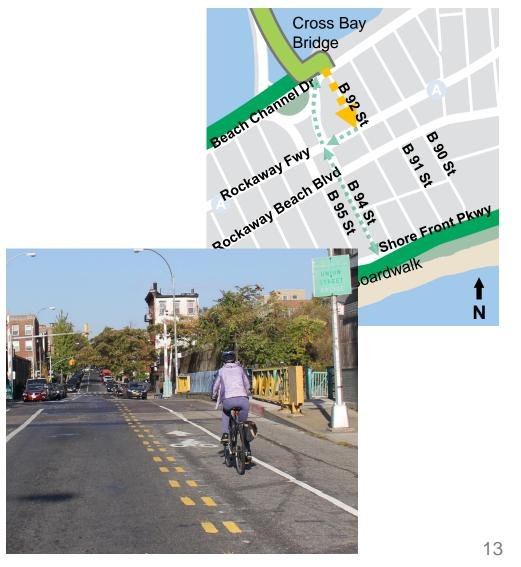


Shared lane markings provide wayfinding for cyclists, indicate to drivers to share the road

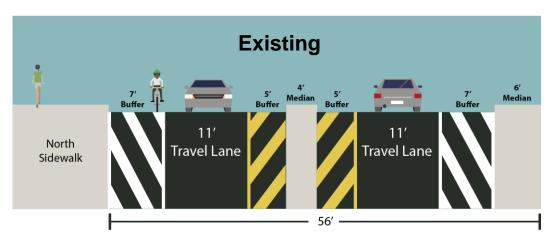
C SB Connection from Cross Bay Bridge on B 92nd St

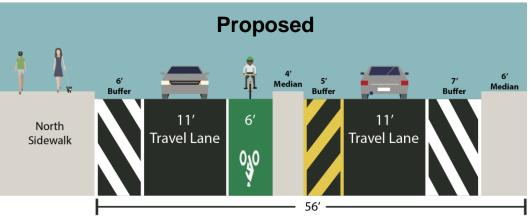


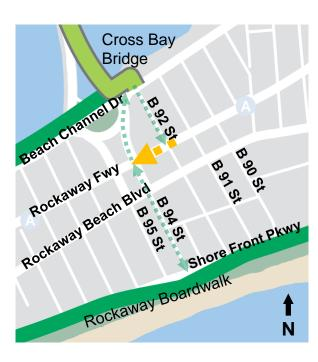




C SB Connection from Cross Bay Bridge Rockaway Fwy







Roadway Network Safety Improvements

De Sota Rd: Safety concerns at intersection with B 94th St



B De Sota Rd: Safety concerns at intersection with B 94th St





Roadway Network Safety Improvements

A De Sota Rd: Convert to one-way EB to address safety concerns at intersection with B 94th St



Project Overview

North-South Access improvements for Vehicles, Pedestrians and Cyclists

- 1 Beach Channel Dr & B 94th St Install new signalized crossing and maintain vehicle access
- 2 Concrete repairs at B 95th St: Increase pedestrian space and create new pedestrian crossing
- New Greenway Connection
 Designate greenway route
 from Bridge to Boardwalk with
 - Trom Bridge to Boardwalk W
 - added beach parking



THANK YOU!

Questions?

