East Tremont Ave Van Nest Ave to Unionport Rd

T

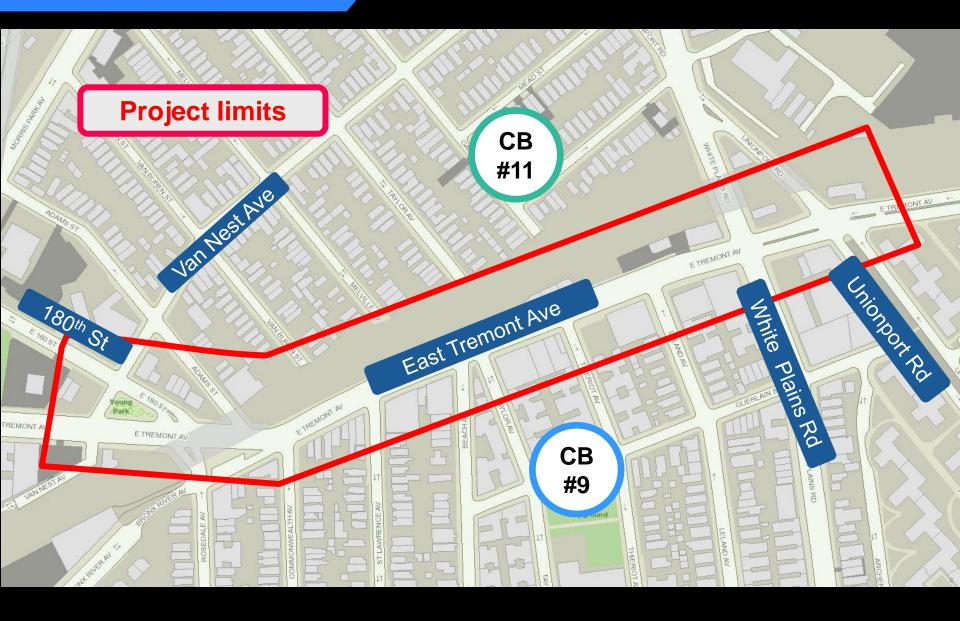
2016

New York City Department of Transportation Presented to Community Board 9 on April 7, 2016




Project Location



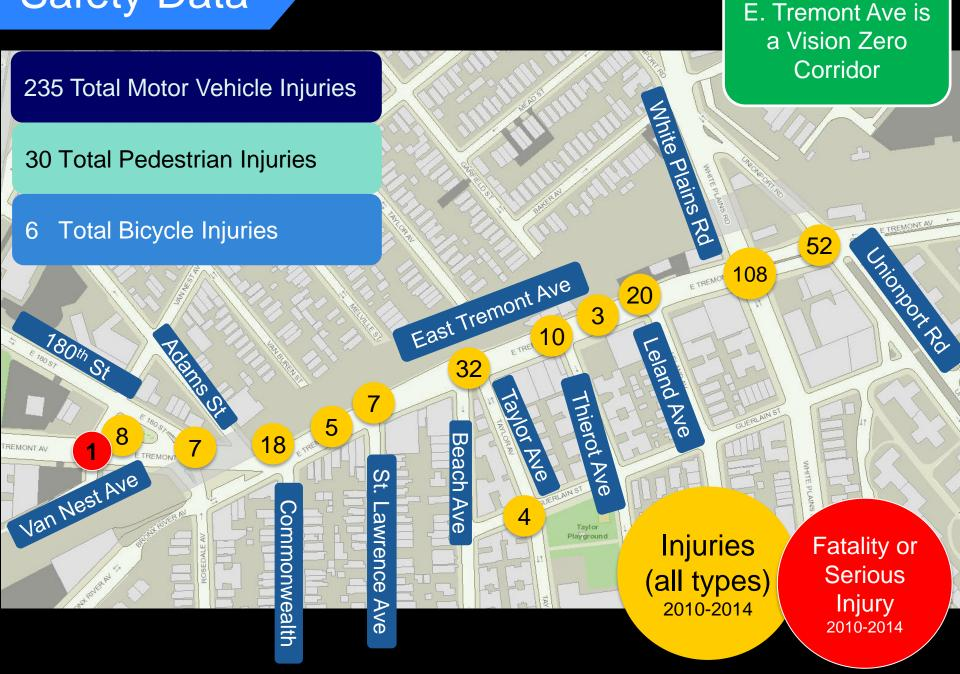


Background



- Continuing upon community requested 2014 and 2015 projects from Unionport Rd to Ericson PI
- Pedestrian fatality at E. Tremont Ave at Van Nest Ave in 2014

Safety Data



Speeding

<u>Speed Study</u> (Conducted at time of school dismissal) 69% Above speed limit - 25mph 30% Above 30 mph

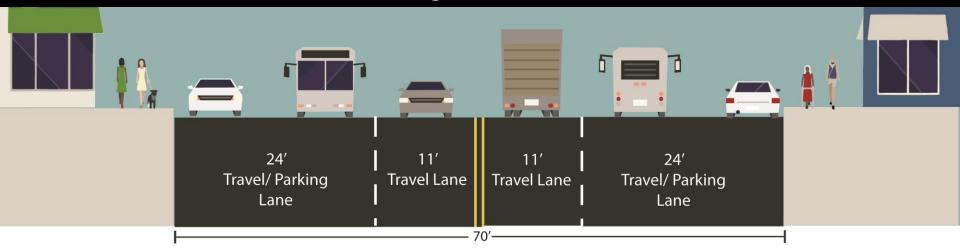
10% Above 35 mph

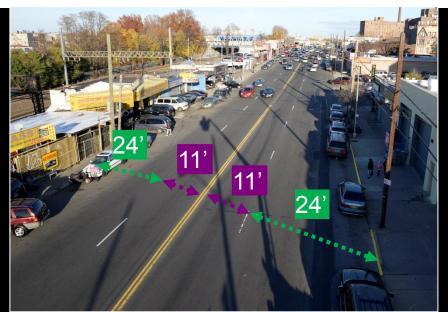
25

CENERAL

Existing Cross Section

Existing Road Profile

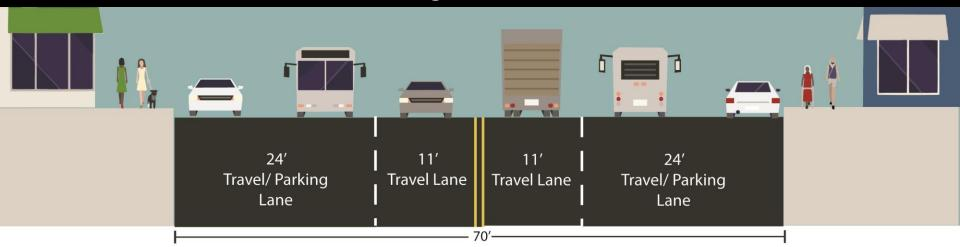


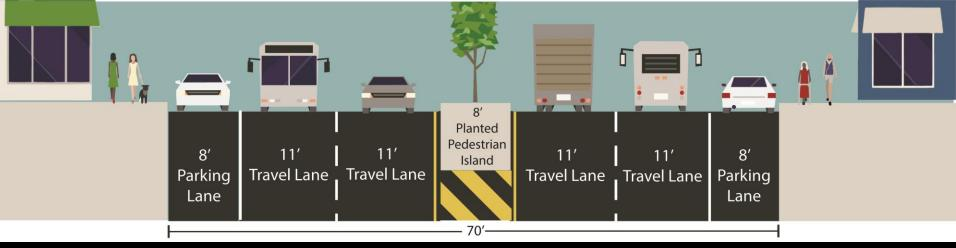


Proposed Cross Section

No lane removals

Existing Road Profile





Proposed Road Profile

Existing: White Plains to Unionport

E. Tremont Ave

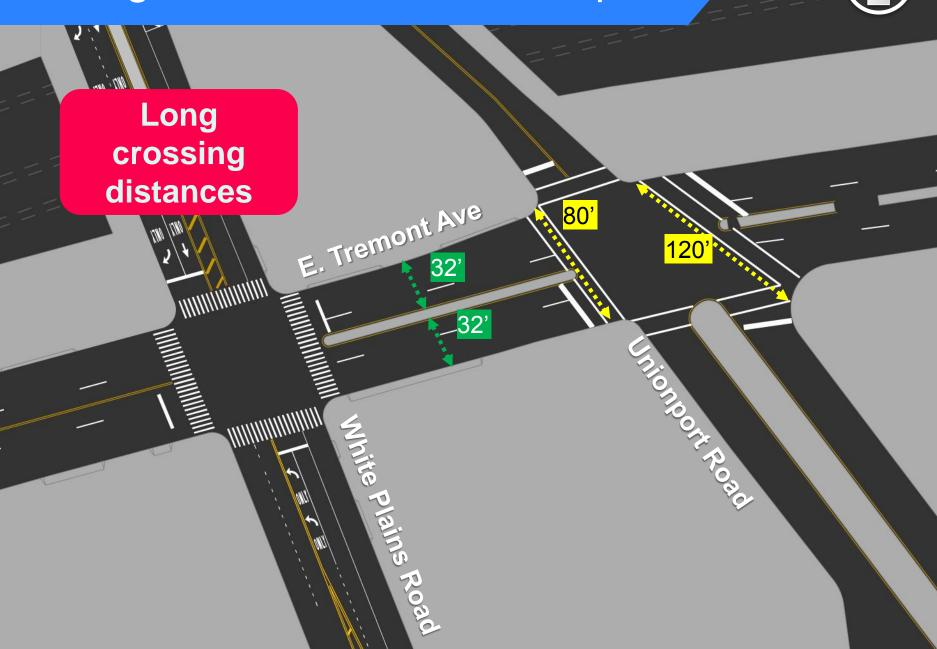
ite plains Road



Narrow medians do not extend through crosswalks

Misaligned pedestrian cut-through

Existing: White Plains to Unionport



Proposed: White Plains to Unionport

E. Tremont Ave

White Plat

IN

Road



Landscaped pedestrian islands & neckdown

Shortens crossings and calms speeding traffic 100rt Poad

Proposed: White Plains to Unionport

E. Tremont Ave

re plains

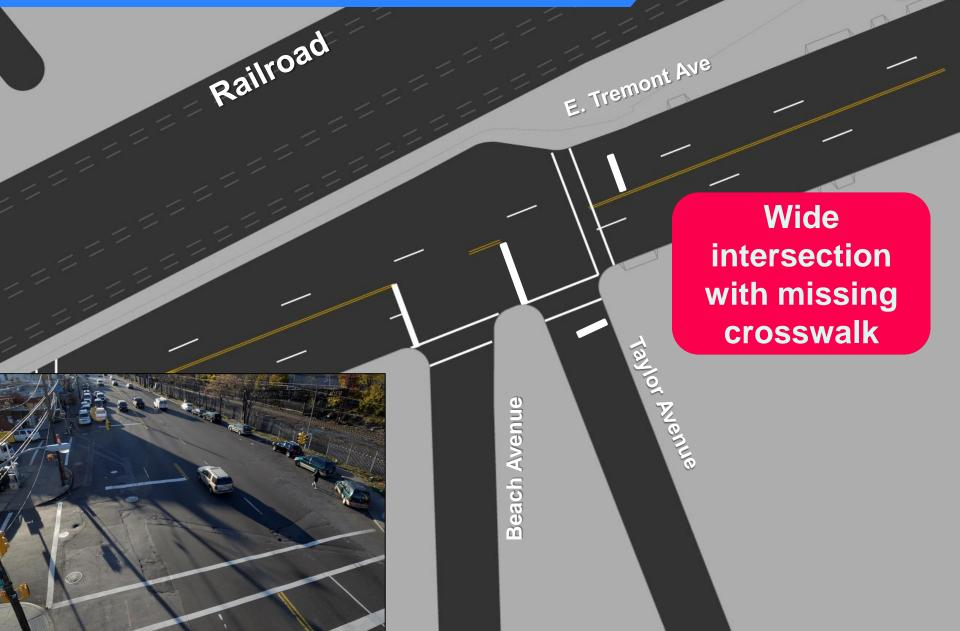
Road

Add Left turn lane onto White Plains Rd

Proposed: White Plains to Unionport


Existing: Beach/Taylor Avenues





Existing: Beach/Taylor Avenues





Existing: Beach/Taylor Avenues



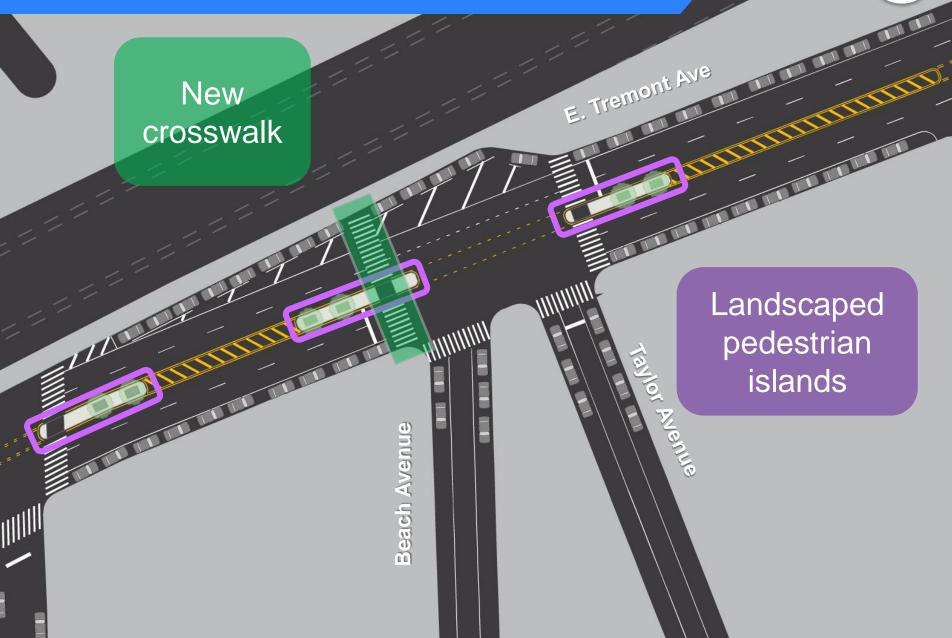
Duplicate movements



Creates unclear movements & excessive conflicts

E. Tremont Ave







E. Tremont Ave

VIENILE

Rebuild & widen broken sidewalk

||||||

Beach Avenue

Beach Avenue

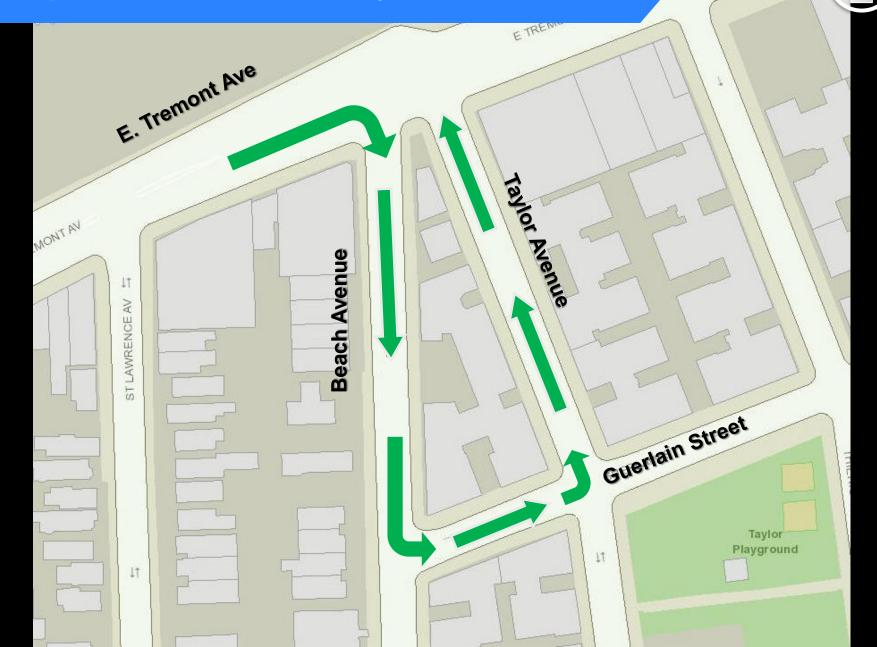


||||||

Creates predictable turns

E. Tremont Ave

Avenu



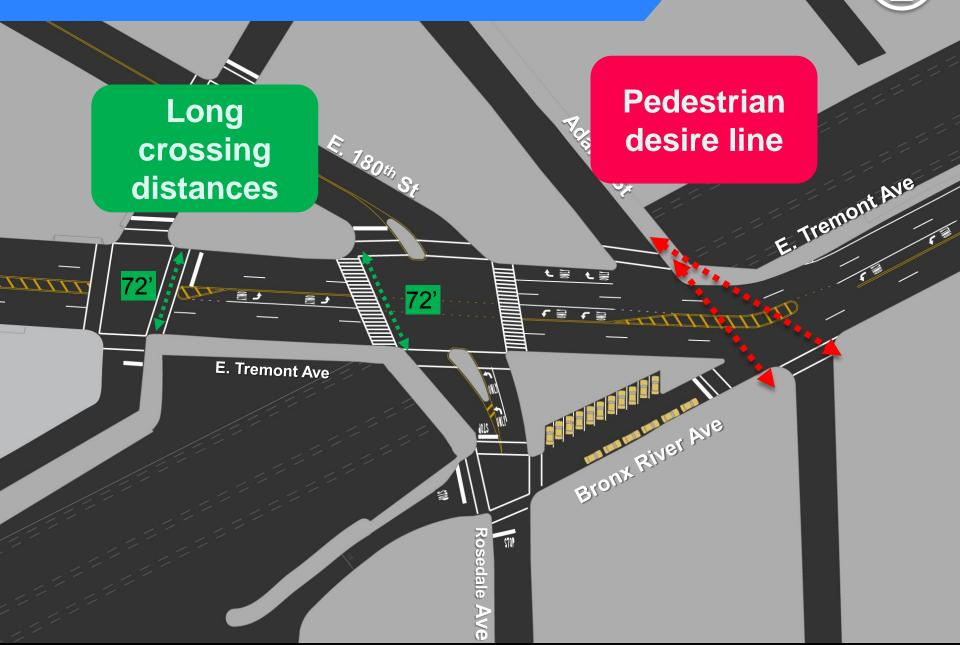
Ν

Existing:E180th/Bronx River Ave

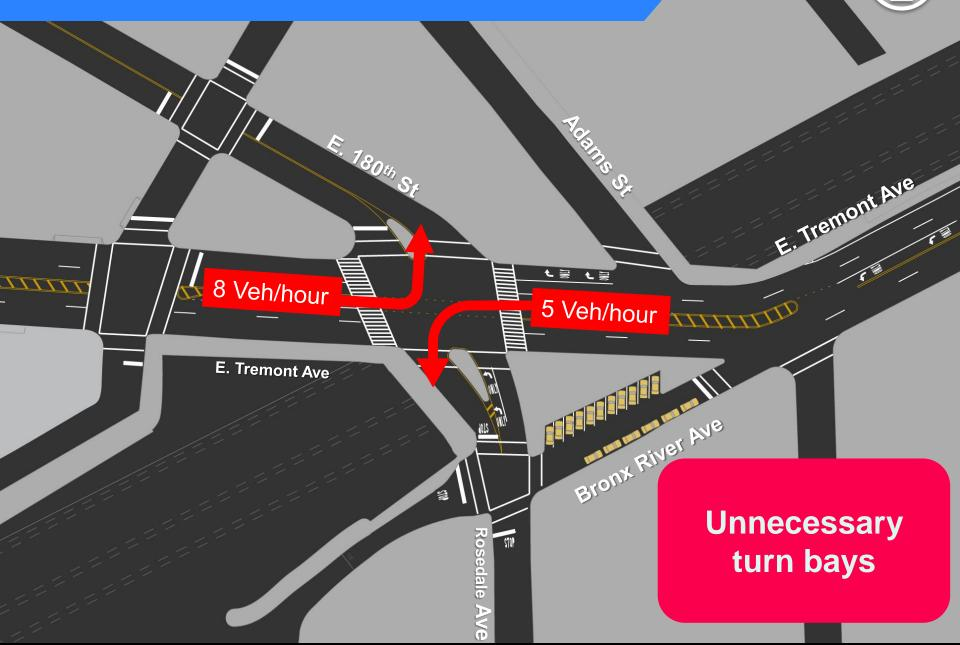
11111

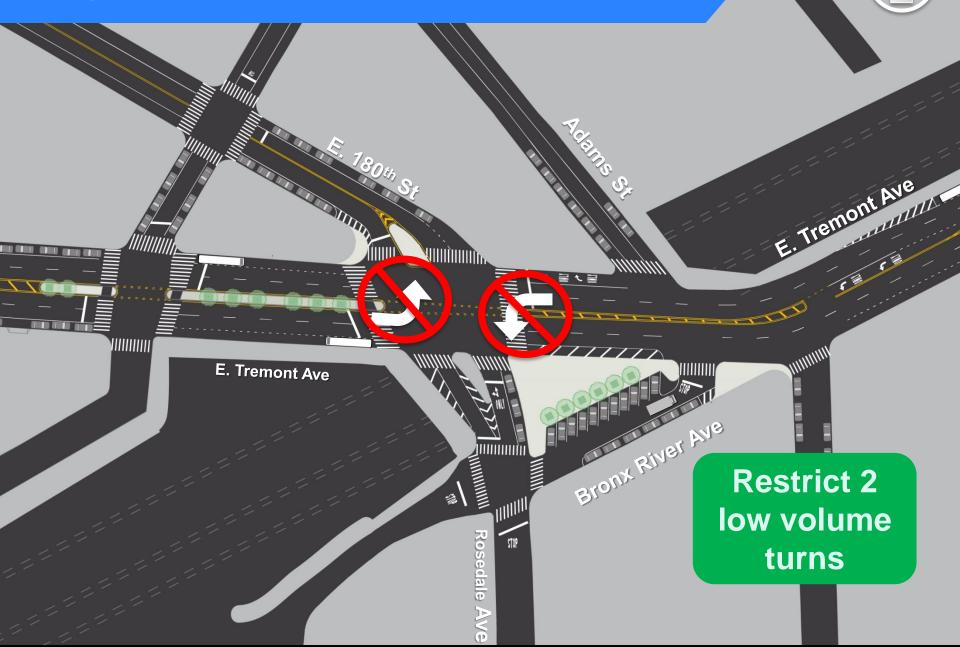
Faams St. E. 180th St E. Tremont **t** 🗟 €≣ € 🛢 1111 E. Tremont Ave Bronx River Ave 3 Limited visibility Rosedale STOP around road bend

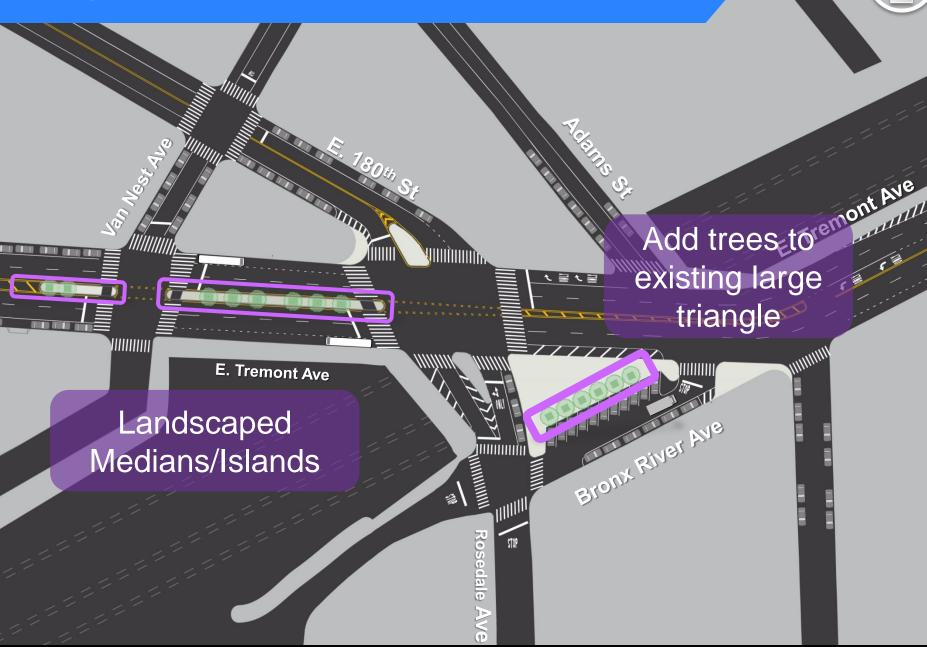
Existing:E180th/Bronx River Ave



Existing:E180th/Bronx River Ave







MITTIN.

Extend sidewalk & island to shorten crossing

1111111111

TIM

STOP

Rosedale

-

E. Tremoni

WIIIIII

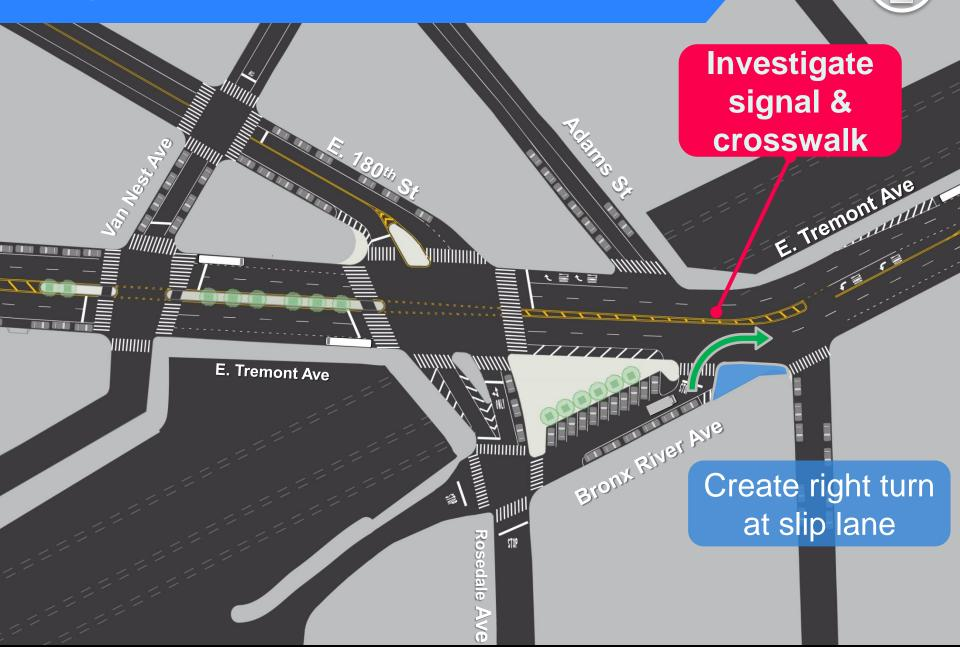
nn in the second se

Bronx River Ave

言く言

E. Tremont Ave

Ø



Project Benefits

- Reduce speeding / calms traffic
- Improve pedestrian access
- Reduce conflicts for motorists
- Safer, shorter pedestrian crossing
- Improve intersection processing
- Clarify vehicular movements

- No loss of parking
- No lane removals



- Widen two medians on E Tremont at Unionport Rd
- Build 9 pedestrian safety islands/medians along E Tremont between White Plains Rd and Van Nest Ave
- Install flush median on E Tremont, White Plains Rd to St Lawrence Ave
- Convert Taylor Ave, E Tremont Ave to Guerlain St from two-way to one-way northbound
- Build 3 neckdowns on E Tremont Ave at Bronx River Ave/Commonwealth Ave;
 E 180th St; and Unionport Rd
- Widen triangle island at E 180th St and E Tremont Ave
- Add crosswalk at signalized intersection of E Tremont Ave and Beach Ave
- Add parking lane stripes along E Tremont

www.nyc.gov/dot

Contact DOT Bronx Borough Commissioners office at 212 748-6680 with additional questions

Thank You