

FLATBUSH AVE/UTICA AVE/AVE S

Presentation to Community Board 18

March 21, 2018



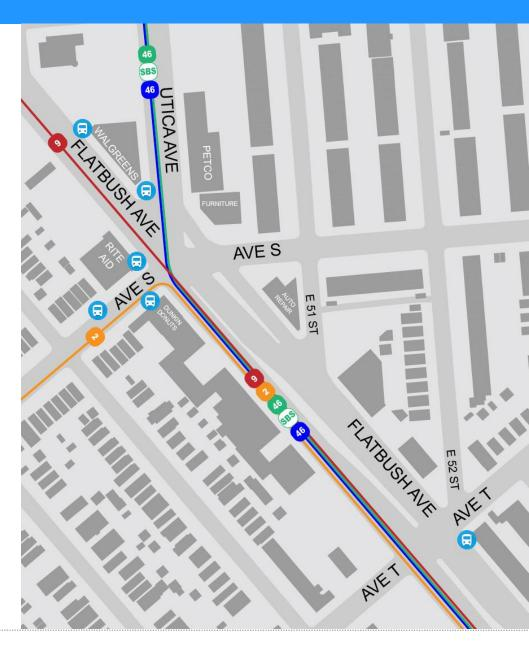


BACKGROUND



PROJECT AREA

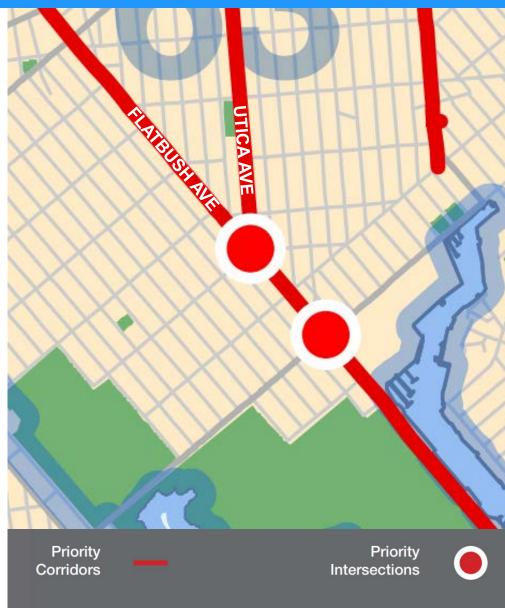
- Flatbush Ave is the main commercial corridor through a predominately residential area
- Dominated by autooriented retail
- Four bus routes run though the project area, including the B 46 SBS



VISION ZERO

Flatbush Ave/Utica Ave/Ave S is a Vision Zero Priority Intersection

 Utica Ave and Flatbush Ave are Vision Zero Priority Corridors



SAFETY DATA

Flatbush Ave: Ave S to Ave T

- Two Pedestrians Severely Injured (2012-2016)
- One Bicyclist Severely Injured (2012-2016)
- Two Motor Vehicle Occupants Severely Injured (2012-2016)

Flatbush Ave/Utica Ave/Ave S, BK

Injury Summary, 2012-2016 (5 years)

	Total Injuries	Severe Injuries	Fatalities	KSI*
Pedestrian	6	2	0	2
Bicyclists	3	1	0	1
Motor Vehicle Occupant	67	2	0	2
Total	76	5	0	5

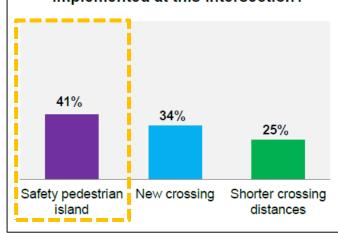
*People Killed or Severely Injured

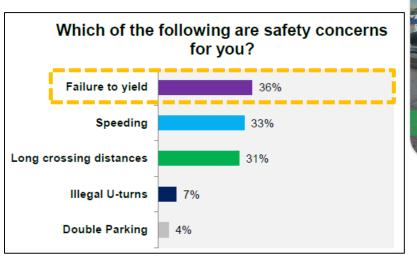




FALL 2016 STREET AMBASSADOR OUTREACH

Which of the following safety improvements would you like to see implemented at this intersection?





80% of pedestrians surveyed do not feel safe when crossing the Flatbush Ave, Utica Ave and Ave S intersection

Pedestrian Survey Locations

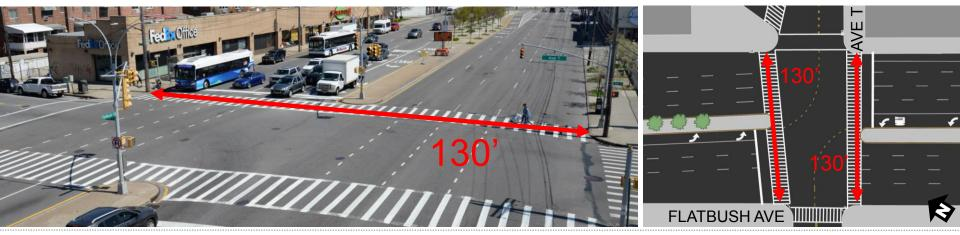


Long Crossing Distances

Flatbush Ave/Utica Ave/Ave S

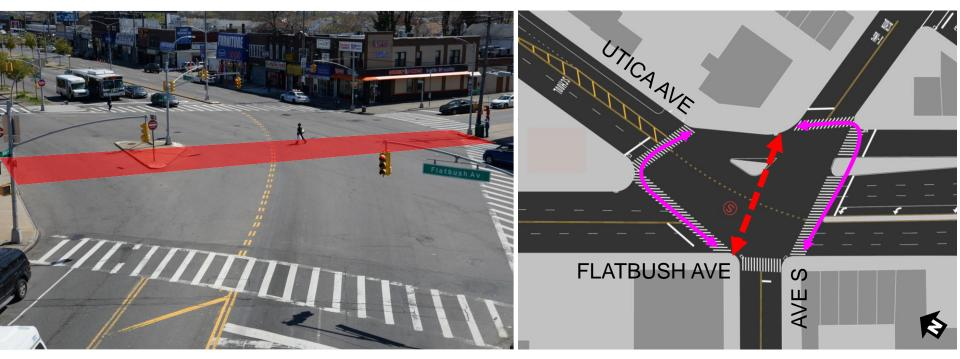


Flatbush Ave & Ave T



Indirect Crossings

Flatbush Ave/Utica Ave/Ave S



Missing Crossings

Flatbush Ave at E 51St St

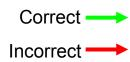


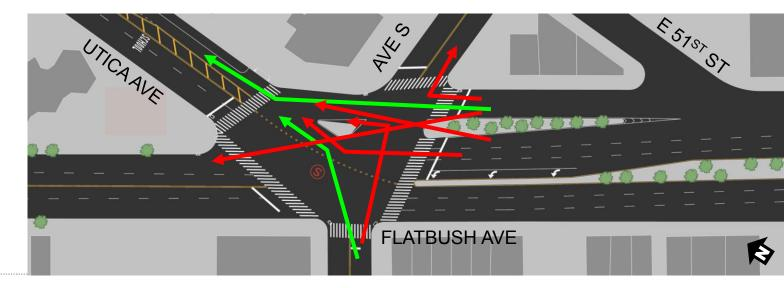
Confusing Vehicular Movements

Mismatched Travel Lanes




Movements are Unclear





Excess Roadbed Encourages Speeding and U-Turns

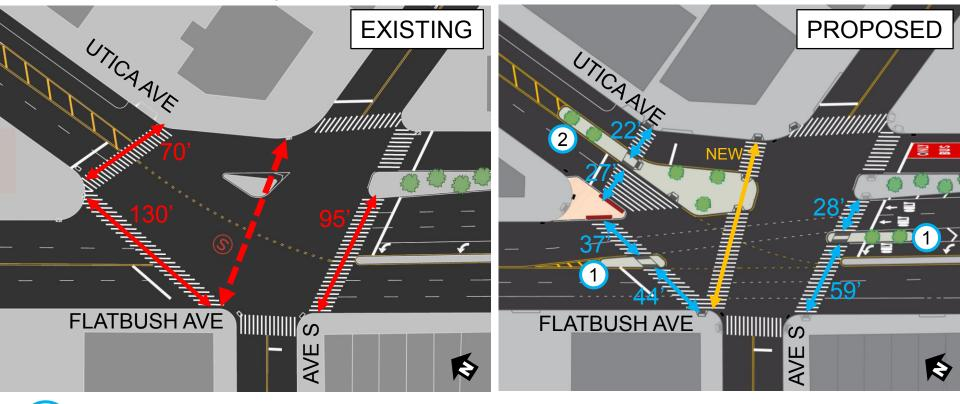
35% of vehicles on Flatbush Ave traveling above the speed limit*



*Speed limit of 25 mph; data collected March 31, 2016



New Concrete Calms Traffic and Creates Shorter, More Direct Pedestrian Crossings

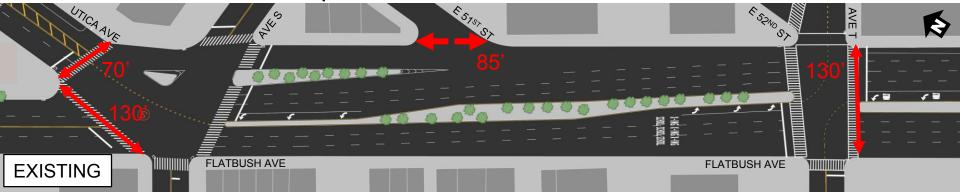


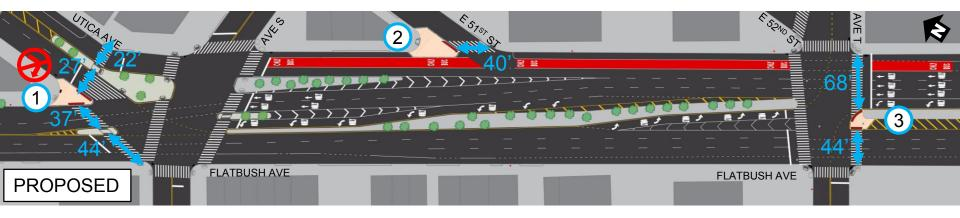
Add Concrete Pedestrian Refuge Islands

Expand Existing Concrete Triangle and Add New Crosswalk Through Intersection

nyc.gov/dot

New Painted Pedestrian Space





- Restrict Right-Turn From Southbound Utica Ave to Northbound Flatbush Ave, Allows for New Painted Pedestrian Space
- Add Missing Crosswalk on E 51st St and Install New Painted Pedestrian Space to Slow Turning Vehicles

Expand Median to Shorten Crossing

nyc.gov/dot

3

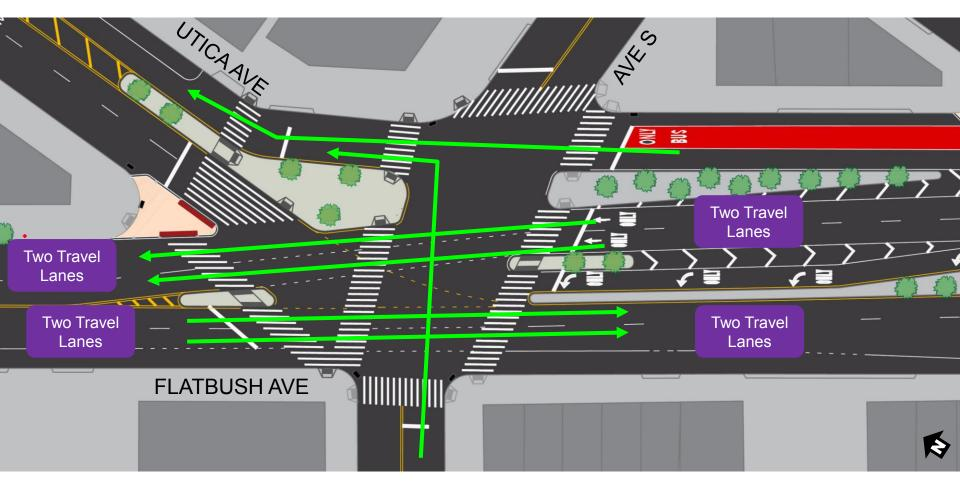
Traffic Calming and Bus Improvements



Dedicated Bus Lane on Flatbush Ave E 53rd St and Ave T Improves Bus Efficiency and Calms Traffic by Reducing the Width of the Roadway

Move Bus Stop on Southbound Flatbush Ave from Midblock to Signalized Crossing at Intersection of Ave T and Flatbush Ave

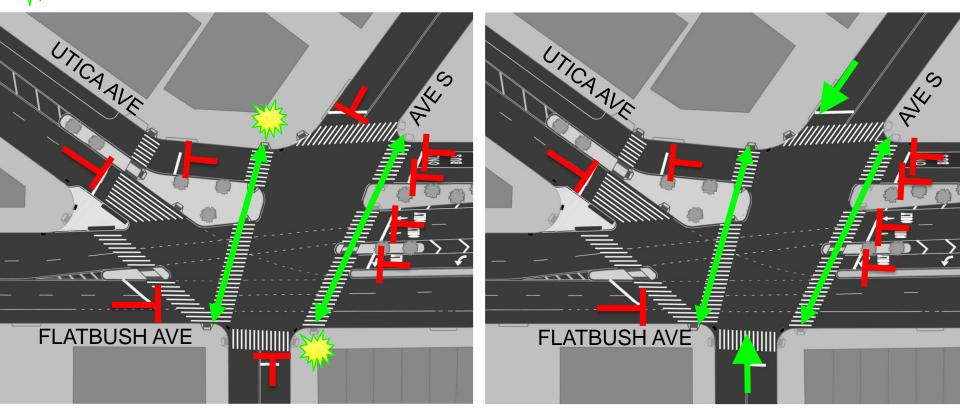
Simplified Vehicular Movements



New Concrete and Street Markings Clarify Correct Vehicular Movements

Traffic Signal Improvements

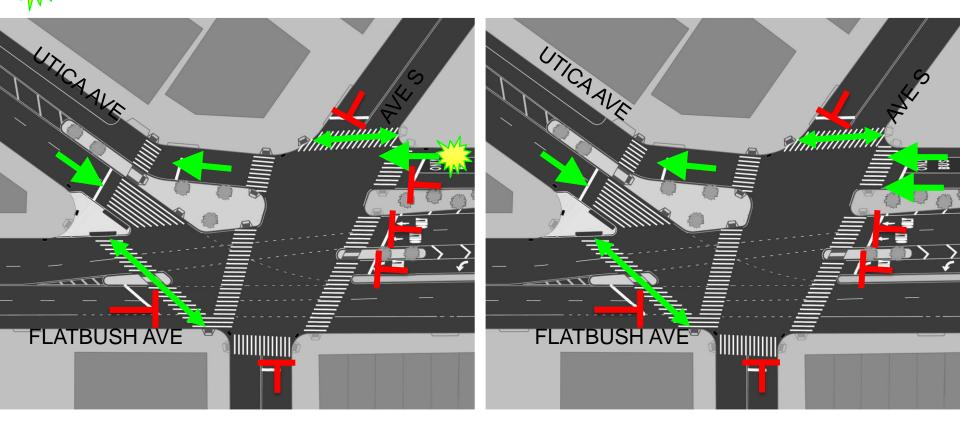
Pedestrian Priority Phase – 7 Seconds



New Leading Pedestrian Interval (LPI) Signal Phase Gives Pedestrians a 7 Second Head Start to Cross Flatbush Ave Before Vehicles on Ave S Get the Green Light

Traffic Signal Improvements

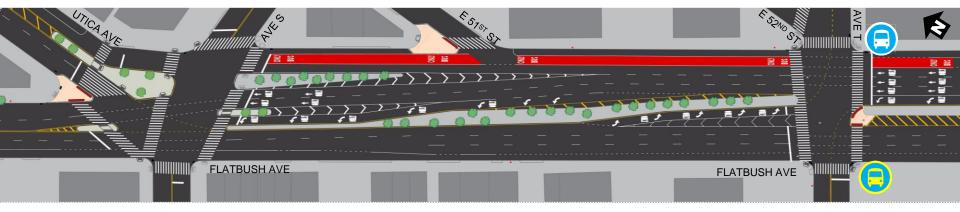
Bus Priority Phase – 7 Seconds



Dedicated Bus Lane Allows for Bus Queue Jump Signal, Giving Bus a 7 Second Head Start onto Single Lane Northbound Utica Ave Before General Vehicle Traffic


BENEFITS

- New pedestrian space creates safer, shorter pedestrian crossings
- New concrete slows traffic and prevents illegal turning movements
- Dedicated space for buses improves bus service and calms traffic by utilizing extra road space
- New signal phasing prioritizes pedestrians and buses



SUMMARY

- Add concrete refuge islands on Flatbush Ave north of Ave S and between through and left-turn lanes on northbound Flatbush Ave at Ave S
- Expand concrete triangle within intersection of Flatbush Ave/Utica Ave/Ave S
- Add new crosswalk through intersection
- Add painted curb extension on Flatbush Ave and Utica Ave
- Ban right turn from southbound Utica Ave to northbound Flatbush Ave
- Add painted curb extension at E 51st St and Flatbush Ave
- Add painted median extension at Flatbush Ave and Ave T
- Move southbound midblock bus stop between Ave T and Ave U to far side of intersection at Ave T
- Add dedicated bus lane on northbound Flatbush Ave Service Rd between E 53rd St and Ave S
- Add Leading Pedestrian Interval (LPI) on Flatbush Ave at Ave S
- Add Leading Bus Interval (LBI) on northbound Flatbush Ave Service Rd to Utica Ave
- Upgrade area crosswalks to high visibility and install missing minor crosswalks



nyc.gov/dot

THANK YOU!





nyc.gov/dot