





Background



BACKGROUND


- Community request for pedestrian improvements
- Community Engagement
 - Walkthrough with Riverside Oval Association 11/15/18
 - Walkthrough with representatives of elected officials and community members 5/31/19 and 1/17/20
 - DOT Street Ambassador Outreach 7/31/19 and 8/3/19
- Transit: Bx6 and Bx6 SBS bus stops, near 1 train





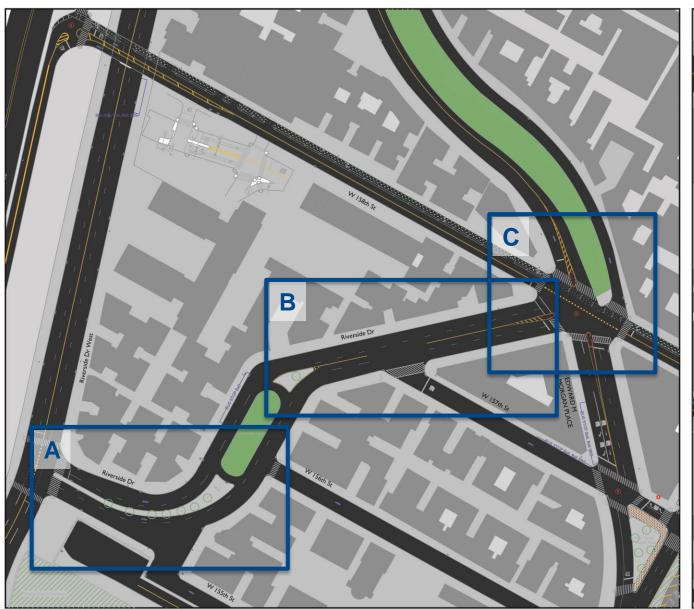
SAFETY DATA

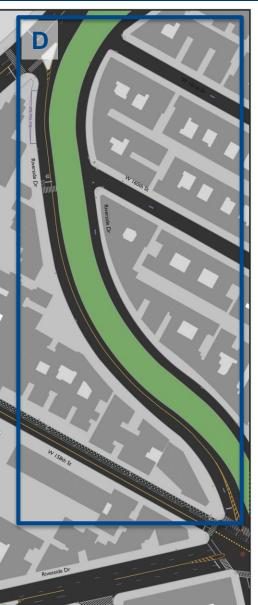
6 total pedestrian injuries on Riverside Drive

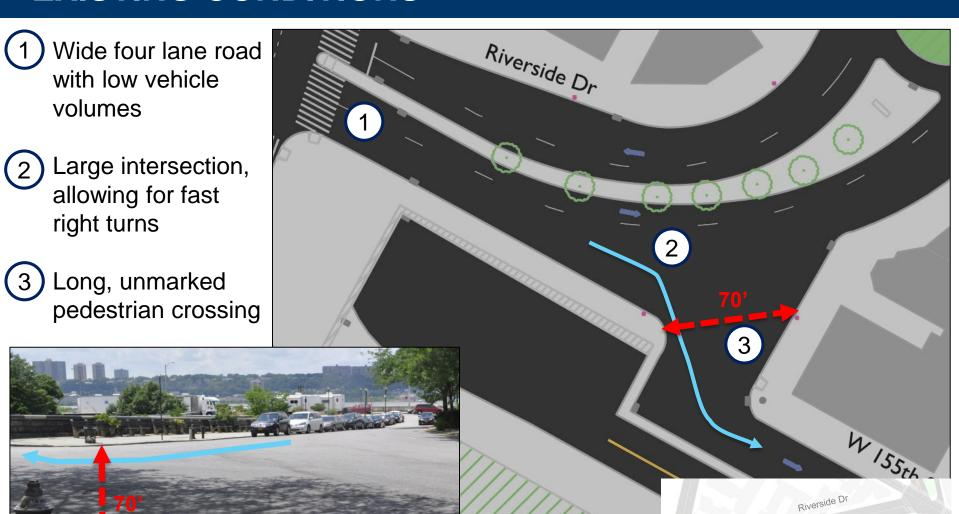


Existing Conditions



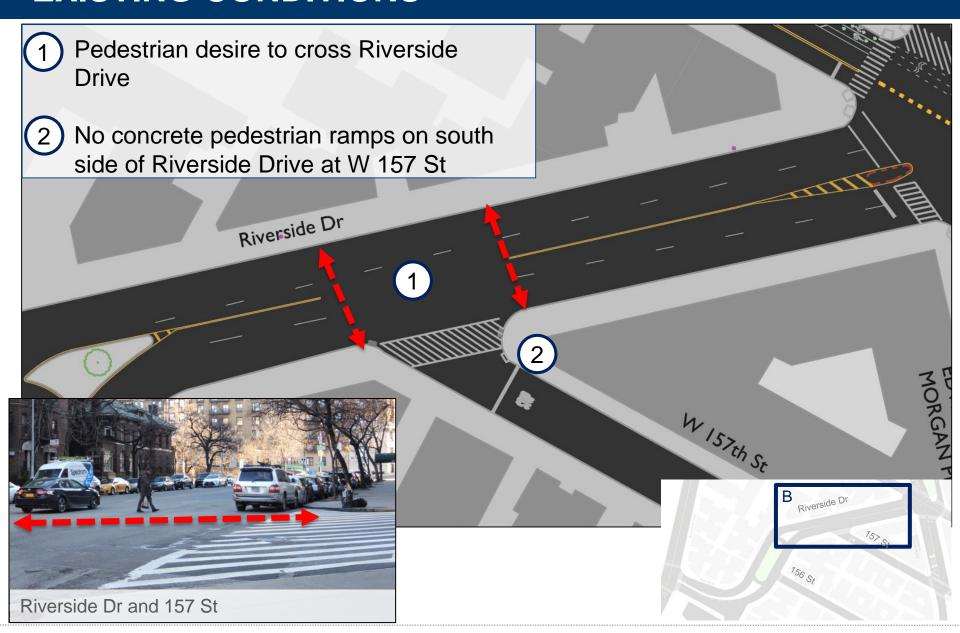






nyc.gov/dot

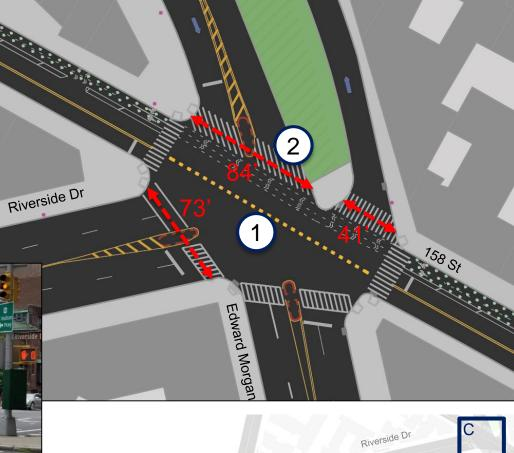
Riverside Dr and 155 St



1 Large, six-legged intersection with unclear traffic movements

2 Long pedestrian crossings

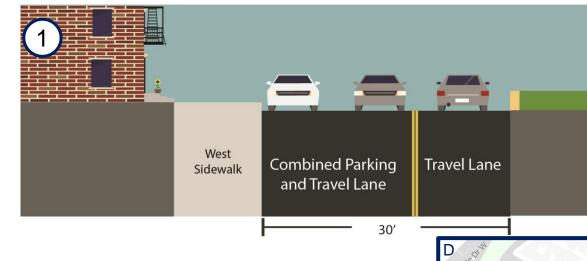
"This intersection is terrifying, the DOT needs to do something about this" – citizen, DOT Ambassador Outreach




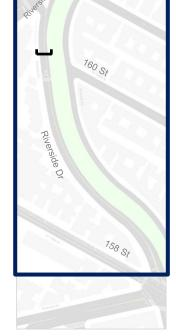


Riverside Dr and 158 St

- 1 Riverside Drive is a two way street with low vehicle volumes northbound and no parking on the east side
- 2 Riverside Drive W currently has parking along the retaining wall







TOOLKIT







Painted Pedestrian Space with Flexible Delineators



Parking Regulations



Concrete Curb Extension



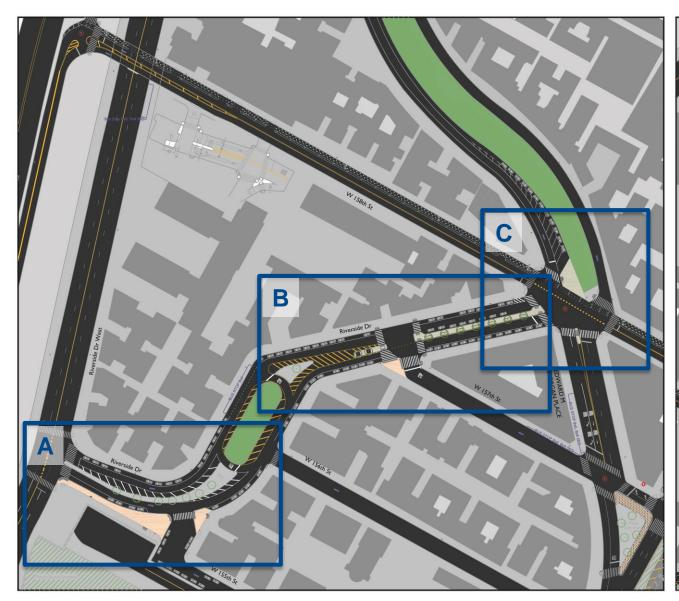
Enhanced Crossing and Signage




Concrete Pedestrian Island

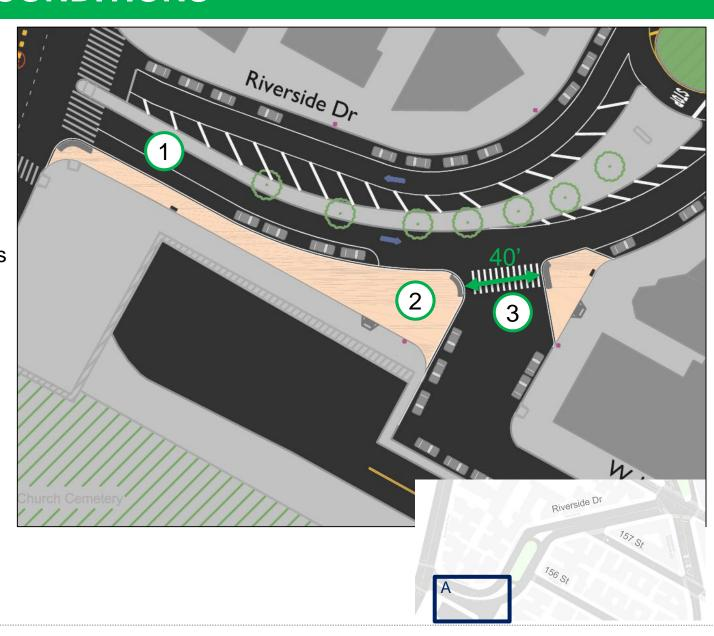
Proposed Conditions



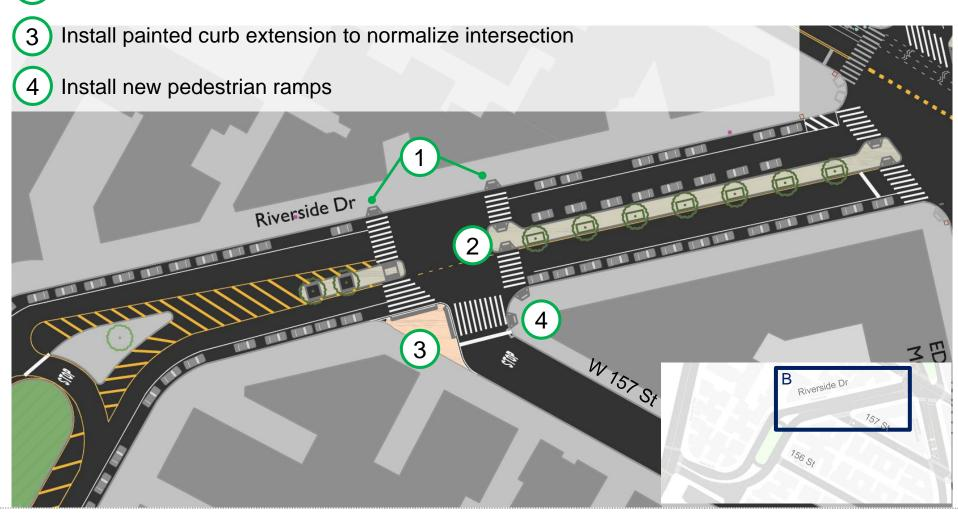




- 1 Convert to one travel lane in each direction
- 2 Add painted curb extensions to clarify traffic movements and shorten pedestrian crossings
- 3 Add crosswalk



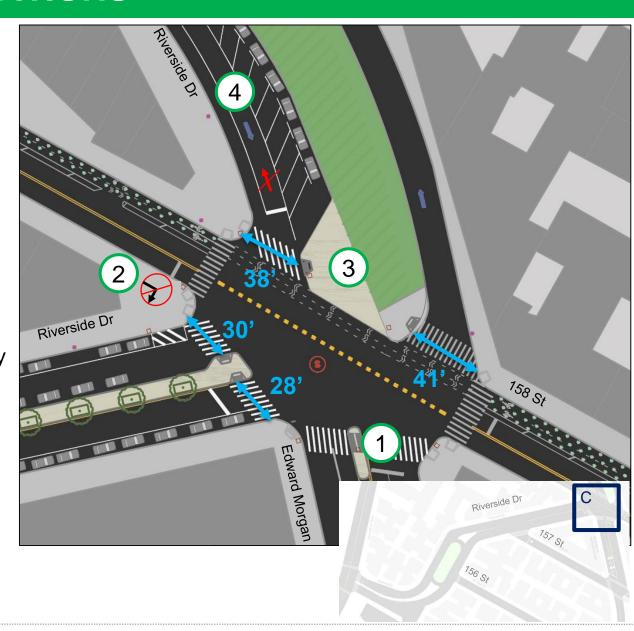
- 1 Install two enhanced crossings and signage
- (2) Build concrete medians to shorten pedestrian crossings and improve visibility



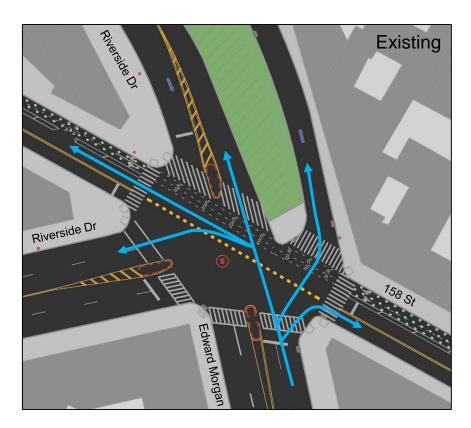
PARKING

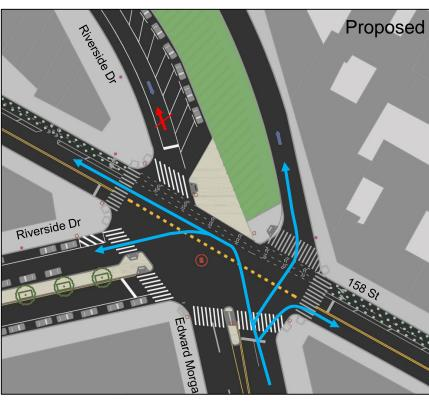


- 1 Upgrade concrete pedestrian island
- 2 Restrict right turn for vehicles over 30'
- Build concrete curb extension to shorten pedestrian crossing
- 4 Convert Riverside Drive (Riverside Drive W to 158 St) from two-way to one-way SB

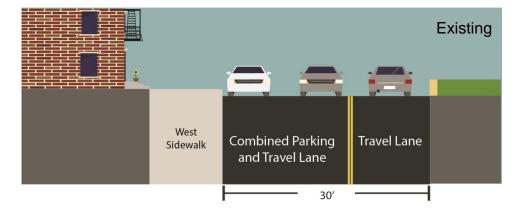


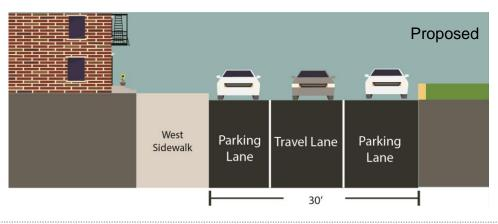
Clarify traffic movements





- 1 Convert Riverside Drive (Riverside Drive W to 158 St) from two-way to one-way SB
- 2 Install ~50 parking spaces along the retaining wall







SCHEDULE

Phase 1 might start in Summer 2020. Please note that the timeline for this project is subject to change due to the COVID-19 pandemic.

PHASE 1:

- Reduce Riverside Drive from 155 St to 158 St from two lanes to one lane in each direction
- Install painted curb extensions at 155 St and 157 St

PHASE 2:

 Convert Riverside Drive from 158 St to Riverside Drive West from a two-way to a oneway southbound, adding ~50 parking spaces

PHASE 3:

- Build concrete curb extensions and islands
- Install Enhanced Crossing at 157 St
- Build pedestrian ramps

SUMMARY

- Convert Riverside Drive (Riverside Drive W to 158 St) to a one-way southbound
- Build one concrete median on Riverside Drive from 157 to 158 St
- Build one concrete pedestrian refuge island at Riverside Drive and 157 St
- Upgrade concrete pedestrian refuge island at Riverside Drive, 158 St and Edward Morgan Pl
- Build one concrete curb extension on Riverside Drive at 158 St and Edward Morgan Pl
- Install two painted curb extensions at Riverside Drive and 155 St
- Install one painted curb extension at Riverside Drive and 157 St
- Install two enhanced crossings at Riverside Drive and 157 St
- Install one new crosswalk at Riverside Drive and 155 St
- Restrict right turn from EB 158 St onto SB Riverside Dr for vehicles over 30'

Add a net of ~51 parking spaces to the area

BENEFITS



- Clarifies traffic movements
- Expands pedestrian network
- Provides safer, shorter pedestrian crossings
- Simplifies street network
- Adds parking

THANK YOU!

Questions?













nyc_dot

NYC DOT